Council Meeting Agenda - 27 October 2021



Meeting will be held in the Council Chamber at Level 2, Philip Laing House 144 Rattray Street, Dunedin - Councillors ORC YouTube Livestream - Members of the Public

Members:

Cr Andrew Noone, Chairperson Cr Carmen Hope
Cr Michael Laws, Deputy Chairperson Cr Gary Kelliher
Cr Hilary Calvert Cr Kevin Malcolm
Cr Michael Deaker Cr Gretchen Robertson
Cr Alexa Forbes Cr Bryan Scott
Hon Cr Marian Hobbs Cr Kate Wilson

Senior Officer: Sarah Gardner, Chief Executive

Meeting Support: Dianne Railton, Governance Support Officer

27 October 2021 01:00 PM

Agenda Topic Page

APOLOGIES

An apology was received from Cr Forbes.

PUBLIC FORUM

Requests to speak should be made to the Governance Support team on 0800 474 082 or to governance@orc.govt.nz at least 24 hours prior to the meeting; however, this requirement may be waived by the Chairperson at the time of the meeting.

No requests were received prior to publication of the agenda.

CONFIRMATION OF AGENDA

Note: Any additions must be approved by resolution with an explanation as to why they cannot be delayed until a future meeting.

CONFLICT OF INTEREST

Members are reminded of the need to stand aside from decision-making when a conflict arises between their role as an elected representative and any private or other external interest they might have.

CONFIRMATION OF MINUTES

4

The Council will consider minutes of previous Council Meetings as a true and accurate record, with or without changes.

5.1 Minutes of the 29 September 2021 Council Meeting

4

6. ACTIONS (Status of Council Resolutions)

11

The Council will review outstanding resolutions.

MATTERS FOR COUNCIL CONSIDERATION

7.1		AL REPORT 2020/21 - ADOPTION	13
Ine An	nuai Rep	ort for the period 1 July 2020 to 30 June 2021 has been completed and is presented to Council for adop	
	7.1.1	Attachment 1: Annual Report 30 June 2021	16
	7.1.2	Attachment 2: Draft Representation Letter - October 2021	151
7.2	MANA	TO MANA UPDATE	156
of Waita	angi, to sl	des an opportunity for Council to reaffirm its shared commitment to its partnership with local iwi and the nare the updated Mana to Mana Terms of Reference with Council, and seek agreement to ask Mana to nding the membership to all Councillors.	
	7.2.1	Attachment 1: Mana to Mana Terms of Reference Updated 24 March 2021	160
7.3		AHI RAU RIKA - SIGNIFICANT, ENGAGEMENT AND MĀORI ICIPATION POLICY - ADOPTION	165
		nts Otago Regional Council's (ORC) draft He Mahi Rau Rika – Significance, Engagement and Māori icy for adoption.	
	7.3.1	Attachment 1: Hearing Panel Report He Mahi Rau Rika	169
	7.3.2	Attachment 2: He Mahi Rau Rika – ORC Significance, Engagement and Māori Participation Policy	172
	ort is to p	O SOUTH RIVER CARE GROUP - COUNCILLOR APPOINTMENT provide further information on the request to appoint a councillor representative on the Otago South Riverice group.	189 er Care
7.5	ORC	WHARE RŪNANGA / ORC DUNEDIN HEAD OFFICE UPDATE	191
The rep	ort provid	des an update on the ORC Whare Rūnanga / Dunedin Head Office Accommodation process.	
7.6	QUEE	NSTOWN PUBLIC TRANSPORT BUSINESS CASE	195
	7.6.1	Attachment 1: Public Transport Business Case Scoping Plan - October 2021	201
7.7		TE ON SOUTH DUNEDIN/HARBOURSIDE CLIMATE CHANGE TATION	216
for deliv	ery of the	update Council on the arrangements between Otago Regional Council (ORC) and Dunedin City Council e South Dunedin/Harbourside natural hazards adaptation programme of work. This complements the up Chairperson's report to the 29 September 2021 meeting of Council.	
RECC	MMEN	DATIONS ADOPTED AT COMMITTEE MEETINGS	222
8.1	Strate	gy and Planning Committee Recommendations	222
8.2	Otago	Southland Regional Transport Committee Recommendations	223
CHAIF	RPERS	ON'S AND CHIEF EXECUTIVE'S REPORTS	224
9.1	CHAIF	RPERSON'S REPORT	224
92	CHIEF	EXECUTIVE'S REPORT	231

8.

9.

10. RESOLUTION TO EXCLUDE THE PUBLIC

233

That the Council excludes the public from the following part of the proceedings of this meeting (pursuant to the provisions of the Local Government Official Information and Meetings Act 1987), namely:

- Minutes of the 29 September 2021 public-excluded Council Meeting

- Chief Executive Performance Review Committee Report Back

10.1 **Public Exclusion Grounds**

233

11. **CLOSURE**



Minutes of an ordinary meeting of Council held in the Council Chamber on Wednesday 29 September 2021 at 1:00 PM and via livestream for members of the public

Membership

Cr Andrew Noone

Cr Michael Laws

Cr Hilary Calvert

Cr Alexa Forbes

Cr Michael Deaker

Hon Cr Marian Hobbs

Cr Carmen Hope

Cr Gary Kelliher

Cr Kevin Malcolm

Cr Gretchen Robertson

Cr Bryan Scott

Cr Kate Wilson

(Chairperson)
(Deputy Chairperson)

Welcome

Chairperson Noone welcomed Councillors, members of the public via livestream, and staff to the meeting at 1:01 pm. Staff present included Sarah Gardner (Chief Executive), Nick Donnelly (GM Corporate Services), Gwyneth Elsum (GM Strategy, Policy and Science), Gavin Palmer (GM Operations), Richard Saunders (GM Regulatory and Communications), Amanda Vercoe (GM Governance, Culture and Customer), Dianne Railton (Governance Support), Anita Dawe (Manager Policy and Planning), Warren Hanley (Senior Resource Planner Liaison) and Peter Kelliher (Legal Counsel).

1. APOLOGIES

There were no apologies. Cr Kelliher and Cr Laws attended the meeting electronically.

2. PUBLIC FORUM

No public forum was held.

3. CONFIRMATION OF AGENDA

The agenda was confirmed as published.

4. CONFLICT OF INTEREST

No conflicts of interest were advised.

5. CONFIRMATION OF MINUTES

Resolution: Cr Noone Moved, Cr Wilson Seconded

That the minutes of the (public portion of the) Council meeting held on 25 August 2021 be received and confirmed as a true and accurate record, with the correction to the wording in item 7.2 Manuherekia FMU - Non-regulatory Support Initiatives.

MOTION CARRIED

6. ACTIONS (STATUS OF COUNCIL RESOLUTIONS)

The status report on the resolutions of the Council Meeting was reviewed.

7. MATTERS FOR CONSIDERATION

7.1. Update #4 to the Minister

The report presented the fourth progress report to the Minister for the Environment for adoption by Council, in accordance with section 27 of the Resource Management Act 1991 in relation to the recommendations made under section 24A of the Resource Management Act 1991. Gwyneth Elsum (GM Strategy, Policy & Science) and Anita Dawe (Manager Policy & Planning) were present to respond to speak to the report and respond to questions. Following discussion, it was noted that further information will be included in the letter to the Minister, including a fuller description around the Technical Advisory Group (TAG), the resolution from Arrow and Cardrona, and an update on Plan Change 8 discussions.

Resolution CM21-157: Cr Hope Moved, Cr Wilson Seconded

That the Council:

- 1) Receives this report.
- 2) **Approves** the fourth report to the Minister for the Environment, that reports on progress against the recommendations contained in his letter of 18 November 2019.
- 3) **Notes** that the next report will be required to be provided by 31 March 2022. **MOTION CARRIED**

Cr Malcolm voted against the motion and asked that his vote be recorded.

7.2. Freshwater Farm Plan AND Intensive Winter Grazing Regulations Submissions

The report provided Council with submissions on the Ministry for the Environment's (MfE) 'Freshwater Farm Plan regulations' and 'Managing Intensive Winter Grazing' discussion documents (the discussion documents). Gwyneth Elsum (GM Strategy, Policy & Science) was present to speak to the paper and respond to questions.

Minutes Council Meeting 2021.09.29

Resolution CM21-158: Cr Wilson Moved, Cr Hope Seconded

That the Council:

- 1) Notes this report.
- 2) Approves the submission on Managing Intensive Winter Grazing.
- 3) Notes the submission lodged on Freshwater Farm Plan regulations.

MOTION CARRIED

7.3. Port Otago Statement of Corporate Intent

The report was provided for Council to receive Port Otago's Statement of Corporate Intent (SCI) and provide comment to the Port Board of Directors for their consideration regarding the document. Nick Donnelly (GM Corporate Services) was present to speak to the report and respond to questions.

Cr Malcolm acknowledged the efforts of the Port Board, Management and entire staff, and moved:

Resolution CM21-159: Cr Malcolm Moved, Cr Calvert Seconded

That the Council:

- 1) **Receives** this report and the attached Statement of Corporate Intent for Port Otago Limited to 30 June 2024.
- 2) **Endorses** the Statement of Corporate Intent for Port Otago to 30 June 2024.
- 3) **Notes** any further feedback the Council wishes the Port Otago Board to consider regarding the Statement of Corporate Intent.
- 4) **Request**s that the Chair write to the Port acknowledging the efforts of the Board, Management and the entire staff, particularly during the pressures of COVID lockdowns.

MOTION CARRIED

7.4. Kuriwao Sale

Chair Noone advised that the Kuriwao sale is going into a commercial process and if there was discussion on covenants and matters of commercial sensitivity, the paper would need to be discussed in non-public.

Cr Robertson Moved and Cr Hope Seconded, that the Council Meeting move into a public excluded session under Sections 7(2)(h) and 7(2)(i). The motion was carried, and Council went into a public excluded session at 1:34pm, but due to technical issues for the public excluded session, the Council Meeting reconvened at 1:35pm.

Cr Roberson Moved and Cr Hope Seconded that the previous motion be withdrawn, and that item 7.4 Kuriwao Sale would be discussed in the Public Excluded Council Meeting.

MOTION CARRIED

7.5. 2021/22 Rates Resolution Correction

The report provided options for correcting a rating error relating to the calculation of East Taieri Drainage targeted rates for the 2021/22 year. Nick Donnelly (GM Corporate Services) was present to speak to the report and respond to questions. Mr Donnelly provided an explanation as to how the error occurred and following discussion, Cr Wilson moved:

Resolution CM21-160: Cr Wilson Moved, Cr Calvert Seconded

That the Council:

- 1) **Notes** this report and the error in the calculation of rates for the East Taieri Drainage targeted rates for the 2021/22 rates resolution.
- 2) **Approves** the rates remaining as assessed in the 2021/22 year and adjusting the 2022/23 rates assessments to correct this error.
- 3) **Adopts** Option 1 as outlined by the GM Corporate Services that the 60 highest rate impacted owners be contacted to discuss alternative payment options and that no penalty will apply to those properties.

MOTION CARRIED

7.6. Governance appointment to Otago South River Care Governance Group

The report was provided to appoint a governance representative to the Otago South River Care governance group. The Otago South River Care Group has been successful in receiving \$1.8 million funding from the Ministry of Primary Industries to help achieve their vision "To engage our communities to protect and enhance water quality now and for future generations". The group has asked for an ORC governor to join the governance group overseeing the project.

Chair Noone moved and Cr Deaker seconded that Cr Hope would be nominated to join the Otago South River Care governance group. Cr Robertson said that it is important to understand the context for this paper and asked what the existing commitment is in general for catchment groups. She said that how Councillors interact with these groups is really important and choosing whether to be a governor for them is an important decision for the Council. Cr Robertson also said she felt that ORC being a project partner is good, but ORC as a governor of these groups is not.

Chair Noone advised that the Otago South River Care Chair had asked for one ORC Councillor to be part of their governance group, which would give their governance group experience as well as a connection to ORC. There was discussion about conflict of interest for any Councillor appointed as a governance representative, and Mrs Gardner advised any conflict would need to be included on the interest register. Cr Deaker questioned government departments requesting that ORC governance representatives be appointed to any groups receiving government funding. Following further discussion, Cr Malcolm moved:

Resolution CM21-161: Cr Malcolm Moved, Cr Hobbs Seconded

That the Council:

1) **Agrees** that the paper be laid on the table to enable staff to provide further information for the appointment of a governance representative, and to ascertain if a substitute Councillor can be appointed.

MOTION CARRIED

8. RECOMMENDATIONS ADOPTED AT COMMITTEE MEETINGS

8.1. Recommendations of the Implementation Committee Resolution CM21-162: Cr Hope Moved, Cr Scott Seconded

That the Council adopts the resolutions of the 8 September 2021 Implementation Committee. **Motion Carried**

8.2. Recommendations of the Governance, Communications and Engagement Committee Resolution CM21-163: Cr Deaker Moved, Cr Noone Seconded

That the Council adopt the resolutions of the 8 September 2021 Governance, Communications, and Engagement Committee.

Motion Carried

8.3. Recommendations of the Data and Information Committee Resolution CM21-164: Cr Hobbs Moved, Cr Forbes Seconded

That the Council adopts the resolutions of the 8 September 2021 Data and Information Committee.

Motion Carried

8.4. Recommendations of the Regulatory Committee Resolution CM21-165: Cr Kelliher Moved, Cr Noone Seconded

That the Council adopts the resolutions of the 9 September 2021 Regulatory Committee.

Motion Carried

9. CHAIRPERSON'S AND CHIEF EXECUTIVE'S REPORTS

9.1. Chairperson's Report

Chair Noone spoke to the Chairperson's Report. There was lengthy discussion relating to the governance structure being updated so that all Councillors are invited to the Mana to Mana meetings. It was agreed that there will be a Bicultural Competency Workshop arranged for Councillors. There will be a review of the Manuherekia Governance decision-making process. There was discussion on the letter received from Minister Parker. ORC's current arrangements for South Dunedin and consideration of future relationships was also discussed.

Resolution: Cr Deaker Moved, Cr Noone Seconded

That the Council:

1) Receive the Chairperson's report.

MOTION CARRIED

Resolution CM21-166: Cr Malcolm Moved, Cr Hope Seconded

That the Council:

1) **Requests** staff arrange that all Councillors will become members of Mana to Mana, subject to the Chair's consultation with Mr Ellison.

MOTION CARRIED

Resolution CM21-167: Cr Hope Moved, Cr Malcolm Seconded

That the Council:

1) Requests staff organise a Bicultural Competency workshop.

MOTION CARRIED

Resolution CM21-168: Cr Hope Moved, Cr Malcolm Seconded

That the Council:

1) **Review** the Manuherekia Governance decision making process.

MOTION CARRIED

Cr Robertson voted against the motion and asked that her vote be recorded.

Resolution CM21-169: Cr Scott Moved, Cr Malcolm Seconded

That the Council:

1) **Requests** that staff bring back a paper back to Council on ORC's current arrangements for South Dunedin, and a potential MoU with DCC.

MOTION CARRIED

9.2. Chief Executive's Report

Resolution: Cr Hope Moved, Cr Calvert Seconded

That the Chairperson's and Chief Executive's reports be received.

Motion Carried

10. RESOLUTION TO EXCLUDE THE PUBLIC

Resolution: Cr Noone Moved, Cr Malcolm Seconded:

That the public be excluded from the following parts of the proceedings of this meeting, namely:

- Minutes of the 25 August 2021 public-excluded Council Meeting
- Kuriwao Sale Sections 7(2)(h); 7(2)(i)
- RPS Hearing Panels Paper #3 Section 7(2)(a)

MOTION CARRIED

The general subject of each matter to be considered while the public is excluded, the reason for passing this resolution in relation to each matter, and the specific grounds under section 48(1) of the Local Government Official Information and Meetings Act 1987 for the passing of this resolution are as follows:

General subject	Reason for passing this resolution in	Ground(s) under section
of each matter to	relation to each matter	48(1) for the passing of this
be considered		resolution
1.1 Minutes of 25 August 2021 public excluded Council Meeting	To protect the privacy of natural persons, including that of deceased natural persons – Section 7(2)(a) To protect information where the making available of the information— would be likely unreasonably to prejudice the commercial position of the person who supplied or who is the subject of the information – Section 7(2)(b)(ii) To protect information which is subject to an obligation of confidence or which any person has been or could be compelled to provide under the authority of any enactment, where the making available of the information—	

Minutes Council Meeting 2021.09.29

	would be likely to prejudice the supply of similar information, or information from the same source, and it is in the public interest that such information should continue to be supplied – Section 7(2)(c)(i) To enable any local authority holding the information to carry out, without prejudice or disadvantage, commercial activities – Section 7(2)(h) To enable any local authority holding the information to carry on, without prejudice or disadvantage, negotiations (including commercial and industrial negotiations) – Section 7(2)(i) To maintain legal professional privilege –	
3.1 RPS Hearing Panels Paper #3	Section 7(2)(g) To protect the privacy of natural persons, including that of deceased natural persons – Section 7(2)(a)	Section 48(1)(a) -Subject to subsection (3), a local authority may by resolution exclude the public from the whole or any part of the proceedings of any meeting only on 1 or more of the following grounds: (a) that the public conduct of the whole or the relevant part of the proceedings of the meeting would be likely to result in the disclosure of information for which good reason for withholding would exist.

This resolution is made in reliance on section 48(1)(a) of the Local Government Official Information and Meetings Act 1987 and the particular interest or interests protected by section 6 or section 7 of that Act or section 6 or section 9 of the Official Information Act 1982, as the case may require, which would be prejudiced by the holding of the whole or the relevant part of the proceedings of the meeting in public are shown above after each item.

11. CLOSURE

There	was	no	further	business	and	Chairperson	Noone	declared	the	meeting	closed	at	3:39
pm.													

Chairperson	Date	

Minutes Council Meeting 2021.09.29

Action Register – Status of Council Resolutions as at 27 October 2021

Meeting Date	ltem	Status	Action Required	Assignee/s	Action Taken	Due Date
26/08/2020	GOV1937 Electoral System for 2022 and 2025 Local Body Elections	In Progress	Work with Electoral Officer to include a poll asking for voter preference for STV/FPP alongside voting papers for the 2022 local elections.	General Manager Governance, Culture and Customer, Governance Support Officer	1/09/2020 Contacted Electoral Officer Anthony Morton of Electionz for information. He will update our file, noting the request to conduct the poll with the 2022 election. He indicated additional cost of approx \$75,000, not including additional comms that will be necessary. 14/09/2020 Public Notice in ODT on 12/9/20 to meet legislative requirements and to advise ORC intends to conduct a poll on voting systems alongside the 2022 local body elections.	01/01/2022
23/06/2021	GOV2125 Adoption of Long Term Plan 2021/31	Assigned	That the Chair is to confirm Council's position regarding public transport in a letter to the Mayor of Dunedin City Council. Res CM21-121	Chairperson		25/08/2021
23/06/2021	REG2108 Consent Fees Policy	Assigned	Staff review the Financial Support for Resource Consent Processing Fees policy at the end of the 2021/2022 year, and report back to Council on any recommended changes. Res CM21-126	General Manager Regulatory and Communications		09/12/2021
23/06/2021	GOV2116 Zero Carbon 2030 Alliance Memorandum of Understanding	Assigned	Staff will update Council on discussions and activities related to the Zero Carbon 2030 Alliance. Res CM21-127	General Manager Governance, Culture and Customer, Senior Advisor - Mayoral Forum		09/12/2021
25/08/2021	SPS2146 Manuherekia FMU Plan Provisions	Assigned	That the Technical Advisory Group (TAG) be requested to provide regular reports to the Strategy and Planning Committee on progress towards finalising the required science for the Manuherekia catchment. Res CM21-141	General Manager Strategy, Policy and Science		17/12/2021
29/09/2021	CS2135 Port Otago Statement of Corporate Intent	Assigned	The Chair will write to the Port acknowledging the efforts of the Board, Management and the entire staff, particularly during the pressures of COVID lockdowns.	Chairperson		27/10/2021
29/09/2021	GOV2140 Governance appointment to Otago South River Care Governance Group	Assigned	Staff to provide further information for the appointment of a governance representative to the Otago South River Care Governance Group, and to ascertain if a substitute Councillor can be appointed.	General Manager Governance, Culture and Customer	20/10/2021 General Manager Governance, Culture and Customer Discussed with Lloyd McCall, and further information is provided in a revised paper to Council on 27/10.	27/10/2021
29/09/2021	Chairperson's Report	Assigned	Staff will arrange that all Councillors will become members of Mana to Mana, subject to the Chair's consultation with Mr Ellison.	General Manager Governance, Culture and Customer	20/10/2021 General Manager Governance, Culture and Customer Paper to Council 27/10 seeking council approval to request Mana to Mana to consider changing the terms of reference to enable all ORC councillors to become members of Mana to Mana. Next Mana to Mana meeting is on 9 November where this would be considered.	27/10/2021
29/09/2021	Chairperson's Report	Assigned	Staff org anise a Bicultural Competency workshop.	General Manager Governance, Culture and Customer	20/10/2021 General Manager Governance, Culture and Customer Staff are working with Aukaha to set up a learning opportunity for early 2022. Further	30/04/2022

Council Meeting Agenda - 27 October 2021 - ACTIONS (Status of Council Resolutions)

Meeting Date	Item	Status	Action Required	Assignee/s	Action Taken	Due Date
					information will be provided as the detail is developed.	
29/09/2021	Chairperson's Report	Assigned	Undertake a review of the Manuherekia Governance decision making process.	Chairperson		09/12/2021
29/09/2021	Chairperson's Report	Assigned	Staff to bring back a paper back to Council on ORC's current arrangements for South Dunedin, and a potential MoU with DCC.	General Manager Operations		27/10/2021

7.1. Annual Report 2020/21 - Adoption

Prepared for: Council

Report No. GOV2126

Activity: Governance Report

Author: Sarah Munro, Finance Manager Expenditure and Reporting

Endorsed by: Nick Donnelly, General Manager Corporate Services

Date: 27 October 2021

PURPOSE

[1] The Annual Report for the period 1 July 2020 to 30 June 2021 has been completed and is presented to Council for adoption.

RECOMMENDATION

That the Council:

- 1) **Receives** this report.
- 2) Approves and adopts the Annual Report for the year ended 30 June 2021.
- 3) **Authorises** the chairperson and Chief Executive to sign the Annual report and Representation Letter on behalf of Council.

BACKGROUND

- [2] The draft Annual report was presented to the Audit and Risk Committee on 14 October 2021 for their review.
- [3] Council's Auditor, Mrs Heidi Rautjoki from Deloitte, is currently the appointed Auditor of the Council. Mrs Rautjoki and Mr Aveshin Govender, an Associate Director for Deloitte, attended the Audit and Risk Subcommittee meeting and discussed the audit process and their findings with the Audit and Risk Subcommittee.
- [4] Deloitte's audit opinion will be issued after Council approves the Annual Report and Financial Statements. Deloitte have indicated there are no matters that have arisen through the audit that warrant them issuing a modified audit opinion.
- [5] The Audit and Risk Subcommittee endorsed the draft Annual Report and Financial Statements for the year ended 30 June 2021, and recommended that they be presented to Council for adoption at the 27 October 2021 Council meeting.
- [6] The Annual Report and draft Representation Letter are attached for the consideration and approval of Council.
- [7] The Annual Report includes the Statement of Service Performance for each group of activities and Financial Statements for Council as a whole, and the Group. The Group comprises Council and its wholly owned subsidiary, Port Otago Limited, and its subsidiaries.

- [8] The draft Statement of Service Performance and preliminary financial result for the year were presented to the Finance Committee on 25 August 2021.
- [9] The preliminary financial result for the period 1 July 2020 to 30 June 2021 included detail and explanation around the major variances between actual and planned operating expenditure. The significant adjustments between that preliminary report and the final financial result included in the Annual Report are detailed below:
 - a. Re-classification in the Annual Report of councillors' remunerations of \$854,000 from employee benefits expense expenditure in the preliminary result to other expenses expenditure in the Annual Report.
 - b. A change in interpretation of PBE IPSAS 31 Intangible assets by the IFRS Interpretations Committee resulted in \$910,000 being recorded as an expense instead of being recognised as an intangible asset.
 - c. Revaluations had not been completed at the time the preliminary result was presented. Investment Property was revalued as at 30 June 2021 and resulted in a \$1,542,000 gain, increasing the value of the asset and revaluation reserve.
 - d. The shares in subsidiary Port Otago Limited were revalued as at 30 June 2021 and resulted in a \$75,966,000 gain, increasing the value of the asset and revaluation reserve.

CONSIDERATIONS

Strategic Framework and Policy Considerations

[10] None noted.

Financial Considerations

[11] None noted.

Significance and Engagement Considerations

[12] None noted.

Legislative and Risk Considerations

- [13] Under section 98 of the Local Government Act Council is required to prepare and adopt an Annual Report within 4 months after the end of the financial year.
- [14] An extension to this timeframe was granted to allow 6 months for completion however Council has remained within the original 4-month period.

Climate Change Considerations

[15] None noted.

Communications Considerations

[16] None noted.

NEXT STEPS

[17] None noted.

Council Meeting 2021.10.27

ATTACHMENTS

- 1. Annual Report 30 June 2021 [**7.1.1** 135 pages]
- 2. Draft Representation Letter October 2021 [7.1.2 5 pages]

Council Meeting 2021.10.27

Annual Report

For the period

1 July 2020 to 30 June 2021

Section One: Introduction	2
Message from our Chair & Chief Executive	3
Councillors and their constituencies	5
Our Strategic Plan and Values	6
Development of Māori capacity to contribute to decision-making	7
Acknowledgements	8
Community outcomes	8
Section two: Our activities in depth	9
Overview of our activities	10
Statement of service provision	10
Environmental	11
Regional Leadership	26
Regulatory	33
Flood Protection and River Management	38
Safety and Hazards	44
Transport	51
Section three: Financial statements	57
Funding impact statements for Otago Regional Council activities	58
Financial Statements	66
Annual Report Disclosure Statement for year ending 30 June 2021	122
Additional information	130
Section four: The Organisation	131
Directory	132
Office and depot locations	133
Statement of compliance	133
Section five: Independent auditors' report	134

Section One: Introduction

Message from our Chair & Chief Executive

If there's one thing we can rely on these days, it's that change is a constant, and the Otago Regional Council has needed to be agile in our response to change over the last year. We continue to gear up in expertise and resource as we drive our work forward to support a healthy, sustainable environment in Otago.

Our year began with a change in the Council, as Cr Andrew Noone replaced Cr Marian Hobbs as Chair in July 2020.

Our staff and communities have been resilient in their response to the shifting circumstances of the COVID-19 pandemic.

Significant government reforms also continue to impact our work programme. A lot of our activity is driven by central government, and these changes affect how we prioritise issues, distribute resources and make local decisions for Otago.

Planning for water reforms has had a big impact on our resourcing, planning, and community engagement. We are looking forward also to the local government reform package and resource management reform.

Throughout the year, Council made various decisions to invest in additional staff and to spend money where opportunities arose through COVID-19 recovery, like the 'Shovel Ready' climate resilience projects. Extra staff resource that was not included in the Annual Plan became necessary as a consequence of freshwater reform in 2020.

One of our roles is to create and uphold regional plans that set out how natural and physical resources are best managed in Otago. To achieve this, our Regional Plan: Water for Otago promotes the sustainable management of water using policies and methods to address freshwater use, development and protection.

'Quick-fix' changes to our Water Plan were introduced this year as interim measures to improve Otago's water quality while we work on a new Land and Water Regional Plan. We proposed two plan changes: Plan Change 7 (Water Permits) and Plan Change 8 (Water Quality), as well as a third plan change to the Regional Plan: Waste for Otago; Plan Change 1 (Dust Suppressants & Landfills). In April 2020, the Minister for the Environment, the Hon. David Parker, at our request, 'called-in' the proposed plan changes and referred them to the Environment Court for decisions. These plan change processes have taken up substantial staff and legal counsel time in 2020-21.

We continue to develop and strengthen our programmes for effective water management, safe and secure communities in the face of climate change, urban development, and Otago's biosecurity and biodiversity.

Our science capabilities and capacity in freshwater have grown over the past year as we continue to bolster `on the ground' action related to Otago's natural environment. A key part of our work has been developing an integrated freshwater management unit (FMU) based research programme. We've taken on 16 more staff to manage regulatory processes relating to water and succeeded in processing all resource consents received within required timeframes.

Our work in biodiversity and biosecurity forges ahead as we finished mapping biodiversity sites (across public and private land) and prioritising these for active management, in keeping with the requirements of our Biodiversity Action Plan. This is a critical database for future work.

We're leading the Head of Lake Wakatipu natural hazards adaptation project —a strategic and holistic approach to address natural hazards issues for the longer term and to consider future climate change, landscape changes, and multiple natural hazards. The approach is a blueprint for community-led decision making in areas affected by natural events and climate change, and incorporates the values and views of the local community and other project stakeholders and partners.

We're also making good progress in public transport. Over the past year, patronage of public bus services in Dunedin has increased, despite the disruptions of COVID-19. Dunedin is the only network in New Zealand where patronage rates are higher than they were in pre-COVID times. Overall public satisfaction with our Orbus services scored at 94% in Dunedin and 96% in Wakatipu in surveys taken in July and May 2021 respectively.

Gaining central government funding to support our vital flood protection and river management work has been a welcome boost. We have been awarded \$5.4 million from central government's Climate Resilience Fund for four flood resilience projects in Otago — to update, upgrade and restore infrastructure at West Taieri, Riverbank Road, Robson Lagoon (Lake Tuakitoto Wetland) and Outram.

We were also successful in accessing over \$960,000 from the Department of Conservation's Jobs for Nature fund towards a three-year project for pest plant control on high value biodiversity QEII covenant land in Otago.

On an internal note, in June 2021 Port Otago, who are 100% owned by Otago Regional Council, bought the former Warehouse Group building in central Dunedin to be our new head office. The site will be repurposed over the next two years and fulfils our requirements to host public-facing, office, and operational activities at one location. It includes infrastructure for electric fleet vehicles and will provide greater business continuity in the event of a disaster.

Strong relationships with our iwi partners, communities and stakeholders are fundamental to achieving our goals for Otago's environment. We're committed to solidifying our relationship with Kai Tahu. Mana to Mana, the ropu of councillors and Otago rūnaka chairs, has met regularly in 2020-21, consolidating our iwi partnership at a governance level.

Otago Regional Council is continuing to evolve and respond as we support Otago communities through changes of all different kinds. Good quality relationships with common goals mean we're moving forward together, building resilience, to achieve the best possible outcomes for our environment and people.

Sarah Gardner Andrew Noone

CEO Chair

Councillors and their constituencies

Your elected Otago Regional Councillors represent the region's four constituencies – Dunedin, Dunstan, Moeraki and Molyneux.

Chair - Andrew Noone

Deputy Chair - Michael Laws

Dunedin constituency

There are six councillors who represent the Dunedin constituency. Dunedin is comprised of central Dunedin and the Waikouaiti Coast, West Harbour, Otago Peninsula and Saddle Hill community board areas located within the Dunedin City territorial area.

Cr Marian Hobbs

Cr Hilary Calvert

Cr Gretchen Robertson

Cr Bryan Scott

Cr Michael Deaker

Cr Andrew Noone

Dunstan constituency

There are three councillors who represent the Dunstan constituency. Dunstan is comprised of the Central Otago District and Queenstown Lakes District territorial areas.

Cr Alexa Forbes

Cr Gary Kelliher

Cr Michael Laws

Moeraki constituency

There is one councillor who represents the Moeraki constituency. Moeraki is comprised of the Otago portion of Waitaki District territorial area, being part of the Ahuriri and Corriedale wards, and the entirety of the Oamaru and Waihemo wards.

Cr Kevin Malcolm

Molyneux constituency

There are two councillors who represent the Molyneux constituency. Molyneux is comprised of the Clutha District territorial area and the Mosgiel-Taieri and Strath-Taieri community board areas located within the Dunedin City territorial area.

Cr Carmen Hope

Cr Kate Wilson

Our Strategic Plan and Values

Our strategic plan and values were released in October 2019. These set the direction for us as a regional council and help guide the organisation to deliver on our priorities for the good of the region.

Our Mission: Working together for a sustainable Otago

Our Vision:

- o A healthy environment
- o A connected community
- o An engaged and proud community
- o A strong economy
- o A future-proof region

In everything we do, our focus is to: Protect, Connect, Enhance, Enable.

Before the 2022 financial year ended, we will develop and strengthen our programmes for:

Effective water management

- > Transitioning towards a robust, values-based, and integrated management framework
- Managing water allocation issues in catchments where water is scarce, for good economic, social and environmental outcomes
- > Supporting and promoting water quality improvements in degraded catchments

Safe and secure communities in the face of climate change

- > Assess and communicate the effects of climate change in the region
- > Assist climate change adaptation and risk mitigation

Urban development strategy

- Set minimum targets for development capacity as required by National Policy Statement (NPS) for urban development capacity
- Support city and district councils to ensure urban growth and development is environmentally sustainable

Improving Otago's biosecurity and biodiversity

- > Deliver a plan for how we do 'these functions' in the future
- > Deliver an implementation plan for the pest strategy

We will seek excellence on our core activities:

- o Environmental
- o Regional leadership
- o Regulatory
- $\circ \quad \text{Flood protection and river management} \\$
- o Safety and hazards
- $\circ \quad \mathsf{Transport}$

Strategic Directions: Over the course of the 2020-21 year Council developed Strategic Directions which document our mission and vision for the future, replacing the Strategic Plan referenced above. The Strategic Directions helped inform the development of the 2021-31 Long-term Plan (LTP) and Community Outcomes have been updated for the coming years.

Development of Māori capacity to contribute to decision-making

The Otago Regional Council values its relationship with Kāi Tahu Papatipu Rūnaka. Over 2020-21 we have worked with our iwi partners and their resource consultancy arms (Aukaha and Te Ao Marama) to give effect to the Treaty of Waitangi partnership, strengthen it and acknowledge the unique, enduring relationship iwi have with this land.

The acknowledged practice of Te Rūnanga o Ngāi Tahu is that consultation in the first instance is with Papatipu Rūnanga. There are four Kāi Tahu ki Otago Rūnaka being:

- Te Rūnanga Moeraki
- Kati Huirapa Rūnanga ki Puketeraki
- Te Rūnanga o Ōtākou
- Hokonui Rūnaka

There are three Ngāi Tahu ki Murihiku Rūnanga with interests in the region as well, which are:

- Awarua Rūnanga
- Waihopai Rūnanga
- Ōraka-Aparima Rūnanga

Key focus areas this year have been:

- Partnership work: We were committed to supporting and facilitating iwi participation in our workstreams and decision making, and building the work we were doing in partnership. For 2020-2021 key opportunities included:
 - Embedding the partnership into Long-term Plan 2021/31
 - Strengthening governance engagement in the partnership, via four meetings of Mana to Mana (and refreshed Terms of Reference)
 - Iwi representatives on Strategy and Planning Committee
 - Development of the Strategic Directions 2021-31 (unpublished)
 - Development of the Regional Policy Statement (notified)
 - Input into the Otago Climate Change Risk Assessment (published)
 - Development of He Mahi Rau Rika (Significance, Engagement and Māori Participation Policy) (draft)
 - Strategy, Policy and Science Directorate hui at Ōtākou Marae
 - Rūnaka feedback on Council's values translations and graphic development
 - Development of Freshwater Action Planning Draft Policy (on-hold)
 - Land and Water Regional Plan Governance Group (ongoing)
 - Land and Water Regional Plan chapter development (ongoing)
 - Consenting activity established working relationship (ongoing)
 - Compliance activity emerging cooperation (ongoing)
 - Biodiversity Regional Hui cooperation (ongoing)
 - New work streams being established in the urban planning and biosecurity space
- 2. Internal bicultural competence: We recognised the need to invest in building the bicultural competence of our staff. Bicultural competence is the ability to work alongside Te Ao Māori (Māori worldview) with confidence and understand how it is relevant to the work Council does. People who are biculturally competent are usually able to relate to other ideas and people in a more flexible and adaptable manner, so in addition to working towards a greater relationship between Council and mana whenua, it is also a fantastic soft skill for our staff to be in command of.

The Otago Regional Council has entered into an agreement with the Otago Polytech to provide bicultural competency training over the next three years. This include providing training modules on Te Reo, Tikaka, and Treaty of Waitangi, with associated assessment and micro-credentials to be achieved as a demonstration of learning.

Acknowledgements

We thank the district and city councils, other institutions, urban and rural industries, Kāi Tahu and the communities of Otago for working constructively with us to ensure the best possible outcomes for our region and its people.

Andrew Noone Chairperson Sarah Gardner Chief Executive

Community outcomes

The community outcomes below were set out in the Council's 2018-28 Long-term Plan. These identify the desired results that the Otago Regional Council has been seeking to achieve. The delivery of our significant activities contributes to:











A healthy environment

A place where people can enjoy their environment safely, productively and respectfully

A connected community

Service delivery that puts the community first and ensures that the operations are customer driven, efficient and fit-forpurpose

An engaged and proud community

Communities empowered to be the champions and custodians of their environment in Otago

A strong economy

A region that prioritises sustainability as an economic measure whilst being attractive to industry

A future-proof region

A region that is prepared for the future environmental challenges and that retains the characteristics that make Otago a great place for everyone

Section two: Our activities in depth

Overview of our activities

Otago Regional Council groups its 12 significant activities under the following six result areas or groups of activities. The bullet points show the significant activities that contribute to the result areas.

Environmental

'On the ground' action related to Otago's natural environment

- Freshwater implementation
- o Biodiversity and biosecurity
- o Air
- o State of the environment reporting

Regional leadership

Supporting informed decision making and an engaged community

- o Governance and community engagement
- Regional planning and urban development

Regulatory

Professional service and action supporting the sustainable management of Otago's natural resources

o Consenting, monitoring, investigations and enforcement

Flood and river management

Professional services, action and infrastructure to protect our communities and environment

- o Flood and drainage schemes
- o Rivers and waterway management

Safety and hazards

Professional services, planning and action to protect our communities and environment

- o Civil Defence and Emergency Management
- Natural hazards and climate change adaptation

Transport

Planning, contract management and action to provide choice and to support the regional economy

 $\circ \quad \text{Transport planning and public passenger transport} \\$

Statement of service provision

This section reports on Council's performance against service measures adopted in the Long-term Plan 2018-28 and updated in subsequent Annual Plans. Performance is reported under groups of significant activity. Funding Impact Statements that identify the costs and funding associated with each significant activity are included in section three of this document.

Key for significant activities achievement

The following table provides a key for understanding the reporting of performance against the significant activities.

Target has been achieved

Target has been partially achieved

Target has not been achieved

Environmental

'On the ground' action related to Otago's natural environment



Freshwater

Looking after Otago's water is our top priority. We worked with local communities throughout our region to achieve good outcomes in managing water quality and quantity.

Through leadership, setting a clear direction and sharing our knowledge with others, we are building a positive future for our environment, for ourselves and for generations to come.

Behind our on-the-ground actions collaborating with communities to protect our water resource, sits the legal framework of central government requirements and regional planning processes.

We operate within the National Policy Statement for Freshwater Management (NPS FM) and our Regional Plan: Water (RPW).

This included working closely with identified catchments so they can meet permitted activity rules, and improve our monitoring of river flows and water takes where needed to inform future decision making. We are also working actively with community groups to encourage innovative practices to improve or maintain good water quality.

We're committed to playing our part to preserve Otago's precious freshwater resource.

There is one activity that makes up our significant activity, Freshwater:

The Good Water Programme (GWP)

PERFORMANCE AGAINST LEVELS OF SERVICE TARGETS

Service Statement: Water quality across Otago is maintained and improved						
Measure	Target	Result				
Develop an integrated freshwater management unit (FMU) based research programme to inform the Land and Water Plan, and report progress.	Research programme is presented to committee by 30 June 2021					
Comment on targets: The freshwater management unit (FMU) based science programme to inform the new Land and Water Plan has been finalised. Council's Science Team presented a regional precautionary approach for the hydrology to the Strategy and Planning Committee on 12 November. The full programme of work was presented to Council on 23 rd June and the regional precautionary approach was adopted across the work programme.						
Measure	Target	Result				
Water quality attributes are assessed by FMU annually.	Report annually against national standards, indicate trends and identify issues					
Comments on target: Water Quality attributes were assessed at 114 sites: 106 river sites and 8 lake sites as part of the State of the Environment (SOE) monitoring programme. The SOE Water Quality Report Card was presented to Council on 14 th October and provided an assessment of the compliance of Otago's water quality with the Water Plan. Compared to						

the previous year's water quality results, 83 sites retained the same grade, 20 sites improved and 11 sites degraded. Results of State of Environment water-quality monitoring across the region are indicated on the map below and

further detail is available in the annual water quality reports on the Otago Regional Council website.

Water Quality in Otago

Results of the State of Environment water-quality monitoring 2015-2020:

Measure	Target	Result
The Catchment Advisory Group will adopt a position on how ORC will support groups.	The Catchment Advisory Group makes recommendations to Council by December 2020	

Comments on target:

Council convened a Catchment Support Advisory Group made up of staff and councillors, catchment group representatives and a regional coordinator from NZ Landcare Trust. The group met to develop a set of working principles and an approach to allocate funding set aside in this year's budget to support local groups to improve water quality. In October the Group recommended that Council support the establishment of an overarching organisation that would help Catchment Groups through employing staff to provide facilitation, administrative and project support. The initiative now employs a fulltime Otago regional coordinator and a part-time Otago Catchment Communities coordinator to provide organisational support for catchment groups and volunteers, helps groups secure funding, provides administration and communication support, and facilitates access to experts, information & technology.

Measure	Target	Result
Support Catchment Groups in Otago to deliver their	Areas of support are identified, and	
environmental outcomes and objectives.	progress reported.	

Comments on target:

Support was provided to catchments groups via participation in meetings, through the provision of technical advice, funding and/or assistance with water quality sampling. Specific support included:

- Funding the establishment of Otago Catchment Communities, who have achieved:
 - o Attended 27 meetings, with 18 different Catchment Groups in Otago.
 - Undertaken specific projects including: Otago Dairy Leaders Forum, Otago Catchment Group Leaders Forum, development of an MPI Funding Application and faciliated workshops.
- Assisted Cardrona Catchment Group and Wai Wanaka with Land Use Capability information
- Led an Owhiro Catchment project focused on improving water quality, in conjuction with NZ Landcare
- Created a management plan for Tomahawk Lagoon, in consultation with local community
- Created a draft Lake Tuakitoto Management Plan in order to faciliate community engagement and confirmation of final actions
- Winter grazing, critical source area training and farm environmental plans sessions held with four Catchment Groups (57 farmers)

Measure	Target	Result
Work with Friends of Lake Hayes and other stakeholders to review the Lake Hayes Management Strategy and develop a programme of work for managing the water quality and flood hazard of Lake Hayes.	Complete the Review and prepare the programme no later than 31 March 2021	

Comments on target:

Council engaged with Friends of Lake Hayes, the Lake Hayes community, iwi and other stakeholders throughout the year to review and develop a programme of work. The programme of work includes augmentation of the water body to improve water quality and the installation of a culvert to mitigate flooding risk. Implementation of the work programme is underway. More broadly, a revised Wai Whaka Ata/Lake Hayes Strategy draft was completed in March and is in the process of being finalised. The Wai Whaka Ata/Lake Hayes Strategy Group has been established to provide leadership in relation to implementation of the revised strategy.

Measure	Target	Result
Water Plan/s Implementation Action Plan and National Direction is progressed.	Implementation Plan is finalised in line with Plan Changes being made operative	
	Actions are implemented according to approved timeframes once Water Plan/s are operative	
Comments on targets:		

<u>Target 1:</u> Implementation plans have been developed for Plan Change 1, Plan Change 8 and for Action for Health Waterways. The implementation plans have progressed where appropriate and implementation is being overseen by the Good Water Programme Delivery Team and Good Water Programme Steering Committee.

<u>Target 2:</u> Actions associated with the development of Plan Change 1 and Plan Change 8 were implemented. Further actions associated with the implementation phase on the Plan Changes were paused, awaiting final decision from the Environment Court to be operative.

TELLING THE PERFORMANCE STORY

The FMU based research programme to inform the Land and Water Plan:

Council's science capability and capacity has grown significantly in the last year in order to build the capability to deliver the knowledge required for the new Land and Water Plan. Since June 2020, five new scientists, three team leaders and a research and contracts coordinator have been appointed into the science team while two vacancies in the team are still existing (senior freshwater ecologist and an agricultural systems scientist).

A research programme has been put into place to inform the LWRP and includes modelled hydrology, contaminant reduction scenarios, habitat studies, groundwater data, surface water quality, land use, soil attributes, wetlands, estuaries, biodiversity, fish passage and barrier information. The National Policy Statement on Freshwater Management (NPSFM) 2020 has significantly increased Otago Regional Council's obligations for wetland and fish passage management. Due to the size of these tasks, it is expected that these programmes will extend past 2023, likely resulting in plan changes beyond 2023. These programmes will be brought to Council for their consideration next financial year.

Catchment group support:

An overarching structure to support the long-term sustainability of catchment groups in Otago was established, fully funded by the Otago Regional Council. The purpose of Otago Catchment Community (OCC) is to create and support an Otago wide network of catchment groups that are addressing environmental issues now and for generations to come.

The overall objective of OCC is improved management of Otago's environment, with a focus on rural water quality, by enabling and supporting an active, engaged and effective Catchment Group network. The Otago Catchment Community will encourage a thriving Catchment Group network by:

- 1. Providing organisational support for Catchment Groups and volunteers
- 2. Assisting with the formation and direction setting of new and emerging groups
- 3. Assisting individual groups with identifying funding sources and writing applications
- 4. Providing administration support to help create and run groups
- 5. Providing communication support to help design, write and distribute information
- 6. Facilitating access to experts, information and technology
- 7. Establishing enduring funding pipelines to support changing needs
- 8. Acting as a conduit between government, regional authorities and stakeholders

In addition to the work of OCC, Otago Regional Council has provided technical expertise to a range of Catchment Group across the region.

Lake Hayes restoration programme progress:

Significant progress has been made this year to develop and implement a programme of work for managing the water quality and flood hazard of Lake Hayes. A draft Wai Whaka Ata Lake Hayes Management Strategy was developed and is currently being progressed with mana whenua and a group of key stakeholders. A request for proposal has been created for the project management and delivery of the culvert and water augmentation at Lake Hayes. Council was on-track at 30 June 2021 to secure resource to manage this project. Further scientific work was undertaken with NIWA to explore augmentation implementation options.

COMMUNITY OUTCOMES

Our work in Freshwater Implementation contributes to the following community outcomes:











A healthy environment

A place where people can enjoy their environment safely, productively and respectfully

An engaged and proud community

Communities empowered to be the champions and custodians of their environment in Otago

A future-proof region

A region that is prepared for the future environmental challenges and that retains the characteristics that make Otago a great place for everyone

Biodiversity and Biosecurity

Otago is home to unique species that we need to look after. We share and understand the community's aspirations to protect our region's indigenous plants and wildlife.

Our Regional Pest Management Plan (Pest Plan) sets out the framework for how pest plants and animals specified in the plan will be managed in Otago over the next 10 years. It is supported by a Biosecurity Strategy that looks at how we will work with other organisations and the community to achieve the goals set out in the pest plan. Our work to support Otago's biosecurity includes supporting the control of prolific pests such as wilding pines, wallabies and rabbits. We do this by educating our communities, facilitating compliance and sometimes funding community projects.

Maintaining our biodiversity is a huge challenge. Although Council's work programme is in a developmental phase the biodiversity mapping which we have undertaken is an important step forward in prioritising actions that protect and support our plants and animals to thrive.

Our ECO Fund supports community projects that aim to protect, enhance or promote our local environment. We encourage and empower communities to take local action with the fund being fully subscribed this financial year.

There are four activities that make up our significant activity, Biosecurity & Biodiversity:

- o Environmental Enhancement
- Biodiversity
- Biosecurity pest management
- Wilding Pines

PERFORMANCE AGAINST LEVELS OF SERVICE TARGETS

Service Statement: Collaborate with the regional community to potentially invest and fund environmental enhancement projects that deliver good environmental and social outcomes.		
Measure	Target	Result
The ECO Fund is administered to support community-led projects across Otago that protect and enhance the environment.	The agreed funding of \$250,000 for the 2020-21 year is fully allocated to approved projects	
	Report to Council twice yearly on the allocation of the fund, status of fund recipients and summary of project outcomes -	

Comments on target:

The ECO Fund has two funding rounds per year and the agreed funding was fully allocated. This year we received 60 applications, requesting more than \$830k in total. 10 applications were approved in the October round for \$124,723 and 11 were approved in the March round for \$123,525; bringing the total allocated to \$248,248. Reports on the allocation of the fund, fund recipients and project outcomes were presented to Council in May and November. Projects span across the region and cover diverse environmental enhancement objectives such as wetland restoration, possum control strategies, green skink translocation, environmental recreational enhancements, reforestation of waste land, and the development of backyard ecosanctuaries.

Service Statement: Implement the Biodiversity Action Plan		
Measure	Target	Result
Implement the Biodiversity Strategy and Action Plan and review actions as required.	Priority targets within the Biodiversity Strategy and Action plan are identified and achieved as scheduled	

Comment on target:

The Biodiversity Strategy and Action Plan has been implemented and reviewed as required. Priority targets were identified, and a range of actions were achieved as scheduled. Biodiversity mapping prioritisation of sites for active management has been completed, as has efforts to build on predator and weed initiatives to develop and implement landscape-scale programmes. A Partnership Lead — Biodiversity role has been established to support regional collaboration and national engagement. Council initiated a regional partnership with Kai Tahu and public sector agencies to advance indigenous biodiversity outcomes across the region.

Further work is required to complete other priority actions including development of a biodiversity research programme, scoping work to develop a common platform to share information on biodiversity and biosecurity, providing Good Management Practices (GMP) for biodiversity and on scoping a regional strategy.

providing Good Management Practices (GMP) for biodivers	ty and on scoping a regional strategy.	
Service Statement: Establish controls over animal and pla productive capacity and community health	nt pests to maintain and enhance biodiversit	y, protect
Measure	Target	Result
Implement the current Biosecurity Operational Plan.	All targets within the Biosecurity Operational Plan are achieved	
Comments on target: Implementation of the Biosecurity Operational plan has prexceeded, however in other areas targets have not been ful	_	nave been
Measure	Target	Result
Review the Biosecurity Operational Plan	Complete a review of the Biosecurity Operational Plan by 31 March 2021	
Comments on target:		

The review of the Biosecurity Operational Plan was completed by March. As a result of the review a revised plan has been drafted and was presented and approved by Council in June.

TELLING THE PERFORMANCE STORY

Environmental Enhancement

In addition to the ECO-fund Otago Regional Council also supported selected initiatives and organisations across the region which deliver biosecurity, biodiversity and environmental outcomes that align with our strategic objectives. Council made financial contributions to Predator Free Dunedin, the Yellow Eyed Penguin Trust, Orokonui Ecosanctuary and Wakatipu in the Wild.

Biodiversity

The biodiversity programme has seen an increase in both engagement and technical activities. A new Partnership Lead in Biodiversity commenced in September 2020 and an Otago Regional Council Biodiversity Working Group was established in October 2021. Achievements this year include:

- Ecosystem mapping work was completed in late 2020 and is in the process of being released to a wider audience in 2021.
- Hosted a series of Otago Biodiversity Forums with iwi partners and key stakeholders in Alexandra and Dunedin
- Continue to develop 'road map' for the Otago Biodiversity Partnership.
- Engaged with DOC staff on Taieri river catchment programme around biodiversity.
- Engaged runaka partners on release and use of indigenous ecosystems mapping and attended the Te Ao Turoa Partnership meeting.

The biodiversity mapping and ecological prioritisation of potential sites for active management was conducted across the region, irrespective of whether land was held in private, public or lease-hold tenure. This work was commissioned to meet Action 3.1 of the Council's Biodiversity Action Plan. The biodiversity mapping has captured three outputs:

- current extent of indigenous ecosystems across Otago for terrestrial, fresh water, and marine environments.
- an estimation of the ecosystem coverage across Otago today had human settlement not occurred. This is called the 'potential' ecosystem coverage,
- mapping of significant habitat for 22 fauna species; Wildlands was commissioned to produce the mapping, which was completed in August 2020.

The mapping and spatial ecological ranking work will enable Council to work with others in the private and public realms to identify where the best return on invest in active management of indigenous biodiversity will be, and to develop effective management responses.

Council has strengthened partnerships this year and initiated a regional partnership with Kai Tahu and public sector agencies to advance indigenous biodiversity outcomes across the region. The partnership includes Otago Regional Council, DOC, all Territorial Authorities in Otago, and Kai Tahu through representation by Aukaha. The forum has met three times over the past year and is in the process of determining its purpose and the most appropriate way to develop a regional strategy and identify collaborative biodiversity projects.

Additionally, Council has successfully gained funding from the Department of Conservation for a project called "Maintaining the Gains", which seeks to protect and restore indigenous biodiversity on QEII National Trust covenanted land in Otago.

Biosecurity - pest management

Otago Regional Council has been actively implementing its obligations under the Regional Pest Management Plan, Biosecurity Strategy and the Regional Pest Management Plan - Operational Plan. A major transformation of biosecurity activities commenced, including a rework of Council's compliance activities and associated systems and processes.

Key achievements included:

- 331 rabbit inspections against Regional Pest Management Plan rules, against a target of 130; 53% of properties were compliant,
- Leading the establishment of community responses to rabbit management in Lake Hayes, Albert Town and Gibbston and planning for further facilitated action in Hidden Hills, Queensbury and Moeraki,
- 5,081 pest plant inspections against Regional Pest Management Plan rules, against a target of 3,215. Based on first inspections, 50% were compliant,
- 858 surveys done for Annual 'Check, Clean Dry' advocacy on aquatic pests over summer,
- Establishment of two Regional Co-ordination Groups (RCGs), one each for Wilding Conifer Management and Wallaby Surveillance and Control,
- Within the Wilding Conifers programme 21,817 hectares have been controlled in the Wakatipu area and 13,445 hectares in Central Otago (as of March 2021).
- Ground and aerial based wallaby surveillance activities in the North Otago, Hawea, Dunstan and the Hawkdens management units.

Wilding Pines

Otago Regional Council plays a lead role in facilitating government funding and overseeing aspects of delivery of Wilding Pine removal. This year increased funding from MPI for Wilding Pine removal has seen in a significant increase in this activity and resulted in control operations covering more than 35,000 hectares in Central Otago and Wakatipu areas.

SUPPORTING INFORMATION:

Rabbit Inspections	Count
Compliant	174
Non-Compliant	157
Total	331

Plant Inspections		
Inspection Type	Compliance Status	Count
First Inspections:		
	Compliant	1,821
	Non-compliant	1,811
	Potential Plant Pests*	814
	Total	4,446
Re-Inspections:		
	Compliant	370
	Non-compliant	263
	Potential Plant Pests	2
	Total	635
Total Inspections:		5,081

^{*}Plants that may present a threat to the region and are classified as organisms of interest in the Regional Pest Management Plan.

COMMUNITY OUTCOMES

Our work in Biosecurity & Biodiversity contributes to the following Community Outcomes:











A healthy environment

A place where people can enjoy their environment safely, productively and respectfully

An engaged and proud community

Communities empowered to be the champions and custodians of their environment in Otago

A future-proof region

A region that is prepared for the future environmental challenges and that retains the characteristics that make Otago a great place for everyone



19

Council Meeting 2021.10.27

Good air quality is necessary for health and well-being.

We are responsible for making sure our region complies with the government's National Environmental Standard for Air Quality and, under the Resource Management Act, for controlling the discharge of contaminants into the air.

Meeting air quality standards is a particular challenge in localities with extremely cold winter weather and strong temperature inversions.

This activity is about implementing the Air Quality Strategy. We are interested in solutions that will continue to warm homes while improving air quality.

There is one activity that makes up our significant activity, Air:

o Air Strategy Implementation

PERFORMANCE AGAINST LEVELS OF SERVICE TARGETS

Service Statement: In targeted towns we work to reduce PM10 emissions for ambient air quality			
Measure	Target	Result	
Review Air Strategy implementation approach.	Programme review reported to Committee by 30 June 2021.		
Comments on target: The review of the Air strategy implementation approach term Plan (LTP) process conducted during the reporting current Air Strategy is to be reviewed and a new implen	year removed the relevance of this target and me	asure. The	

TELLING THE PERFORMANCE STORY

The Council decision to delay reviewing the Air Implementation Programme was difficult and reflected an understanding that the community must have confidence that future expenditure to improve air quality will achieve desired results. To achieve that confidence Council needs to review the underpinning Air Strategy and Regional Plan. Otago Regional Council has committed to doing that. We are aware that there is no one simple solution, and we need to learn from other approaches and take a co-ordinated response to ensure people are warm, healthy, and secure in their homes. This means for example that the funds for subsidising the installation of clean burning technology under the 'Clean Heat Clean Air Programme' was not replenished.

This year Council's work on Air focussed on region wide monitoring during winter, the results of which will help to inform the Air Plan review.

Otago Regional Council contributed to the Cosy Homes Trust in support of their work towards warm homes and clean air as a founding Trustee.

COMMUNITY OUTCOMES

Our work in Air contributes to the following Community Outcomes:











A healthy environment

A place where people can enjoy their environment safely, productively and respectfully

A future-proof region

A region that is prepared for the future environmental challenges and that retains the characteristics that make Otago a great place for everyone



State of the Environment reporting

It's important that we continually monitor water quality and quantity, and air quality. Our environmental monitoring has expanded to include programmes for biodiversity, estuaries and coastal monitoring.

Data and information is collected on the well-being of Otago's environment and reported on in the State of the Environment reporting processes.

This information supports the development of policies and plans, and indicate how well our region is doing in complying with existing plans. It is also a measure of the Otago Regional Council's performance in looking after the environment.

ORC hosts the project office for the national Environmental Monitoring and Reporting (EMaR) project. The objective of EMaR is to become more consistent and integrated in the collection and presentation of environmental data. The EMaR project is a partnership between the regional sector, central government and the Cawthron Institute. A focus for the regional sector has been to get better at telling our own regional stories and make data more accessible to public and for national reporting purposes.

There are three activities that make up our significant activity, State of the Environment reporting:

- o Ambient air quality monitoring
- Water quality and quantity monitoring
- o Environmental Monitoring and Reporting (EMaR)

PERFORMANCE AGAINST LEVELS OF SERVICE TARGETS

Service Statement: Provide high quality and timely environme decision makers and the community	ntal information, indicators and advice to	key
Measure	Target	Result
Monitor air quality to assess compliance with the National Environmental Standard requirement of no more than one daily average reading of PM10 per annum to be higher than 50 micrograms per cubic metre.	Regulatory obligations met and annual report presented to committee by December 2020	
Air Quality monitoring was conducted at four continuous mor obligations were met, and any exceedances of NES levels were report (calendar year 2020) was presented to the Data & Info results of the State of the Environment monitoring for air qual and temporal PM ₁₀ trends in Arrowtown, an outline of the monit Air Plan review, and an analysis of Otago's air quality data durin	notified publicly as required. The Annual A prmation Committee in March. The report ity for 2020 and also provided a summary oring projects required to inform the future	Air Quality included of spatial
Measure	Target	Result
Data quality and data availability monitored through Quarterly Reports shows compliance to relevant standards for sites defined in the "Monitoring Schedule for 2018-28 Long Term Plan" Comments on target:	90% of data has a Quality Code of fair or better; 95% of all data has been captured; 95% of data shall be quality assured in three months of collection	

Comments on target:

The quality of the data made available through our monitoring programmes continues to be high. Quarterly reports on data capture and quality show that 98% of hydrological network data capture was archived.

Data quality is categorized into quality code (QC) levels, as defined by the National Environment Monitoring Standards (NEMS). QC levels range from QC0 (missing data) to QC600 (highest standard). Quality code targets depend on the monitoring type, with State of the Environment (SoE) surface hydrology targeted at QC600, while groundwater and project sites are generally targeted at QC500. Of all SOE site data archived (including groundwater, rainfall, and water temperature), a total of 90% were of the highest or fair quality standard, while for project sites 89% were at QC600 or QC500 level.

Continuous data feeds are publicly available through the Otago Regional Council-Water Info website, which also displays any alerts (e.g. low flow or flooding). Water quality (including contact recreation) and air quality data are publicly available through the LAWA website.

Measure

Changes and trend in natural resource availability and quality are analysed and reported to the Council as per the schedule entitled "Monitoring Schedule for 2018-28 Long-Term Plan"

Target

Reports are provided to Council as per the schedule the schedule.

Comments on target:

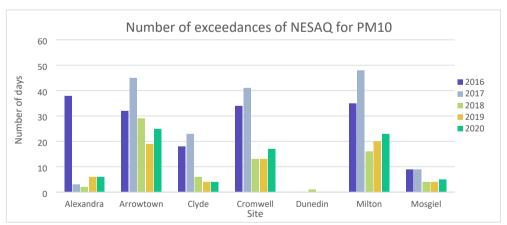
Reports presented to Council this year included the State of the Environment (SOE) Water Quality Report in October, the Groundwater Quality report and the Annual Air Quality report in March, the Lakes & Rivers Water Quality report in April, and the Contact Recreation Water Quality in June. The five-year Air Quality report was not completed by 30 June, however, is due to be presented to Council in September 2021. The SOE monitoring and reporting on estuary state has been completed. The estuary trophic index is a metric within the estuary monitoring protocol/ programme and included within the final reports. The estuary report is available but has not been presented to council because it describes 'state' only and there is insufficient data to describe changes and trends.

TELLING THE PERFORMANCE STORY

Ambient air quality monitoring

Four monitoring stations continually measured the level of particulate matter less than 10 microns (PM_{10}) in the air throughout the year. An additional three stations operated over the winter months. The data are available to the public on the LAWA websites. Exceedances are reported through news media during the winter months, as required.

In addition to the regular monitoring equipment maintenance ORC undertook intensive work on monitoring site upgrades in Arrowtown, Clyde, Cromwell and Milton. The upgrades involved replacing the older Beta Attenuation Monitors (BAMs) with new optical instruments which use light scatter to calculate concentrations of particulate matter. The new instruments will allow for better analysis of data due to their high resolution. Two of the monitoring sites now have equipment that can monitor smaller particulates (particulate matter less than 2.5 microns, PM_{2.5}) with a third site scheduled for upgrade in the next financial year. The monitoring of PM_{2.5} will provide a clearer picture of air quality and prepare us for the upcoming amendments to the National Environment Standards for Air Quality.



Water quality and quantity monitoring

Otago Regional Council's water monitoring programme consists of more than 130 monitoring sites across Otago: 110 river sites, and 22 sites and depths at nine lakes. Rainfall, flow, water level, groundwater as well as water quality attributes and macroinvertebrates are measured at sites across the region. During the summer months we carried out weekly recreational water quality monitoring at 25 popular swimming spots around Otago (rivers, lakes, and beaches).

We carried out monthly State of the Environment (SOE) water quality testing through our network of monitoring sites which measure the state and trends of water quality around the region. SOE monitoring results are based on five years of data taken when the flow site was at or below median flow.

The State of Environment report on the river and lake water quality in the region was presented to council in April. The study reports on the state of water quality on a site-by-site basis, relative to nationwide targets specified in the National Policy Statement for Freshwater Management 2020. The report considers 10 water quality variables and indicators and also assesses water quality trends at individual sites, and across Otago as a whole. The report tells us that water quality is best in the headwaters and at higher elevations, but it suffers at sites in smaller, low-elevation streams that drain pastoral or urban catchments.

The report does not analyse the drivers for water degradation trends. In the future, as Council gathers more detailed information on land use and land management changes at local and catchment scale further analysis will be possible. The report 'State and Trends of River and Lake Water Quality in the Otago Region 2000-2020' is available on the ORC website.

The results of the report will inform the development of our new Land and Water Regional Plan (LWRP), which divides the region by catchment into freshwater management units (FMU's) and will support Council and the community to implement other water quality improvement initiatives. Understanding the state and trends in water quality by monitoring water quality attributes will enable Council to set limits and/or prepare action plans to achieve the outcomes required in the new Land and Water Plan and then monitor them to assess progress. The Land and Water Plan is due to be notified in 2023 is being written to comply with National Policy Statement for Freshwater Management (NPSFM) 2020 requirements.

Growth of environmental monitoring programmes

In addition to our air and water monitoring programmes Council has been developing and expanding our monitoring programmes in coastal and estuarine environments, groundwater and biomonitoring. Coastal monitoring in 2020-21 has included scoping work to map marine biodiversity; the mapping will provide the basis for designing and developing coastal state and trends monitoring programme over the coming year. Fine-scale monitoring for estuaries was undertaken within the state of the environments (SOE) monitoring programme and work to design, develop and report on sediment monitoring for Otago's estuaries is on track.

The groundwater SOE report was presented to Council in March 2021 and highlighted key findings regarding groundwater quality in Otago. The report also identified a range of potential measures for improving Council's monitoring programme, public awareness, and the protection of groundwater quality. There is considerable work needed to extend the groundwater SOE network to collect the data Council needs to fully inform a Land and Water Regional Plan for each FMU. A programme to replace unsuitable or privately owned SOE bores with new dedicated SOE bores at key sites, will begin in the next financial year.

The biomonitoring programme included monitoring macroinvertebrates (annually) and periphyton (monthly) at 33 sites, additionally a new programme to monitor organic matter breakdown representing the ecological processes attribute in the National Policy Statement on Freshwater Management (NPSFM) was implemented. Continuous dissolved oxygen meters are being added to the network strategically and will inform many of the NPSFM attributes. Otago Regional Council commissioned external expertise for advice

on setting Otago thresholds, rather than national. It is intended that a revised SOE biomonitoring programme will be implemented after the LWRP is notified in 2023.

National Environmental Monitoring and Reporting

Otago Regional Council continued to host the project office for the national Environmental Monitoring and Reporting (EMaR) programme. The Environmental Monitoring and Reporting programme's overall aim is to make fundamental changes to how the regional sector delivers environmental monitoring and reporting functions through a number of data and information projects. Information about the National EMaR programme and projects can be found on the LAWA website.

Aquarius project

Behind the scenes Otago Regional Council has undertaken a project to revolutionise how we manage our environmental data. Environmental data underpins a significant part of the current and future work undertaken by Council. Demand on datasets and information continues to grow and the use of this data is also expanding by Council and its stakeholders.

The previous systems and databases which had been used to manage Council's environmental data were at risk due to outdated technology and loss of technical support. The multi-year project has involved the migration of data from the existing time-series database to the new 'Aquarius' platform ensuring a fit for purpose and robust system. This new platform will be the backbone of our public facing environmental information. Despite the challenges presented by COVID-19 and a remote project team, the initial stages of the project have been delivered within agreed timeframes and under budget. The new database is now being used for daily operation requirements by multiple teams within the organisation. The final stage of the project will be undertaken early in the new financial year and will involve replacement of the WaterInfo web graphs with an interactive Web Portal for environmental data.

COMMUNITY OUTCOMES

Our work in State of the Environment Reporting contributes to the following Community Outcomes:



A healthy environment

A place where people can enjoy their environment safely, productively and respectfully



An engaged and proud community

Communities empowered to be the champions and custodians of their environment in Otago



A future-proof region

A region that is prepared for the future environmental challenges and that retains the characteristics that make Otago a great place for everyone

25

Regional Leadership

Supporting informed decision making and an engaged community



Governance and Community Engagement

We want voices around Otago to be heard through our elected representatives, and our consultation and engagement activities, and to provide quality leadership that benefits our region.

Our goal is to deliver governance support and process that enables a robust, transparent democratic practice for Council's elected members and for community participation.

There are three activities that make up our significant activity, Governance and Community Engagement:

- Governance and democracy
- o Public awareness
- Response to external proposals

PERFORMANCE AGAINST LEVELS OF SERVICE TARGETS

PERFORMANCE AGAINST LEVELS OF SERVICE TARGETS			
Service statement: Governance support and process that enables a robust and transparent democratic practice for Council's elected members and the community			
Measure	Target	Result	
Percentage of official information requests responded to within statutory timeframes	100%		
Comment on target: There were 141 official information requests received and 140 were fulfilled within statutory timeframes; 99% compliant.			
Measure	Target	Result	
Percentage of council agendas that are publicly available two working days or more before a meeting.	100%		
Comment on target: Agendas are routinely put on the Counci Meetings and Agendas webpage, ordered by most recent meeting dates, two working days in advance of meetings. Printed agendas are also available for inspection on request at Otago Regional Council public offices, and on the day of meetings at the meeting venue.			
Measure	Target	Result	
Conduct meetings in accordance with Standing Orders and the Local Government Official Information and Meetings Act (LGOIMA) 1987.	All meetings		
Comment on target: This year there were 17 Council meetings, 26 Committee meetings.	etings and 4 Subcommittee meeting; a	ll were held in	

This year there were 17 Council meetings, 26 Committee meetings and 4 Subcommittee meeting; all were held in accordance with Standing Orders and LGOIMA. There were also 39 workshops, four Mana to Mana meetings. Council meetings were held in Dunedin, Cromwell, Oamaru and Queenstown and regional visits were undertaken in conjunction with the away council meetings, and in South Otago.

Service Statement: Council has clearly articulated polic decision-making by the community	y, purpose and activity to encourage parti	cipation in
Measure	Targets	Result
Council's Long-term Plan, Annual Plans and Annual Reports are fit for purpose and accessible.	All Local Government Act statutory planning requirements and financial reporting standards are met	

Comment on target:

During the financial year Council completed its Long-term Plan 2021-31 (LTP) and Annual Report 2019-20 to the requirements of the Local Government Act 2002. Both processes resulted in an unqualified external audit opinion. Community feedback was invited on the proposed LTP via a consultation document and detailed supplementary information. The process was extensively advertised, and plan information provided on Council's website. Council made final decisions about the LTP based on the feedback from the 560 submissions.

Measure	Targets	Result
Hosting Mayoral Forum secretariat to coordinate	Four meetings per year	
Triennial agreement between Otago Territorial Local		
Authority mayors and ORC chair		

In-person Mayoral Forums were held in July, September, December, February and June. Ongoing work programme has included COVID-19 recovery, Three Waters, solid waste, and contribution to the Otago Regional Economic Development (ORED) group and iwi partnerships across Otago. Progress is being made on building cooperation across the region on climate change and Resource Management system reform, alongside existing priorities.

TELLING THE PERFORMANCE STORY

Governance and Democracy:

The 2020-21 year started with a change in leadership, following an extraordinary Council meeting to remove the Chair and appoint a new Chair. Councillor Andrew Noone was elected as the Chair on 8 July 2020 and led a review of the committee structure for the council. The new committee structure was adopted on 26 August 2020, and included two new committees including a Data and Information Committee and an Implementation Committee. This resulted in 0.5 FTE (unbudgeted) being approved for the team to support the work.

Council made it a priority to hold meetings in the regions. Council meetings, and associated field visits took place in South Otago (field visit only), Cromwell, Oamaru and Queenstown. Holding council meetings around the region did not result in an increase in attendees however, perhaps due to council meetings being livestreamed and therefore available to everyone.

The year saw a sustained pace of governance work to support key Otago Regional Council priorities. The Regional Policy Statement, Strategic Directions, and Long-term Plan required a lot of engagement from governors, in addition to furthering a number of other work priorities across the organisation. With the establishment of the Data and Information Committee, a significant amount of "information" has also come to governors for consideration and noting. This has contributed to building engagement between staff and governors.

At the request of the new Chair, governors have also undertaken a series of professional development opportunities over the year which has included Chairs Training and bringing a selection of resource management specialists in to speak with councillors.

Mana to Mana, the ropu of councillors and Otago rūnaka chairs has met regularly throughout the year and focussed on strengthening our partnership with iwi at a governance level to support the huge amount of work taking place at a staff level across the organisation. Refreshed terms of reference for the group were agreed and are due to be signed by all parties in September 2021, as a signal of commitment to the partnership.

Public awareness:

We continue to work with the wider organisation to enable timely public access to information, and to facilitate two-way conversations via community consultation and engagement. We have focused on enhancing our strategic framework for communications and engagement during the period.

- Key 'one-off' communications have included: the launch of Bee Card, community consultations on the Long-term Plan, Regional Public Transport and Land Transport Plans, Manuherekia flow management scenarios, and the setting of freshwater visions.
- Initiatives included the launch of a new section of the website that allows ratepayers to look up the
 detail of current or estimated future rates by address and the launch of a popular new Orbus enewsletter.

Otago Regional Council responded to 351 media enquiries and issued 96 media advisories/releases/statements during the 2020-21 financial year.

Response to external proposals:

As well as the typical smaller resource consent applications received, Otago Regional Council has submitted on two significant consent applications this year. Staff have prepared submissions on Variation 2 to the Dunedin City 2GP, as well as the above-mentioned consent applications and have submitted on a large number of consents across Otago, for subdivisions and/or land uses that are inconsistent with the partially operative RPS 2019. In addition, staff have continued to have significant involvement in appeals on the Queenstown Lakes District Plan review and the Dunedin City Second Generation Plan.

Due to the nature of this work technical support is often required for land use consents that Otago Regional Council engages in. Staff from across the organisation are involved in this work including experts from hazards, consents, legal, science and policy teams.

The unanticipated scale and volume of work in this activity this year and the appeals on the Queenstown and Dunedin City plans resulted in a budget overspend.

COMMUNITY OUTCOMES

Our work in Governance and Community Engagement contributes to the following Community Outcomes:



A healthy environment

A place where people can enjoy their environment safely, productively and respectfully



A connected community

Service delivery that puts the community first and ensures that the operations are customer driven, efficient and fit-forpurpose



An engaged and proud community

Communities empowered to be the champions and custodians of their environment in Otago



A strong economy

A region that prioritises sustainability as an economic measure whilst being attractive to industry



A future-proof region

A region that is prepared for the future environmental challenges and that retains the characteristics that make Otago a great place for everyone



Regional Planning and Strategy

Our regional plans set out objectives, policies and rules for the sustainable use of natural and physical resources in Otago, including water, land, air, and the coast. We also increasingly need organisational and functional strategies and plans to support regional regulation and implementation, promote regional wellbeing and build community capacity and resilience.

Establishing and maintaining a robust, integrated, and consistent environmental planning framework is the overarching goal. A Regional Policy Statement (RPS) sets the direction for future management of natural and physical resources. Otago Regional Council's RPS is the foundation for the development of our regional and district plans. The RPS was under review during this reporting period with a programmed completion date of June 2021 (financial year end). The regional planning framework supports the management of Otago's freshwater and land resource and is Council's top priority. Our approach to planning and consenting regarding freshwater changed and we accelerated our work programme over the 2020-21 year. This includes working on the priority catchments Arrow, Cardrona and Manuherekia rivers ahead of notifying the LWRP in 2023.

Looking after our region's natural and physical resources includes managing urban development. Urban development is an important emerging issue for Otago, as the number of people choosing to live in Queenstown and Central Otago continues to grow.

There are four activities that make up our significant activity, Regional Planning and Strategy:

- Planning Freshwater and Land
- o Planning Air, Water, Coast, Regional Policy Statement
- Urban Development Strategy
- Strategy

PERFORMANCE AGAINST LEVELS OF SERVICE TARGETS

Service Statement: Establish and maintain a robust, integrated framework	d and consistent environmental planning	;
Measure	Target	Result
Complete review of existing Regional Policy Statement (RPS) and notify the new one.	Ministerial target: November 2020. (Extended by the Minister to June 2021)	
Comment on target: The RPS was approved for notification on 16 June and notified Environment's recommendations.	d on 26 June 2021, in line with the Mini	ster for the
Measure	Target	Result
Deliver against the Land and Freshwater programme as agreed with the Minister for the Environment to implement the National Policy Statement for Freshwater Management.	Report to Committee on progress against work programme (adopted November 2019)	

Comment on target:

The Land and Freshwater planning programme has been progressing. A report was presented to Council in October 2020 and in March 2021 and an update provided to the Minister. The Land and Freshwater programme as agreed with the Minister includes work across Council activities in areas such as planning, science, environmental implementation, and regulatory work. In 2020-21 the plan changes were largely completed, the RPS was notified, and we are on track to deliver on the Land and Water Regional Plan. The Arrow and Cardrona water quantity limits process has been finalised, however the Manuherekia work and the FMU programme are behind schedule; but while there is a delivery risk the expectation remains that it will be be delivered by December 2023. Work has commenced in the Upper Lakes rohe and the Catlins FMU, and preparatory work has commenced in the Taieri FMU and Dunedin and Coast FMU.

Measure	Target	Result
Provide region-wide direction on urban development in conjunction with the Territorial Local Authorities.	Report to Committee on the preparation of an urban work programme	
Comment on target:		
A report for options to develop an urban work programme	was approved by Council in September 2	2020. Provisio
A report for options to develop an urban work programme to implement the approved option was included in the LTP completing the programme for future implementation.		

TELLING THE PERFORMANCE STORY

Regional Policy Statement:

The RPS, which was notified in June, identifies the significant resource management issues for Otago and provides high-level guidance by way of policies and objectives. It also helps to explain how national direction on resource management will be applied in the Otago context and provides direction on how to balance potentially conflicting requirements.

Notification of the new RPS follows Minister for the Environment Hon. David Parker's recommendation made in 2019, after a review into Council's freshwater management planning regime. Council understands that this RPS is the first nationally to be notified since the National Policy Statement for Freshwater Management 2020 was gazetted, with its requirement to give effect to Te Mana O Te Wai, and to include freshwater visions for each Freshwater Management Unit. It is also the first RPS to be developed under the new National Planning Standards. The proposed 2021 RPS will be critical in reviewing our regional plans and the development of our new regional plans over the next few years, starting with the Land and Water Regional Plan which is intended to be notified in 2023.

Irrespective of the requirement of the Minister, all RPS's were required to be amended to give effect to the National Planning Standards by 2022, so this work was necessary for a variety of reasons.

A considerable amount of staff time and consultant support was required to achieve the completion of the review of the RPS in a tight timeframe. In addition, new NPS-FM requirements introduced in August 2020 required additional processes and additional community consultation which was both unplanned and unbudgeted. For more information on the RPS visit the ORC website.

Planning - Freshwater and Land:

There has been a considerable amount of staff time, and legal counsel time, associated with Plan Changes 7 and 8 to the Regional Plan: Water, and Plan Change 1 to the Regional Plan: Waste. All these plan changes responded to the Ministerial review undertaken in 2019. The plan changes were called in and Council is responsible for the full costs of these processes. These Environment Court cost were unbudgeted and the duration of the hearing on Plan Change 7 was unexpected.

Planning - Air, Waste, Coast:

The review of the Regional Plan: Air was reprioritised and is now scheduled to commence in Year 2 of the Long-term Plan 2021-31. The Waste Plan review was completed in late 2020 and is being used to inform the Land and Water Regional Plan development.

Urban Development Strategy:

The urban team have been supporting the RPS review, in particular Queenstown Lakes District Council, through their Future Development Strategy, which has pivoted to be a recovery strategy. Work to understand rezoning in the Dunedin City area is underway and support for Waitaki District Council on an urban focused growth strategy has also been occurring.

The assessment of highly productive land has not been undertaken at this stage. That work was predicated on the National Policy Statement for Highly Productive Land being gazetted in the financial year however it has not yet been released by Government. Until this NPS is gazetted, this work will not be able to be finalised.

Otago Regional Council initiated Quarterly Monitoring Reports, as required by the National Policy Statement on Urban Development 2020 (NPSUD). The initial report was presented to Council's Data & Information committee in March and the second in June.

Strategy:

Council developed Strategic Directions this year to document its vision, mission and inform development of the Long-term Plan (LTP). This vision for Otago was reflected into the LTP as community outcomes and significant activities. An environment scan undertaken for Strategic Directions also provided the basis for the non-financial assumptions underpinning the LTP.

Support was provided across a range of Council areas and activites to implement Strategic Directions. Some important contributions included:

- assessment of social and economic impacts of the Regional Policy Statement and Land and Water Regional Plan (Manuherekia FMU; water security policy options);
- science team operational planning;
- refresh of Council's communications and engagement strategy;
- draft policy for Freshwater Action Planning, which provided a framework for planning and a methodology for prioritising catchment action,

Council engaged with Southland and other Territorial Authorities to share information and intelligence about Resource Management Act reform and its implications for regional and district councils.

COMMUNITY OUTCOMES

Our work in Regional Planning contributes to the following Community Outcomes:



A healthy environment

A place where people can enjoy their environment safely, productively and respectfully



A connected community

Service delivery that puts the community first and ensures that the operations are customer driven, efficient and fit-forpurpose



An engaged and proud community

Communities empowered to be the champions and custodians of their environment in Otago



A strong economy

A region that prioritises sustainability as an economic measure whilst being attractive to industry



A future-proof region

A region that is prepared for the future environmental challenges and that retains the characteristics that make Otago a great place for everyone

Regulatory

Professional service and action supporting the sustainable management of Otago's natural resource



Consenting, monitoring, investigations, and enforcement

As a regulatory authority we provide services to ensure that activities in Otago are consistent with both national and regional rules.

Our functions include processing and monitoring consents, investigating activities that don't comply with the rules, and oversight of navigational safety on our waterways.

Regulation is not the only way to get results. We collaborate with Otago communities in education and awareness campaigns to increase the community's knowledge and understanding of environmental matters. Working together, we can achieve good outcomes that maintain and improve our environment.

There are five activities that make up our significant activity, Consenting, Monitoring, Investigations and Enforcement:

- Consent processing
- o Compliance monitoring
- o Incident response, investigation, and enforcement
- o Contaminated sites
- o Harbours and waterway management

PERFORMANCE AGAINST LEVELS OF SERVICE TARGETS

Service statement: Deliver consenting processes efficiently and effectively under the Resource Management Act 1991 to enable the lawful use of natural and physical resources		
Measure	Target	Result
Percentage of resource consent applications processed within Resource Management Act 1991 legislative timeframes.	100%	

Comment on target:

Whilst this is an aspirational target, it has been achieved in a very busy year. 100% of applications have been processed within timeframes. An average of 48 applications for resource consents were received per month, an increase from 37 per month the previous year. This increase has been driven by deemed and water permits expiring in 2021 as well as new consent requirements relating to the new National Environmental Standard for Freshwater and Plan Change 8 to the Regional Plan Water. The number of applications in the system rose from 269 at the start of the financial year to 370 at the end of the year, demonstrating the increased workload for the consenting team.

Service statement: Administering and assessing perforn holders	nance monitoring data provided by conse	ent
Measure	Target	Result
Percentage of performance monitoring returns received this year that will be assessed for compliance with consent conditions and rules within the year.	85%	

Comment on target:

This year Otago Regional Council received 6,403 performance monitoring returns and assessed 3,402 (53.1%) by 30 June. In addition, we processed 2,131 performance monitoring returns which had been carried over from the previous year. Although we did not achieve our target of 85%, our processing rates have increased; the total number graded for compliance in 2020-21 was 5,533 compared to 5,012 in 2019-20.

Service statement: Acting on non-compliances identified monitoring returns	through consent audit or performance	
Measure	Target	Result
Percentage of significant non-compliance found that has been followed up by staff.	100%	

Comment on target:

There were 3,291 non-compliances identified through performance monitoring and audits. Of those 2,296 were low risk, 653 were moderate and 342 were categorised as significant.

Of the 342 significant non-compliances, 57 relate to on-site audits conducted by compliance staff and the others were identified though performance monitoring. In all cases, consent holders were notified of their breach and the action they needed to take to correct it. There have been 56 separate enforcement actions recorded this year.

Service Statement: Investigations and response to notifications of non-compliance and incidents		
Measure	Target	Result
Maintain 24-hour/7 day a week response for environmental incidents.	100%	

Comment on target:

The Pollution Hotline was staffed 24hours a day/7days a week and online pollution reporting was available and checked during business hours. In total the Council received 1,913 complaints. The categories which received calls to the pollution hotline were:

Outdoor burning: 386Water pollution: 372Odour: 254

Domestic chimneys: 172All other categories: 729

Measure	Targets	Result
Facilitate/carry out appropriate response training for staff and contractors.	Hold at least one pollution incident response training exercise for each of the following: desktop exercise a field exercise for pollution incident response an equipment training day Hold at least one marine oil spill incident response for each of	

	the following:	
--	----------------	--

Comment on targets:

<u>Target 1</u>: Pollution incident response training sessions were held throughout the 2020-21 year, including regular FIDOL (Frequency, Intensity, Duration, Offensiveness and Location) survey and water sampling training.

<u>Target 2:</u> An oil spill training exercise was undertaken in December 2020 and a full field exercise for marine oil spill incident response was held at MacAndrew Bay in April 2021. The Harbourmaster and Deputy Harbourmaster completed the Senior Regional Responder course with Maritime New Zealand.

Service Statement: Enable safe use and navigation for all users of Otago harbour. Take appropriate action in response to notifications of non-compliance and incidents			
Measure	Target	Result	
Major incidents on Otago's harbours and waterways will be responded to promptly and appropriately.	Average response time after notification is no more than one hour for Otago Harbour and within four hours for other locations		
	Major incidents and Harbourmaster's response will be reported to council quarterly		

Target 1: All notified incidents were responded to within the target timeframes.

<u>Target 2:</u> Major incidents were reported in the Regulatory group's quarterly reports to Committee and included, Trans Spring large commercial vessel (loss of propulsion in March) and Taieri mouth bar recreational incident (Fatality in April).

TELLING THE PERFORMANCE STORY

Consent processing:

2020-21 has been a busy year with a significant increase in both the consent applications received and the volume processed. Decisions were issued on 435 consents, up from 317 in the previous year. This increase has largely been driven by the process of replacing deemed and water permits which expire in 2021, as well as new consents required under the National Environment Standard for Freshwater (NES-FW) and Plan Change 8 to the Regional Plan Water. It is anticipated that workloads will continue to increase in the 2021-22 period due to changes at the national and regional level introducing more consent requirements and applications to replace existing permits.

In addition to consent processing, work over the year has included:

- Internal process improvements aimed to increase efficiency and decrease processing costs
- Increased information on the consent process being available for the public to access on the website.
- Preparing for, providing feedback on, and implementing plan changes such as Plan Change 7 and 8 to the Water Plan and Plan Change 1 to the Waste Plan ('Omnibus')
- Implementing the Action Plan for Healthy Waterways
- Training and supporting new staff that were recruited in this period

The Consents team also carries out the processing of approvals under the Flood Management Bylaw, applications for Building Consent under the Building Act and provides advice and information to the public and other teams about consent requirements. By the end of the reporting period the Building Consent function had been transferred to Environment Canterbury.

This year a significant portion of time was spent speaking to the community about the Action Plan for Healthy Water, including at catchment and community group meetings. This work was undertaken in parallel with consent processing.

Compliance monitoring:

The Compliance Monitoring team completed 605 on-site consent audits this year. In addition to consents compliance monitoring, monitoring of permitted activities included:

- 479 dairy inspections as part of the 2020/21 Dairy Inspection Compliance Project
- 38 forestry inspections and review of 174 forestry management plans for compliance with the National Environment Standard for Plantation Forestry

All non-compliances identified through audits have been followed up by staff and either appropriate action has been taken, or investigations are continuing.

Response, investigation, and enforcement:

Incident response staff continue to provide a high level of service on the Pollution Hotline. Calls have remained high with 1,913 complaints received, relating to 1,268 incidents. All the incidents were responded to, with responses ranging from phone calls to desktop assessments and on-site investigations. Two prosecutions were completed this year.

Contaminated sites:

Otago Regional Council maintains a HAIL database (Hazardous Activities and Industries List), of properties where information is held regarding current or past land uses that have the potential to contaminate land. In the year, 257 complaints and enquiries were responded to, 126 HAIL sites were registered (57 new sites) or updated, and 54 audits of contaminated sites were completed.

Harbours and water management:

We are responsible for the regulation of ports, harbours, waters and maritime-related activity in Otago under the Maritime Transport Act. In some districts this responsibility is delegated to other councils who are responsible for the waters in their patch, like Queenstown Lakes District Council. Achievements in 2020-21 included:

- Maritime delegation for Lake Dunstan was transferred to Otago Regional Council as of September 2020. ORC and CODC navigational bylaws were merged and finalised.
- Navigation aids and signage across Otago's waters continued to be up-graded and replaced including in Otago Harbour and Lake Dunstan.
- Port and Harbour Marine Safety Code compliance external review was undertaken in May 2021. This
 is a joint review with Port Otago and the panel found the safety management systems fully compliant
 with the code requirements.
- Education and engagement activities included time on the water and involvement in safety campaigns such as the national 'No Excuses' campaign and the 'Old for New' Coastguard lifejacket campaign.

COMMUNITY OUTCOMES

Our work in Consenting, Monitoring, Investigations, and Enforcement contributes to the following Community Outcomes:











A healthy environment

A place where people can enjoy their environment safely, productively and respectfully

A connected community

Service delivery that puts the community first and ensures that the operations are customer driven, efficient and fit-forpurpose

An engaged and proud community

Communities empowered to be the champions and custodians of their environment in Otago

Flood Protection and River Management

Infrastructure to protect our communities and environment



Flood and drainage schemes

Large, developed areas of Otago are low-lying river flats that are often close to sea-level.

This means that protecting people's wellbeing and livelihoods from flooding is a vital aspect of our work, as is maintaining and improving use of productive land through drainage and control of groundwater levels.

Council owns and manages three flood protection schemes, three drainage schemes and one combined flood protection and drainage scheme. We also own but commission external management for parts of the Lower Waitaki River Control Scheme.

The majority of the schemes were initially built to provide protection to local communities and agriculture on the adjacent floodplains. Some of these floodplains such as the Taieri are below sea level. The management of these schemes provides benefits including access to key transport infrastructure such as Dunedin Airport and State Highways, and protection of critical lifeline networks such as electricity substations. The schemes are essential to managing risks to communities associated with natural hazards, empowering economic prosperity and contributing to community resilience and well-being.

Sea-level rise predicted over the next 30 years may increase flooding and drainage risks. To prepare, we're investigating these risks to determine future service and infrastructure needs.

Increasingly, we're seeking to collaborate with communities as we do this work.

There are nine activities that make up our significant activity, flood protection and drainage schemes:

- Alexandra flood protection
- Leith flood protection
- Lower Clutha flood and drainage
- Lower Taieri flood protection
- West Taieri drainage 0
- 0 East Taieri drainage
- 0 Tokomairiro drainage
- Shotover River delta
- Designations and bylaws

PERFORMANCE AGAINST LEVELS OF SERVICE TARGETS

Service Statement: Manage flood risk to people and property. Maintain, repair and renew drainage assets to maintain and improve the productive capacity of land Measure Result Performance against defined standards of the flood protection schemes and primary scheme assets Flood protection, control works, and assets are reported by 30 June 2021. maintained, repaired and renewed in line with the Infrastructure Strategy and defined standards set out in Planned renewal works completed on programme and budget, and progress reported quarterly. the operations and maintenance manuals for each scheme and primary assets. Planned maintenance works completed on programme and budget, and progress reported quarterly.

38

Complete review including recommendations on the performance of the Lower Taieri River and primary tributaries.	
The Shotover River delta is managed to ensure the surface profile of the river is consistent with the target profile for the delta	

Comment on targets:

<u>Target 1:</u> All flood protection schemes have been operating to their expected levels of service. The Taieri Flood Protection Scheme experienced a moderate flood in January, this resulted in the Otakia floodbank, and the Lower Taieri Riverbank requiring analysis, scoping and repair. Performance against defined standards will be included in the Annual Report for the Scheme; the report covers the financial year and is expected to be completed in September.

<u>Target 2:</u> Several of the planned flood scheme renewal works were completed on time and within budget; Renewal works completed include the Mill Creek Pump Station embankment repairs and Waipori Power factor correction and acquisition of an additional pump to supplement during events. Other renewal works are in progress but not completed. Reports summarising key achievements and activities for quarters 1-3 have been completed.

<u>Target 3:</u> Although the majority of planned flood scheme maintenance works were completed on time and within budget, weather and resources have delayed some maintenance activities which are ongoing. Key maintenance activities and response have occurred for scheme functionality. Reports summarising key achievements and activities for quarters 1-3 have been completed.

Target 4: The Taieri scheme review was tendered and awarded to a consultant. The project was launched in June 2021 and work will commence in the new financial year. The scheme review was not completed as originally planned due to detailed scoping and consideration of the program being aligned with the new Long-term Plan to allow reasonable community engagement and council consideration. This has been set out in the Infrastructure Strategy, which also indicates that future programs of work will require the information from the scheme review to inform decision making.

Target 5: The Shotover River delta management included monitoring and inspections.

	Measure	Targets	Result
	Drainage assets are maintained and renewed in line with defined standards set out in the operations and maintenance manuals for each asset.	Performance against defined standards of the drainage schemes and primary scheme assets reported by 30 June 2021.	
		Planned renewal works completed on programme and budget, and progress reported quarterly.	
		Planned maintenance works completed on programme and budget, and progress reported quarterly.	
- 1			

Comment on targets:

<u>Target 1</u>: Drainage schemes have been operating at the expected levels of service. Performance against defined standards will be included in the Annual Report for the Scheme; the report covers the financial year and is expected to be completed in September 2021. Due to the report including performance up to 30 June 2021 it was unable to be completed before 30 June 2021.

<u>Target 2:</u> The majority of planned drainage scheme renewal works were completed on time and within budget; three planned pump renewals on the Taieri scheme have been completed with a fourth deferred until spring, one pump on the Lower Clutha scheme was renewed as planned. Reports summarising key achievements and activities for quarters 1-3 have been completed.

<u>Target 3:</u> Most of the planned drainage scheme maintenance works were completed on time and within budget; the annual drain cleaning programme was completed in Lower Clutha, Tokomairiro, and Lower Taieri schemes. The programme for the Taieri scheme was not fully completed with remaining work now scheduled for September 2021. Reports summarising key achievements and activities for quarters 1-3 have been completed.

TELLING THE PERFORMANCE STORY

Overview of delivery and scheme performance

Planned flood protection and drainage maintenance work has progressed however the planned capital programme was not fully delivered due to the January 2021 flood event and the reprioritisation of resource to the Climate Resilience programme.

Staffing levels have increased during the year and the team is expected to reach full capacity in 2021-22. The COVID-19 event has deferred work programs which have added pressure to Engineering's planned capital and maintenance projects. The lockdown in 2019-20 pushed out timeframes on many projects, making them too close to the higher-risk winter period to conduct, which has carried the delay throughout year.

Taieri scheme review

Initial scoping assessments revealed the review would be larger than initially anticipated and the project has now been included in years 1 and 2 of the Long-term Plan 2021-31. The Taieri scheme performance review was scoped and procured in 2020-21. The contract was awarded to the successful consultant, Tonkin & Taylor who will commence the review in 2021-22. The review has several phases, of which the first phase of scoping and assessment of scheme performance is expected in 2021-22. The project was launched in June 2021.

Climate Resilience Programme

Council entered agreement with MBIE in November 2020 to receive a funding grant totalling \$5.44M across four projects. The funding under this agreement is received as works are completed. Three projects were current renewal projects, and one project was part of the Clutha flood repair. The Climate Resilience programme is well underway with a launch for both Balclutha projects and Taieri projects held in March 2021.

Clutha flood repair

The February 2020 flood in the Lower Clutha caused significant damage over multiple sites. The design, scoping and procurement processes enabling the completion of the majority of the sites has been achieved within planned time and budget allocated from Council.

Capital projects

A number of planned capital projects were not-delivered due to a combination of under resourcing and additional unplanned flood recovery works and the climate resilience program. The capital works that were not delivered were predominantly the scoping and assessment of renewals. The deferral of these capital works is not considered critically detrimental to scheme performance. Further community consultation is required on some areas of capital renewal allocation, across the schemes. The capital works will be carried into the 2021-22 planning.

COMMUNITY OUTCOMES

Our work in Flood and Drainage Schemes contributes to the following Community Outcomes:











A healthy environment

A place where people can enjoy their environment safely, productively and respectfully

A connected community

Service delivery that puts the community first and ensures that the operations are customer driven, efficient and fit-forpurpose

A strong economy

A region that prioritises sustainability as an economic measure whilst being attractive to industry

A future-proof region

A region that is prepared for the future environmental challenges and that retains the characteristics that make Otago a great place for everyone

Rivers and Waterway Management

Looking after our rivers and waterways sustainably is more than simply managing the risk of floods.

It's also about meeting community expectations for the safe, enjoyable, and respectful use of rivers and streams.

Some of Otago's major rivers have a morphology and riparian management strategies. These set out the community's river values, river management objectives-including maintaining river form and riparian margins—and the roles of ORC, iwi, landholders, and stakeholders.

Working together with the community, our goal is to prepare for future environmental challenges and retain the characteristics or our rivers and waterways that make Otago a great place for everyone.

There are nine activities that make up our significant activity, flood protection and drainage schemes:

- Dunedin rivers and waterways
- Clutha rivers and waterways 0
- Central Otago rivers and waterways
- Wakatipu rivers and waterways
- Wanaka rivers and waterways
- Waitaki rivers and waterways
- Lower Waitaki river control scheme (Environment Canterbury)
- Non-scheme management

PERFORMANCE AGAINST LEVELS OF SERVICE TARGETS

Service Statement: Achieve a balance between maintaining channel capacity, channel stability and environmental outcomes in scheduled rivers and waterways Measure Result Report annual status of scheduled rivers Investigate all reported blockages and obstructions along and waterways by 30 June. scheduled rivers and waterways and determine appropriate 100% of investigations have action action within 20 working days. determined within 20 days. Comment on targets: Target 1: Notifications under Global consent and response to blockages and obstructions are summarised in the Quarterly and Annual reports; the annual report covers the financial year and is expected to be completed in September. Target 2: All reported blockages and obstructions in scheduled rivers and waterways, including flood blockages, were assessed, and attended to within 20 days.

TELLING THE PERFORMANCE STORY:

The Engineering team has responded to all public enquiries relating to river maintenance and/or obstructions and coordinated timely removal and maintenance of river channels in 2020-21.

The Albert Town flood damage repair was completed on time under budget approved by Council to undertake the flood damage repairs. This is a significant achievement as this area of the river has challenges with meeting requirements of the community and outstanding natural landscape status.

Response to January flooding event was well undertaken across Otago. The main areas that experienced damage were Middlemarch and parts of Central Otago. Otago Regional Council worked extensively with the Middlemarch community with increased waterway management and communications. Work is being undertaken with the community on what options may be available for future flooding mitigation.

River management activities were mostly achieved across Otago. Some catchments have had delays in planned vegetation management due to resources, weather events and access to these areas. These works are prioritised for 2021-22.

COMMUNITY OUTCOMES

Our work in River and Waterway Management contributes to the following Community Outcomes:









A healthy environment

A place where people can enjoy their environment safely, productively and respectfully

A connected community

Service delivery that puts the community first and ensures that the operations are customer driven, efficient and fit-forpurpose

A strong economy

A region that prioritises sustainability as an economic measure whilst being attractive to industry

A future-proof region

A region that is prepared for the future environmental challenges and that retains the characteristics that make Otago a great place for everyone

Safety and Hazards

Professional services, planning and action to protect our communities and environment



Emergency Management

Maintaining and improving our communities' resilience to emergencies is the fundamental reason for ORC's work in emergency management.

Together with territorial authorities, we have responsibilities under the Civil Defence Emergency Management Act 2002 to ensure Otago's exposure to hazards is reduced, we are prepared to respond to emergencies, and we can recover effectively from them.

In our service delivery, we put the community first and manage operations that are geared to their needs, efficient and fit-for-purpose. We provide Civil Defence and Emergency Management (CDEM) programmes across the region centred on the national CDEM priorities of reduction, readiness, response, and recovery.

There is one activity that makes up our significant activity, Emergency Management:

o Emergency Management

PERFORMANCE AGAINST LEVELS OF SERVICE TARGETS

Service Statement: Provide a region-wide coordinated response in the event of civil defence emergency to reduce the impacts on people Measure Target Result At least one function manager trained in each of the six Coordinator ORC has suitably trained staff available to respond for any Incident Management Systems activation of the Group Emergency Coordination Centre at the direction of the group controller in response to a civil defence (CIMS) areas at all times Group CDEM controller or alternate event or emergency. controller is available Comment on targets: Target 1: There is coverage of at least two trained staff (as function lead) per CIMS function. Additional D4H and Coordinated Incident Management System (CIMS4) training has been undertaken with ECC personnel. Target 2: Otago Regional Council has staff available to respond and Otago has seven CDEM group controllers which ensures a group controller or alternate is always available. Measure Result Target CDEM is available to respond appropriately to foreseeable and Duty officer is on call 24 hours, 7 days sudden onset events. a week, 365 days a year Comment on target: The CDEM duty phone remains in operation with a CDEM staff member available at all times.

Service statement: Prepare and implement robust integrated suite of issue focused and community-based plans and strategies			
Measure	Target	Result	
An operative Group CDEM Plan is reviewed within statutory timeframes and fully implemented.	Achieved		
Comment on target: The Group Plan is fully implemented and due for review in 2021-22.			
Measure	Target	Result	

Full suite of community plans across the region is in place and remains under continuous review.	Status and progress on the plans are reported to the Co-ordinating	
	Executive Group and Council	
Comment on target:		
A full suite of community response plans have been develope	d. These vary depending on community	needs and
there is an ongoing review process, as the needs of the commu	nity are constantly changing.	
Status and progress on the community plans was not reported	•	r a report is
scheduled to be presented to Council and CEG in the new finance	cial year.	
Measure	Target	Result
Region-wide issues plans in place and reviewed according to	Status and progress on the agreed	
each plan. Status and progress reported to the CEG and Council	issues plans are reported to the	
on the following:	Coordinating Executive Group (CEG)	
Regional Dam Failure Plan	and Council	
Regional Animal Welfare Plan		
South Island Alpine Fault Response Plan		
Coastal Tsunami Plan		

Comment on target:

Region-wide issues plans are in place and have been reviewed regularly. They encompass:

- Priority dams have plans in place. Larger district dams are encompassed in the respective community response plan,
- The Regional Animal Emergency Plan is in place and any further development is the responsibility of the Ministry of Primary Industry.
- The Alpine Fault magnitude 8 (AF8) implementation plan is incorporated into group work plans and actions plans are being completed,
- The Coastal Tsunami Plan has been produced and circulated,
- The Group Recovery Plan will be updated as support for local recovery planning increases

Status and progress on the issues plans was not reported to CEG and Council in 2020-21, however a report on CDEM activity is scheduled to be presented to Council in the new financial year.

TELLING THE PERFORMANCE STORY

The CDEM team have been actively engaged with COVID resurgence efforts workshopping and planning for likely scenarios with Local and Central Government Stakeholders.

The Air Operations Plan covers how we would manage valuable air assets in a maximum credible event such as alpine fault. Partnering with Fire and Emergency NZ we have adopted industry best practice in approaching this ultimately signing an MOU with Fire and Emergency to enlist their expertise when managing such an event.

Otago Gets Ready is a cloud-based platform that allows communities to engage directly with us allowing them to record any particular skills, needs or resources they may have whilst also subscribing for email and text alerts from us. Initially as a pilot in Central Otago this has now been rolled out through the entire region.

2020-21 has seen a significant investment into building the training and capability of staff within our Operations and Coordination Centres. With 498 staff trained to their respective operable levels we are sitting at 157% of the operational capacity accepted by CEG.

Although no formal response was required from June 2021 flood events CDEM staff were deployed to assist with CDEM efforts in Canterbury.

COMMUNITY OUTCOMES

Our work in Emergency Management contributes to the following Community Outcomes:











A connected community

Service delivery that puts the community first and ensures that the operations are customer driven, efficient and fit-forpurpose

An engaged and proud community

Communities empowered to be the champions and custodians of their environment in Otago

A strong economy

A region that prioritises sustainability as an economic measure whilst being attractive to industry

A future-proof region

A region that is prepared for the future environmental challenges and that retains the characteristics that make Otago a great place for everyone

Natural hazards and climate change adaptation

We identify, monitor, and investigate natural hazards to support the safety and resilience of our communities.

Under the Resource Management Act, we're required to investigate and provide information on natural hazards in Otago. We assess their scale and significance and through collaborative initiatives, assist territorial authorities and communities with managing natural hazard risks in their areas. The information obtained is published in the Otago Natural Hazards database, which is maintained by Council.

Our work includes monitoring rainfall, river, and lake levels, and flow forecasting to inform the response to flood.

We're working to understand more about the future impacts of climate change on natural hazards so that we can work with territorial authorities and communities to prepare and adapt.

There are three activities that make up our significant activity, natural hazards and climate change adaptation:

- Natural hazards
- Flood and low flow risk management
- Climate change adaptation

PERFORMANCE AGAINST LEVELS OF SERVICE TARGETS

Service Statement: Investigate and respond to priority natural hazard events				
Measure	Target	Result		
Natural hazard events and consequences are properly and timely reported on so that appropriate measures to reduce risk are taken.	All priority natural hazards events are investigated and reported			
Comment on target: A heavy rainfall event affected the region in early January 2021. Post event observations and data, such				

A heavy rainfall event affected the region in early January 2021. Post event observations and data, such as river cross sections were collected. The flooding in Middlemarch was investigated and public meetings to report on the event occurred in February and June.

Service statement: Delivering information to the community and decision-makers about natural hazards				
Measure	Target	Result		
Natural hazard information is available to the public and to communities via an effective web-based Otago Natural Hazards Database.	Otago Natural Hazards Database is available 24 hours a day, 7 days a week			
Comment on target: Otago natural hazard database operated to agreed service levels and was publicly available 24hrs/7 days a week.				

Service statement: Provide timely warnings of potential flood events					
Measure Target					
Accurate and reliable rainfall, lake levels, and river flow information is provided to potentially affected groups and communities and is provided in an efficient and timely fashion.	All flood warnings that exceed trigger levels are published on Otago Regional Councils website when notified.				

Comment on target:

A 24-hour flood management and response system operated through-out the year. There were 60 instances in 2020-21 that a flood warning trigger was reached in the region. All the flood warnings were automatically published on the WaterInfo website.

Service statement: Assist communities to understand and adapt to the effects of climate change					
Measure Target R					
Establishment of a Climate Change Adaptation Programme.	Progress on programme development is reported to council by 30 June 2021				

Comment on target:

Supporting work for the establishment of a Climate Change Adaptation Programme in 2020-21 included collaboration with central government, strengthening ties with district and city Councils and the completion of the first Otago Climate Change Risk Assessment, which was presented to the Data and Information Committee in March. The risk assessment will provide the evidence base to support adaptation programmes and initiatives in the region. Reports on aspects of our Climate change work were presented to Council through-out the year, however a specific report on development of a Climate Change adaptation programme was not presented. Further development of a Climate Change Adaptation Programme is included in the Long-term Plan.

Measure	Target	Result
Complete assessments of current CO2 emissions in Otago, which can inform communities and decision makers.	Complete Otago region emissions footprint inventory and report to Council by 30 June	
	Complete ORC emissions footprint inventory and report to Council by 30 June	
	Complete feasibility study of lower emission public transport and report to council by 30 June	

Comment on targets:

<u>Target1:</u> Otago region Greenhouse Gas (GHG) emissions inventory was completed and a report presented to the Data and Information committee in June.

<u>Target 2:</u> The Otago Regional Council's GHG emissions inventory was completed and the full report presented to Council in November. The inventory tallied Council's total gross GHG output over the 12-month period at 578 tonnes, made up mostly from transport fuels, domestic air travel, and purchased electricity. The report also outlined a plan of recommended actions for reducing Council's carbon footprint.

<u>Target 3:</u> The feasibility study of lower emission public transport was not completed as Otago Regional Council is working with other councils looking at sector wide issues and options. The Council is participating in a regional council's Transport Special Interest Group (TSIG) project investigating decarbonising the public transport fleet. The results of this project will inform Otago Regional Council's feasibility study. Work on the project has included reviewing Auckland Transport's Low Emission Bus Roadmap, and the Ministry of Transport's 'Public Transport Operating Model (PTOM) Decarbonisation Option Development' paper. A submission to the Ministry of Transport from the TSIG is expected early in the new financial year.

TELLING THE PERFORMANCE STORY

Natural hazards:

The work programme for 2020-21 covered a wide range of natural hazards across the region and included technical support for the Waitaki District Council (WDC) district plan review, updating seismic information for Dunedin City (DCC)and Clutha Districts (CDC) as well as starting a programme of LiDAR data capture of Coastal Otago. The support to WDC included natural hazard information and communication support, as well as presenting at public meetings on the main natural hazards faced by the different communities of Moeraki, Kakanui, Oamaru, and the Waitaki plains.

Updated seismic info for DCC and CDC was presented to the Data and Information Committee in June and is available on the NHDB. This project is the last step of a programme of work, which started in 2016 and is aimed at better understanding the location and characteristics of faults in Otago.

Council started a three-year programme of LiDAR data capture work with three priority areas (Dunedin, Otago coast and Manuherekia catchment and surrounding). Capture of parts of priority area 1 (Dunedin and Mosgiel urban areas) was completed in June 2021 and further capture is planned for July/August 2021.

Flood and low flow risk management:

A 24-hour flood management and response system operated during the year. This financial year was marked by a significant heavy rainfall event that affected most parts of the region in January 2021. Timely forecasts, warnings and relevant weather, flow and water level information were provided to Civil Defence, district and city councils and to the public during the January heavy rainfall event and for smaller heavy rainfall events during the year. This information has also been used to inform decision around the preparedness and management of the flood protection schemes in the region. The commissioning by MetService of the first weather radar in Otago in December 2020 was a milestone to improve rainfall information available for a large part of the region and helped to inform the response to heavy rainfall events.

Climate change:

Otago climate change reports: Otago Regional Council received its first Otago Climate Change Risk Assessment at a meeting of the Data and Information Committee in March. The Risk Assessment is a milestone report on the impacts of climate change and its associated risks and opportunities for the region. The report is available on the ORC website.

All district and city councils in Otago were consulted, and sector leads and experts from Otago and beyond had input. Over 70 groups and specialists were invited to contribute to the Risk Assessment, such as the Department of Conservation, Heritage New Zealand, New Zealand Insurance Council, and the Otago Chamber of Commerce. The Risk Assessment was undertaken with input from Aukaha and Kā Rūnaka, and staff will continue to work with Rūnaka on a Kāi Tahu approach to climate change risk assessment.

The report provides a picture of the dramatic ways in which climate change is set to affect the Otago region over the coming decades. Climate change will exacerbate existing challenges and introduce new ones. The report will help guide actions within and beyond Otago Regional Council; it is filled with data and projections that will inform how we as a region adapt to the challenges and rise to the opportunities of climate change.

Otago region's first Greenhouse Gas (GHG) emissions inventory was also prepared this year, in collaboration with Otago's five city and district councils. The full report was presented to Data and Information committee in June. The GHG inventory, together with the Otago Climate Change Risk Assessment, will provide a good basis to develop a regional partnership approach to the current and future challenges of climate change.

Climate change adaptation programme:

The climate change adaptation programme in 2020-21 focussed on South Dunedin, the Clutha delta and the head of Lake Wakatipu. Milestones in the climate change programme included the completion of the first Otago Climate Change Risk Assessment, a regional Greenhouse Gas (GHG) emissions inventory and an inventory of the Council's organisational GHG emissions.

Collaboration with district and city councils on adaptation continued to strengthen during the financial year, particularly for South Dunedin and for the area at the head of Lake Wakatipu where notable progress has been made on gaining a better understanding of the physical environment and natural hazards and on community engagement on natural hazards and risks.

Collaboration with central government on climate change adaptation matters has continued, including participation in the Ministry for the Environment's work through workshops on the development of the National Adaptation Plan.

49

<u>Head of Lake Wakatipu:</u> significant progress on technical investigations, two major engagement session with the Community in December and April to present expected changes to the physical environment and discuss adaptation approaches. Approach adopted by Council in May. Council established specific communication channels for this project including a dedicated webpage and a monthly newsletter.

<u>South Dunedin</u>: Continuation of the technical work programme focusing on better understanding the physical environment and expected changes. Information on liquefaction was presented to Data and Information Committee in October 2020. Additional work to refine the understanding of groundwater and geology is underway, with drilling expected to be completed by August 2021. Otago Regional Council has been working with DCC to develop a joint work programme.

<u>Clutha delta:</u> A coastal hazard assessment was completed in June which will guide future adaptation planning for the area as well as informing Otago Regional Council's infrastructure management (flood protection and drainage scheme).

COMMUNITY OUTCOMES

Our work in Natural Hazards and Climate Change Adaptation contributes to the following Community Outcomes:











An engaged and proud community

Communities empowered to be the champions and custodians of their environment in Otago

A strong economy

A region that prioritises sustainability as an economic measure whilst being attractive to industry

A future-proof region

A region that is prepared for the future environmental challenges and that retains the characteristics that make Otago a great place for everyone

Transport

Planning, contract management and action to provide choice and support the regional economy



Transport Planning and Public Passenger Transport

We're responsible for implementing public transport services in Otago. Our aim is to provide efficient, reliable public transport services that meet community needs. Through contracted operators, we provide public passenger transport services in Dunedin and Queenstown.

We also provide a regionwide Total Mobility Scheme to assist eligible people with impairments, who are unable to use public transport because of their impairment.

We prepare a Regional Land Transport Plan in collaboration with Environment Southland and a Regional Public Transport Plan.

There are three activities that make up our significant activity, Transport:

- Regional Land Transport Plan (RLTP)
- Public transport
- Stock truck effluent disposal

PERFORMANCE AGAINST LEVELS OF SERVICE TARGETS

Service Statement: To provide efficient and reliable public transport services that meet community needs				
Measure Target				
Reliability of service – at least 95% of monitored services leave the terminus on time* (as defined by NZTA).	Average of at least 95% per month			

Comment on target:

Transport have been trialling a reliability report using real-time tracking software in in Dunedin from March 2021 and in Queenstown from 2019. The real-time tracking has provided a higher level of confidence and accuracy in service monitoring. Tracking data below provides a comparison of average departure time vs schedule from terminus and the from Bus Hub (Dunedin) and Frankton Interchange (Queenstown) from April – June 2021.

l	Average reliability to schedule (minutes) for April-June 2021						
	Supplier Go Bus Dunedin			Ritchies	Dunedin	Ritchies Queenstown	
	Location	Terminus	Bus Hub	Terminus	Bus Hub	Terminus	Frankton
	Minutes	2.17	1.21	2.32	1.33	1.55	1.51

For the period services were on average departing within 1.2 and 2.3 minutes of their scheduled departure times. Overall, the average (mean) illustrates that the service is running very close to the schedule, noting however that within the mean data there will be some significant variations, particularly at peak times.

Measure	Target	Result
Vehicle quality - 100% of vehicle fleet complies with Regional Passenger Transport Vehicle quality standards at annual audit.	100%	
Comment on target: Fleet inspections were completed by January and 100% standards (Requirements for Urban Buses). During the hardware and GPS-based real-time tracking. A secondary set of supplementary inspections related to with a specialist Accessibility Advisor, over and above ma	e year all vehicles were fitted with new coaccessibility were also undertaken in co	v ticketing
Measure	Target	Result
Public Satisfaction – at least 85% of bus users surveyed annually for each network are satisfied with the overall standard of service.	85%	
Comment on target: Orbus Dunedin scored 94% and Orbus Wakatipu came Waka Kotahi NZ Transport Authority surveys, which w financial year.	. •	
Measure	Target	Result
Patronage recovery, post COVID-19 in Dunedin and Queenstown, will be reported to Council quarterly for 2020-21.	Reported quarterly	
Comment on target: Patronage for the year was 2,706,191 for Dunedin and respectively, when compared to pre-COVID patronage ra Dunedin is outperforming other NZ centres and is the on contributing factors may include the introduction of Be reduced level of airport/tourist activity and the broader in lower patronage. Quarterly reports on patronage were in March and June 2021.	tes. ly network trending higher than pre- CO\ ee Card and the \$2 fare trial. In Queer mpacts of COVID on the local economy h	/ID figures; sstown the as resulted
Measure	Target	Result
Implement a trial Lake Wakatipu Ferry service as per community consultation feedback and Council directive.	Trial commences in 2020-21 financial year	
Comment on target: The ferry trial commenced, however at a reduced level of services in Queenstown as a result of COVID -19 impacting	•	c transport
Measure	Target	Result
The Regional Public Transport Plan (RPTP) is prepared in accordance with the Land Transport Management	Regional Public Transport Plan (RPTP) completed and adopted by	
Act 2003 and any guidance issued by the Waka Kotahi New Zealand Transport Agency (NZTA).	Council by 30 June	

^{*}On-time is considered to be scheduled service trips leaving origin stop between 59 seconds before and four minutes and 59 seconds after the scheduled departure time.

Service Statement: Facilitate and support prioritised investmecentral government	ent in Otago's transport network by local	and
Measure	Target	Result
The Regional Land Transport Plan (RLTP) is prepared and submitted in line with the Land Transport Management Act 2003 and any guidance issued by the New Zealand Transport Agency (NZTA) Comment on target: The RLTP was prepared, adopted by Council on 23 June 2021 a Agency.	Regional Land Transport Plan (RLTP) completed and adopted by Council by 30 June	port
Measure	Target	Result
Collaborate with Environment Southland and other South Island local authorities to establish and deliver on pan-	Pan-regional priorities presented to government/NZTA	

Comment on target:

Strategic land transport planning happened in collaboration with territorial authorities, regional councils and Waka Kotahi NZ Transport Agency, primarily through the preparation of a new regional land transport plan. Activities across the year included meetings of the Otago and Southland Technical Advisory Groups, meetings of the Otago/Southland Regional Transport Committee, as well as virtual, and in-person, meetings of the South Island Regional Transport Committee Chairs and Deputy Chairs.

TELLING THE PERFORMANCE STORY

Regional Land Transport Plan (RLTP)

The preparation of a new Regional Land Transport Plan (RLTP) was undertaken this year, involving cross-regional collaboration with the Southland Regional Transport Committee (RTC) and the other South Island local government regions. The RLTP is prepared by each regional council's Regional Transport Committee, which are supported by respective regional Technical Advisory Groups. In February the draft RLTP was adopted by Otago and Southland RTC's. The draft was released in March and public submissions sought. The RTC hearing's panel heard submitters in Dunedin and Queenstown in April and the RLTP review was completed and adopted by Council on 23 June 2021.

Public transport

Transport services have been impacted by the COVID-19 pandemic (Queenstown more so than Dunedin) Following the move out of lockdown last financial year, Council has implemented a number of initiatives to improve public transport customer experience including the introduction of the Bee Card, \$2 flat fare trial and app based real-time information across both networks.

Bee card roll-out:

Bee Card replaced GoCard as the electronic bus card for the Orbus networks in Dunedin and Queenstown from September. The Bee Card is a simple tag on tag off system that makes it easier for passengers to get on and off the bus, ideal during peak bus usage. As well as benefits to customers, it provides Council with useful information about when, where and how people are travelling, which will help us improve the networks. Until the Bee Card went live, buses in Otago remained free. The Bee card is also used in eight other regions in New Zealand.

\$2 flat fare trial:

Council consulted the public on a short-term flat fare structure for Dunedin and received over 1,400 submissions during the one-month consultation period. Council subsequently approved a trial of a flat fare structure, removing fare zones in Dunedin and replacing them with one zone and three simple fares, plus free off-peak travel for SuperGold card holders.

Real-time information trial: From the end of April 2021 real-time information about bus locations was available for the Dunedin and Queenstown bus networks on the free *Transit* app and the Otago Regional Council website. The app is free, easy to use and available for iPhones and Android devices. As well as real-time bus information, it offers the ability for users to plan their journey, with step-by-step navigation and timing, and be notified of service disruptions affecting their journey. Additionally, a solar-powered e-stop at Macandrew Bay in Dunedin provides a real time feed, with a view to sending real time information to the several e-stops at the Dunedin Bus Hub in the future. A second solar powered e-stop has been issued to QLDC for installation at Arthur's Point, Queenstown.

Regional Public Transport Plan (RPTP):

A review of the Regional Public Transport Plan (RPTP) was undertaken this year and involved scoping and engagement with both local and central government partners and the public. Stakeholder roadshows were held in Dunedin and Queenstown in March to test draft challenges, vision and objectives. In April Council approved a draft RPTP and this was released in May and public submissions sought. The RPTP was adopted by Council on 23 June. The Regional Public Transport Plan (RPTP) and the Regional Land Transport Plan (RLTP) are available on the ORC website.

Stock truck effluent disposal

Construction of a stock truck effluent disposal (STED) was completed at Tarras in April and brings the total number of STED's across Otago to nine. Council has regularly emptied and maintained the three Central Otago STEDs through-out the year. The others are emptied and maintained by the territorial authorities.

COMMUNITY OUTCOMES

Our work in Transport contributes to the following Community Outcomes:











A connected community

Service delivery that puts the community first and ensures that the operations are customer driven, efficient and fit-forpurpose

A strong economy

A region that prioritises sustainability as an economic measure whilst being attractive to industry

Public Transport

Satisfaction Survey Dunedin

Survey taken from 7 July - 10 July 2021

Overall satisfaction

94 %

The overall level of satisfaction with the Dunedin public transport system has increased from 2019.



▲ 88 % in 2019 ▲ 93 % in 2018



Participants

23 % aged 18-24

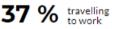




15 % supergold cardholders



15% of participants were supergold card holders.





37% of participants used the bus to get to work. 23% used the bus for shopping and 17% used for other.

82 % recommend using bus

would



82% of participants would likely or very likely recommend public transport to friends or colleagues

use the bus for 2 to 4 trips per



33% of participants use the bus for 2 to 4 trips per week. 30% use the bus for 5

Passenger satisfaction

92 % exterior of the bus

93 % interior of the bus 92 % in 2019 / 96 % in 2018

89 % bus is on time 79 % in 2019 / 87 % in 2018

85 % how often the services run 86 % in 2019 / 91 % in 2018

94% value for money of fare

97 % having enough seats available 94 % in 2019 / 98 % in 2018

95 % ease of getting on and off the bus

92 % comfort of inside temperature

92 % helpfulness and attitude of driver 91% in 2019 / 95% in 2018

95 % personal security during trip 95.2 % in 2019 / 97 % in 2018

98 % satisfaction with current trip

81% information about services and delays

92 % travel time 85 % in 2019 / 96 % in 2018

95 % convenience of paying

90 % ease of getting route information 85 % in 2019 / 92 % in 2018

Public Transport

Satisfaction Survey Wakatipu

Survey taken from 20 May - 22 May 2021

Overall satisfaction

96 %


The overall level of satisfaction with the Wakatipu public transport system has decreased from 2019.





Participants

48 % aged 25-34

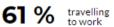




90 %non supergold cardholders



90% of participants were not supergold card holders.





61% of participants used the bus to

91 %

would recommend using bus

91% of participants would likely or very likely recommend public transport to friends or colleagues



use the bus for 2 % or more trips per day



40% of participants use the bus for 5 or more trips per week. 22% use the bus for 2 to 4 trips per week.

88 % exterior of the bus 95 % in 2019 / 95 % in 2018 98 % interior of the bus 86 % bus is on time 81% in 2019 / 85 % in 2018 72% how often the services run 84 % in 2019 / 78 % in 2018 89 % value for money of fare 95 % in 2019 / 96 % in 2018 100 % having enough seats available 96 % ease of getting on and off the bus 98 % in 2019 / 99 % in 2018 96 % comfort of inside temperature 92 % in 2019 / 97 % in 2018 94 % helpfulness and attitude of driver 99 % personal security during trip 99 % in 2019 / 95 % in 2018 96 % satisfaction with current trip 99 % in 2019 / 98 % in 2018 **70** % information about services and delays 75% in 2019 / 71% in 2018 94% travel time 96 % in 2019 / 84 % in 2018 86 % convenience of paying 88 %

ease of getting route information

93 % in 2019 / 95 % in 2018

Passenger satisfaction

Section three: Financial statements

Funding impact statements for Otago Regional Council activities

The council is required to include Funding Impact statements in its annual report in accordance with the Local Government (Financial Reporting and Prudence) Regulations 2014 (the regulations). Refer to the regulations for more information, including definitions or some of the terms used in this statement.

Council Funding Impact Statement for the Year Ended 30 June 2021

	Actual 2020/21	Annual Plan 2020/21	Actual 2019/20	Annual Plan 2019/20
	\$000	\$000	\$000	\$000
Sources of operating funding				
General rates, uniform annual general charge and rate				
penalties	11,768	11,180	11,762	11,180
Targeted rates (other than a targeted rate for water supply)				
	15,814	15,777	15,191	15,183
Subsidies and grants for operating purpose	19,007	11,474	12,235	12,133
Fees, charges and targeted rates for water supply	2,748	5,050	2,894	3,570
Interest and dividends from investments	10,576	11,100	10,393	9,412
Local authorities fuel tax, fines, infringement fees and other				
receipts	12,060	11,702	10,572	10,493
Total operating funding (A)	71,973	66,282	63,047	61,971
Applications of operating funding				
Payments to staff and suppliers	81,443	68,732	63,447	61,670
Finance costs	-	104	-	104
Other operating funding applications	-	651	_	52
Total applications of operating funding (B)	81,443	69,487	63,447	61,826
Surplus (deficit) of operating funding (A-B)	(9,470)	(3,204)	(400)	145
Sources of conital funding				
Sources of capital funding Subsidies and grants for capital expenditure				
Development and financial contributions	-	_	_	-
Increase (decrease) in debt				
Gross proceeds from sale of assets	1,610	410	72	410
Lump sum contributions	-	-	-	
Other dedicated capital funding	-	-	-	-
Total sources of capital funding (C)	1,610	410	72	410
Application of capital funding				
Capital expenditure:				
- to meet additional demand	_	-	-	_
- to meet additional demand				
- to improve the level of service	2,660	1,965	3,616	1,933
	2,660 2,886	1,965 4,936	3,616 1,308	1,933 3,341
- to improve the level of service			,	
 to improve the level of service to replace existing assets 	2,886	4,936	1,308	3,341
- to improve the level of service - to replace existing assets Increase (decrease) in reserves	2,886	4,936	1,308	3,341
- to improve the level of service - to replace existing assets Increase (decrease) in reserves Increase (decrease) of investments	2,886 (13,406)	4,936 (9,695)	1,308 (5,252)	3,341 (4,719)
- to improve the level of service - to replace existing assets Increase (decrease) in reserves Increase (decrease) of investments Total applications of capital funding (D)	2,886 (13,406) - (7,860)	4,936 (9,695) - (2,794)	1,308 (5,252) - (328)	3,341 (4,719) - 555

Reconciliation of Council Funding Impact Statement to Statement of Comprehensive Revenue and Expense for the Year Ended 30 June 2021

	Actual 2020/21 \$000	Annual Plan 2020/21 \$000	Actual 2019/20 \$000	Annual Plan 2019/20 \$000
Surplus/(deficit) of Operating Funding in Funding Impact Statement	(9,470)	(3,204)	(400)	145
Add/(deduct)				
Increase in the fair value of investment property	1,542	-	1,386	-
Increase in the fair value of investment portfolio	2,458	-	416	-
Gain/(Loss) on disposal of assets	834	417	54	344
Depreciation and amortisation	(3,360)	(2,967)	(2,841)	(2,531)
Impairment (loss)/reversal on property plant and				
equipment	121	-	(298)	-
Write-off of property plant and equipment work in				
progress		-	(2,380)	-
Other	(579)	586	(44)	(233)
Surplus/(deficit) before taxation in Statement of				
Comprehensive Revenue and Expense	(8,454)	(5,168)	(4,107)	(2,275)

Schedule of Capital Expenditure

	Actual	Annual Plan	Actual	Annual Plan
	2020/21 \$000	2020/21 \$000	2019/20 \$000	2019/20 \$000
River Management, Flood Protection and Control Works				
Alexandra flood	-	-	12	-
East Taieri drainage	94	218	-	339
Leith flood protection	-	680	1,587	1,202
Lower Clutha flood and drainage	1,306	740	37	68
Lower Taieri flood protection	264	1,600	42	802
Tokomairiro	-	80	-	95
West Taieri drainage	106	563	6	450
Wanaka river management	797	-	-	-
Sundry	21	-	-	-
Environmental				
Air monitoring	110	60	41	51
Water monitoring sites	480	525	430	445
Pest management	20	5	3	5
Harbour Management	45	30	36	-
Environmental Enhancement	-	-	-	-
Transport				
Dunedin/Wakatipu	639	-	575	-
Stock truck effluent disposal sites	210	600	82	-
Corporate				
Property	346	100	184	50
Cars and station wagons	332	675	541	677
Computers and software	715	955	1,128	1,017
Plant	23	20	210	21
Sundry	37	50	11	51
Total	5,545	6,901	4,925	5,273

Environmental

	Actual	Long Term Plan	Actual	Long Term Plan
	2020/21 \$000	2020/21 \$000	2019/20 \$000	2019/20 \$000
Sources of operating funding General rates, uniform annual general charge and rate			0.555	
penalties Targeted rates (other than a targeted rate for water	3,456	4,902	3,669	4,394
supply) Subsidies and grants for operating purpose	891 6,204	1,840 55	1,547 1,790	1,543 824
Fees, charges and targeted rates for water supply Internal charges and overheads recovered Local authorities fuel tax, fines, infringement fees and	288	381	305	376 -
other receipts	3,696	4,948	3,926	4,682
Total operating funding (A)	14,535	12,126	11,237	11,819
Applications of operating funding Payments to staff and suppliers Finance costs	13,214	4,674	6,991	4,895
Internal charges and overheads applied Other operating funding applications	3,184	8,227 -	3,257 -	7,731 -
Total applications of operating funding (B)	16,398	12,901	10,248	12,626
Surplus (deficit) of operating funding (A-B)	(1,863)	(775)	989	(807)
Sources of capital funding Subsidies and grants for capital expenditure Development and financial contributions	-			-
Increase (decrease) in debt Gross proceeds from sale of assets	-	-	-	-
Lump sum contributions Other dedicated capital funding	-	-	-	-
Total sources of capital funding (C)	-	-	-	-
Application of capital funding Capital expenditure:				
 to meet additional demand to improve the level of service 	- 470	- 176	- 367	136
- to replace existing assets	139	311	81	346
Increase (decrease) in reserves Increase (decrease) of investments	(2,472)	(1,262)	541 -	(1,289)
Total applications of capital funding (D)	(1,863)	(775)	989	(807)
Surplus (deficit) of capital funding (C-D)	1,863	775	(989)	807
Funding balance ((A-B) + (C-D))	-	-	-	-

Regional Leadership

Funding Impact Statement for the year ended 30 June 2021.

	Actual	Long Term Plan	Actual	Long Term Plan
	2020/21 \$000	2020/21 \$000	2019/20 \$000	2019/20 \$000
Sources of operating funding				
General rates, uniform annual general charge and rate penalties	5,052	4,428	4,854	4,296
Targeted rates (other than a targeted rate for water	3,032	4,420	4,634	4,290
supply)	-	-	-	-
Subsidies and grants for operating purpose Fees, charges and targeted rates for water supply	25	202	25	157
rees, charges and targeted rates for water supply	-	136	-	133
Internal charges and overheads recovered	-	-	-	-
Local authorities fuel tax, fines, infringement fees and other receipts	4,847	3,585	4,694	3,620
	•	· · · · · · · · · · · · · · · · · · ·	,	
Total operating funding (A)	9,924	8,351	9,573	8,206
Applications of operating funding Payments to staff and suppliers	12,349	2,761	7,585	3,030
Finance costs	12,349	2,701		-
Internal charges and overheads applied	2,985	5,511	3,208	5,270
Other operating funding applications	-	6	-	6
Total applications of operating funding (B)	15,334	8,278	10,793	8,306
Surplus (deficit) of operating funding (A-B)	(5,410)	73	(1,220)	(100)
Sources of capital funding				
Subsidies and grants for capital expenditure	-	-	-	-
Development and financial contributions Increase (decrease) in debt	-	-	-	-
Gross proceeds from sale of assets	-	-	-	-
Lump sum contributions Other dedicated capital funding	-	-	-	-
	-	-		_
Total sources of capital funding (C)	-	-	-	-
Application of capital funding Capital expenditure:				
- to meet additional demand	-	-	-	-
- to improve the level of service	1	21	-	21
- to replace existing assets Increase (decrease) in reserves	(5,411)	- 52	- (1,220)	- (121)
Increase (decrease) of investments	-	-	-	` -
Total applications of capital funding (D)	(5,410)	73	(1,220)	(100)
Surplus (deficit) of capital funding (C-D)	5,410	(73)	1,220	100
Funding balance ((A-B) + (C-D))	-		-	-

Regional Leadership includes the significant activities described in the 2018-2028 Long Term Plan as Policy and Planning and Community.

Regulatory

	Actual	Long Term Plan	Actual	Long Term Plan
	2020/21 \$000	2020/21 \$000	2019/20 \$000	2019/20 \$000
Sources of operating funding				
General rates, uniform annual general charge and rate penalties	1,654	960	1,770	916
Targeted rates (other than a targeted rate for water supply)	188	-	-	-
Subsidies and grants for operating purpose Fees, charges and targeted rates for water supply	104	-	65	-
Internal charges and querheads recovered	2,752 43	2,543	2,894	2,425
Internal charges and overheads recovered Local authorities fuel tax, fines, infringement fees and	45	-	-	-
other receipts	2,088	787	1,857	780
Total operating funding (A)	6,829	4,290	6,586	4,121
Applications of operating funding				
Payments to staff and suppliers Finance costs	6,411	377	4,613	369
Internal charges and overheads applied	4,429	3,901	3,417	3,741
Other operating funding applications	-	-	-	-
Total applications of operating funding (B)	10,840	4,278	8,030	4,110
Surplus (deficit) of operating funding (A-B)	(4,011)	12	(1,444)	11
Sources of capital funding				
Subsidies and grants for capital expenditure Development and financial contributions	-	-	-	-
Increase (decrease) in debt	-	-	-	-
Gross proceeds from sale of assets Lump sum contributions	-	-	-	-
Other dedicated capital funding	-	-	-	-
Total sources of capital funding (C)	-		-	-
Application of capital funding Capital expenditure:				
- to meet additional demand	- 50	-	-	-
 to improve the level of service to replace existing assets 	-	- 21	36 11	- 21
Increase (decrease) in reserves Increase (decrease) of investments	(4,061) -	(9) -	(1,491) -	(10) -
Total applications of capital funding (D)	(4,011)	12	(1,444)	11
Surplus (deficit) of capital funding (C-D)	4,011	(12)	1,444	(11)
Funding balance ((A-B) + (C-D))		-		-

Flood Protection and River Management

	Actual	Long Term Plan	Actual	Long Term Plan
	2020/21 \$000	2020/21 \$000	2019/20 \$000	2019/20 \$000
Sources of operating funding				
General rates, uniform annual general charge and rate penalties	400	352	181	332
Targeted rates (other than a targeted rate for water	400	352	181	332
supply)	6,203	6,213	5,928	5,992
Subsidies and grants for operating purpose Fees, charges and targeted rates for water supply	732	-	-	-
	(4)	208	-	239
Internal charges and overheads recovered Local authorities fuel tax, fines, infringement fees and	-	-	-	-
other receipts	1,030	529	602	525
Total operating funding (A)	8,361	7,302	6,712	7,088
Applications of operating funding				
Payments to staff and suppliers	5,418	3,261	3,060	3,268
Finance costs Internal charges and overheads applied	1,373	- 2,268	- 1,145	- 2,227
Other operating funding applications	-	-	-	-
Total applications of operating funding (B)	6,791	5,529	4,205	5,495
Surplus (deficit) of operating funding (A-B)	1,570	1,773	2,507	1,593
Sources of capital funding				
Subsidies and grants for capital expenditure	-	-	-	-
Development and financial contributions Increase (decrease) in debt	-	-	-	-
Gross proceeds from sale of assets	1,523	-	-	-
Lump sum contributions Other dedicated capital funding	-	-	-	-
	4 522	-		-
Total sources of capital funding (C)	1,523	-	-	-
Application of capital funding Capital expenditure:				
- to meet additional demand	-	-	-	-
- to improve the level of service	389	583	1,610	1,195
- to replace existing assets Increase (decrease) in reserves	2,186 518	2,381	72 825	1,214
Increase (decrease) of investments	210	(1,191) -		(816)
Total applications of capital funding (D)	3,093	1,773	2,507	1,593
Surplus (deficit) of capital funding (C-D)	(1,570)	(1,773)	(2,507)	(1,593)
Funding balance ((A-B) + (C-D))		-	-	

Safety and Hazards

	Actual	Long Term Plan	Actual	Long Term Plan
	2020/21 \$000	2020/21 \$000	2019/20 \$000	2019/20 \$000
Sources of operating funding				
General rates, uniform annual general charge and rate penalties	883	629	934	613
Targeted rates (other than a targeted rate for water supply)	2,664	2,460	2,474	2,416
Subsidies and grants for operating purpose Fees, charges and targeted rates for water supply	-	-	90	-
Internal charges and overheads recovered	-	-	-	-
Local authorities fuel tax, fines, infringement fees and other receipts	1,035	522	900	530
Total operating funding (A)	4,582	3,611	4,398	3,559
Applications of operating funding	2.742	4 400	2.522	
Payments to staff and suppliers Finance costs	2,740 -	1,102 -	2,609 -	1,153
Internal charges and overheads applied Other operating funding applications	1,277 -	2,641	1,953 -	2,628
Total applications of operating funding (B)	4,017	3,743	4,562	3,781
Surplus (deficit) of operating funding (A-B)	565	(132)	(164)	(222)
Sources of capital funding Subsidies and grants for capital expenditure				
Development and financial contributions	-	-	-	-
Increase (decrease) in debt Gross proceeds from sale of assets	-	-	-	-
Lump sum contributions Other dedicated capital funding	-	-	-	-
Total sources of capital funding (C)		<u> </u>		<u>-</u>
Application of capital funding				
Capital expenditure: - to meet additional demand				
- to improve the level of service	32	-	26	-
 to replace existing assets Increase (decrease) in reserves Increase (decrease) of investments 	533 -	(132)	(190) -	(222)
Total applications of capital funding (D)	565	(132)	(164)	(222)
Surplus (deficit) of capital funding (C-D)	(565)	132	164	222
Funding balance ((A-B) + (C-D))	-		-	-

Transport

	Actual	Long Term Plan	Actual	Long Term Plan
	2020/21 \$000	2020/21 \$000	2019/20 \$000	2019/20 \$000
Sources or operating funding				
General rates, uniform annual general charge and rate penalties	323	275	352	264
Targeted rates (other than a targeted rate for water				
supply) Subsidies and grants for operating purpose	5,869 11,093	5,722 8,888	5,242 10,265	5,229 9,206
Fees, charges and targeted rates for water supply	11,055	0,000	10,203	3,200
Internal sharges and querheads resourced	-	139	-	241
Internal charges and overheads recovered Local authorities fuel tax, fines, infringement fees and	-	-	-	-
other receipts	9,673	8,853	8,986	8,492
Total operating funding (A)	26,958	23,877	24,845	23,432
Applications of operating funding				
Payments to staff and suppliers Finance costs	28,513	23,965	24,752	24,275 2
Internal charges and overheads applied	712	1,039	986	1,009
Other operating funding applications	-	-	-	-
Total applications of operating funding (B)	29,225	25,006	25,738	25,285
Surplus (deficit) of operating funding (A-B)	(2,267)	(1,129)	(893)	(1,853)
Sources of capital funding				
Subsidies and grants for capital expenditure Development and financial contributions	849	-	-	-
Increase (decrease) in debt	-	-	-	-
Gross proceeds from sale of assets Lump sum contributions	-	-	-	-
Other dedicated capital funding	-	-	-	-
Total sources of capital funding (C)	849		-	-
Application of capital funding				
Capital expenditure: - to meet additional demand				
- to improve the level of service	846	-	658	-
- to replace existing assets	3	-	-	-
Increase (decrease) in reserves Increase (decrease) of investments	(2,267)	(1,129)	(1,551)	(1,853)
Total applications of capital funding (D)	(1,418)	(1,129)	(893)	(1,853)
Surplus (deficit) of capital funding (C-D)	2,267	1,129	893	1,853
Funding balance ((A-B) + (C-D))	-	-	-	

Financial Statements

This section reports the results of the Otago Regional Council as a separate entity and the consolidated results of the group comprising the Council and Port Otago Limited.

Port Otago Limited

The Council is the 100% shareholder of Port Otago Limited. The Council views its shareholding role as one of trustee for the people of Otago, a position widely supported throughout the region. Each year Port Otago Limited produces a Statement of Corporate Intent, which is then formally approved by Council. As its owner, the Council does not participate in the management and operation of the company; this is left in the care of the Directors of Port Otago Limited and its management. Port Otago Limited reports to Council on a six-monthly basis its performance results for the period. The results of Port Otago Limited for the year ended 30 June 2021 have been incorporated into the Group results included within these financial statements.

Overview of Financial Performance

Statement of Comprehensive Revenue and Expenses

The total comprehensive revenue and expense gain of \$67.612 million comprises an operating deficit for the year of \$8.354 million and a revaluation gain of \$75.966 million. The deficit of \$8.354 million is \$3.186 million more than the budgeted deficit of \$5.168 million.

The following major items contributed to this variance:

- \$1.6 million New Zealand Transport Authority (NZTA) grant revenue to cover increased bus operational costs
- \$0.7 million grant money received for the climate resilience project on the lower Clutha flood scheme
- \$1.6 million reduction in compliance monitoring revenue with resources being focused on business improvements which were non-chargeable.
- \$2.5 million above budget legal expenses with the majority \$1.9 million being incurred due to unbudgeted costs for Plan change 7 and Regional Policy Statement work on freshwater visions and mediation.
- \$1.5 million re classification of aerial imagery and ticketing system software as expenditure. This was budgeted as capital
- \$2 million unbudgeted consultant expenditure in consent (\$1.5 million) and policy (\$0.5 million)
- \$0.8 million unbudgeted expenditure for costs accrued to pay bus drivers the living wage from 1 July 2020

Revaluation Gain

The revaluation gain of \$75.966 million reflects the gain on the revaluation of the Council's shareholding in the Port Otago Limited Group at 30 June 2021 and is greater than the gain of \$7.000 million provided for in the budget by \$68.966 million. The budgeted increase is a nominal estimate only, as the major factors contributing to the valuation are not able to be forecast with any significant degree of accuracy. The quantum of the gain does not impact directly on the operations of the Council during the year.

Statement of Financial Position

Total Assets

Total assets at \$765.8 million exceeds the budgeted amount of \$700.8 million by \$65 million.

The following major items contributed to this variance:

- Cash and cash equivalents and other financial assets (our managed investment fund) have a combined amount of \$29.7 million and are \$5.2 million above the budget amount of \$24.5 million.
- Shares in subsidiary: The valuation of the Council shareholding in Port Otago Limited at 30 June 2021 of \$612.3 million, exceeding the budgeted amount of \$548.2 million by \$64.1 million.
- Intangible assets is \$1.9 million and is \$3.4 million below the budgeted amount of \$5.3 million. This variance
 from budget is caused by the re classification as expenditure of some software projects including aerial imagery
 and ticketing system software.
- Investment property of \$16.5 million is \$2.2 million great than budget of \$14.3 million due to the increased valuation of Council's investment property.

66

All other assets and liabilities are in line with budget.

Equity

Public equity and reserves at \$745.8 million exceed the budgeted amount of \$686.6 million by \$59.2 million. The major factor in the variance is the Available for Sale revaluation reserve, which records the accumulated revaluation gains on the annual revaluations of the Council's shareholding in Port Otago Limited. The budgeted balance of the reserve at 30 June 2021 was \$528.2 million, whereas the actual balance is \$592.3 million, a variance of \$64.1 million.

Statement of Comprehensive Revenue and Expense for the Year Ended 30 June 2021

	Notes	Council 2021 \$000	Council Budget \$000	Council 2020 \$000	Group 2021 \$000	Group 2020 \$000
Revenue from non-exchange transactions Rates revenue	3	27,015	26,957	26,501	26,957	26,465
Grant revenue and subsidies Other revenue	3	19,007 12,014	11,474 14,074	12,235 10,350	19,007 12,014	12,235 10,350
Revenue from exchange transactions Dividends Interest and investment revenue	2	10,439 138	10,100 1,000	9,830 563	339 138	330 999
Other revenue	3	3,361	2,678	3,567	93,182	104,580
Total revenue		71,974	66,282	63,046	151,637	154,959
Expenditure Employee benefits expense Depreciation and amortisation expense Finance costs Other expenses	22 11 15(b) 19	(21,956) (3,360) - (60,067)	(22,743) (2,967) (2) (46,156)	(18,089) (2,841) - (47,780)	(54,109) (15,395) (2,608) (83,533)	(52,814) (13,855) (2,716) (72,230)
Total operating expenditure		(85,383)	(71,868)	(68,710)	(155,645)	(141,615)
Share of surplus from equity accounted joint ventures Other gains/(losses)	4	- 4,955	- 417	- 1,557	86,980	203 30,948
Surplus/(deficit) before tax Income tax benefit/(expense)	18	(8,454) 100	(5,168)	(4,107) 101	82,972 (6,942)	44,495 (7,444)
Surplus/(deficit) for the year		(8,354)	(5,168)	(4,006)	76,030	37,051
Other comprehensive revenue and expenses Items that may be reclassified to surplus/(deficit):		• • •	, ,	, , ,	·	·
Available-for-sale financial assets: Revaluation gain/(loss) – shares in subsidiary Available for sale financial asset gains reclassified to surplus/(deficit) during the year	2	75,966 -	7,000	2,129	-	-
Cashflow hedges: Unrealised movement in hedging interest rate swaps		-	-	-	1,598	(471)
Income tax relating to components of other comprehensive revenue and expenses						
Total other comprehensive revenue and expense		75,966	7,000	2,129	1,598	(471)
Total comprehensive revenue and expense		67,612	1,832	(1,877)	77,628	36,580

Statement of Financial Position as at 30 June 2021

	Notes	Council 2021 \$000	Council Budget \$000	Council 2020 \$000	Group 2021 \$000	Group 2020 \$000
Current assets						
Cash and cash equivalents		4,380	6,985	7,898	4,621	8,205
Trade and other receivables	12	8,318	9,591	9,412	19,131	24,522
Property held for sale	8	-	-	-	-	-
Investment property inventories	9	-	-	-	21,495	27,554
Other financial assets	5	25,313	17,502	23,436	25,313	23,436
Other financial instrument		-	-		1,021	
Other current assets		698	442	514	4,955	1,951
Total current assets		38,709	34,520	41,260	76,536	85,668
Non-current assets						
Shares in subsidiary	2	612,330	548,235	536,364	-	-
Joint ventures accounted for using the equity	28					
method Property, plant and equipment	28 6	96,236	- 98,254	- 92,945	- 316,317	- 318,321
Intangible assets	10	1,888	5,326	4,699	7,267	9,961
Investment property	7	16,490	14,323	14,948	495,780	393,437
Income tax receivable	,	-	,323		1,004	-
Deferred tax asset	18	98	98	98	-,	-
Total non-current assets		727,042	666,236	649,054	820,368	721,719
Total assets		765,751	700,756	690,314	896,904	807,387
Current liabilities		,	,	,	,	•
Trade and other payables	13	17,031	12,503	10,318	23,980	18,426
Provisions		783	, -	, -	783	228
Borrowings	15	-	-	-	5,240	5,140
Employee entitlements	14	2,143	1,639	1,815	6,315	7,500
Other financial instruments	31	-	-	-	636	1,009
Tax payable		-	-	-	-	590
Total current liabilities		19,957	14,142	12,133	36,954	32,893
Non-current liabilities						
Employee entitlements	14	-	-	-	956	1,057
Borrowings	15	-	-	-	73,850	67,150
Deferred tax liabilities	18	-	-	-	16,404	13,747
Other financial instruments	31	-	-	-	619	2,047
Total non-current liabilities		-	-	-	91,829	84,001
Total liabilities		19,957	14,142	12,133	128,783	116,894
Net assets		745,794	686,614	678,181	768,121	690,493
Equity						
Reserves	16	635,622	569,244	557,650	387,695	301,851
Public equity	17(a)	110,172	117,370	120,531	380,426	388,642
Total equity		745,794	686,614	678,181	768,121	690,493

Statement of Changes in Net Assets/Equity for the Year ended 30 June 2021

			TOT. Other	AL COUNCIL 202	1			TOTAL GROUP 2021 Other			
	Notes	Opening Balance 1 July 2020 \$000	Other Comprehensive Revenue and Expense \$000	Transfers In \$000	Transfers Out \$000	Closing Balance 30 June 2021 \$000	Opening Balance 1 July 2020 \$000	Other Comprehensive Revenue and Expense \$000	Transfers In \$000	Transfers Out \$000	Closing Balance 30 June 2021 \$000
Equity											
General Rate Equity		72,647	(8,354)	52,919	(53,451)	63,761	340,758	76,030	53,169	(135,866)	334,091
Targeted Rate Equity		47,884	-	48,510	(49,983)	46,411	47,884	-	48,434	(49,983)	46,335
Total Public Equity		120,531	(8,354)	101,429	(103,434)	110,172	388,642	76,030	101,603	(185,849)	380,426
Reserves:											
Asset Replacement Reserve		3,756	-	1,736	(2,555)	2,937	3,756		1,736	(2,555)	2,937
Asset Revaluation Reserve		12,887	-	1,542	-	14,429	275,488	-	83,782	-	359,270
Available for Sale Revaluation											
Reserve		516,364	75,966	-	-	592,330	-	-	-	-	-
Building Reserve		13,440	-	133	-	13,573	13,440	-	133	-	13,573
Emergency Response Reserve		3,901	-	575	-	4,476	3,901	-	575	-	4,476
Hedging Reserve		-	-	-	-	-	(2,036)	1,598	-	-	(438)
Water Management Reserve		897	-	8	-	905	897	-	9	-	906
Kuriwao Endowment Reserve		6,397	-	946	(381)	6,962	6,397	-	946	(381)	6,962
Environmental Enhancement Reserve		8	-	251	(250)	9	8	-	251	(250)	9
Total Reserves		557,650	75,966	5,191	(3,186)	635,622	301,851	1,598	87,432	(3,186)	387,695
Total Equity and Reserves		678,181	67,612	106,620	(106,620)	745,794	690,493	77,628	189,035	(189,035)	768,121

Statement of Changes in Net Assets/Equity for the Year ended 30 June 2020

				AL COUNCIL 202	0		TOTAL GROUP 2020					
	Notes	Opening Balance 1 July 2019 \$000	Other Comprehensive Revenue and Expense \$000	Transfers In \$000	Transfers Out \$000	Closing Balance 30 June 2020 \$000	Opening Balance 1 July 2019 \$000	Other Comprehensive Revenue and Expense \$000	Transfers In \$000	Transfers Out \$000	Closing Balance 30 June 2020 \$000	
Equity												
General Rate Equity		72,482	(4,006)	43,526	(39,355)	72,647	327,479	37,051	43,526	(67,298)	340,758	
Targeted Rate Equity		51,955	-	36,444	(40,515)	47,884	51,955	-	36,444	(40,515)	47,884	
Total Public Equity		124,437	(4,006)	79,970	(79,870)	120,531	379,434	37,051	79,970	(107,813)	388,642	
Reserves:												
Asset Replacement Reserve		5,034	-	1,302	(2,580)	3,756	5,034	-	1,302	(2,580)	3,756	
Asset Revaluation Reserve		11,501	-	1,386	-	12,887	246,159	-	29,329	-	275,488	
Available for Sale Revaluation Reserve		514,235	2,129	_	-	516,364	-	-	-	-	-	
Building Reserve		13,105	-	337	(2)	13,440	13,105	-	337	(2)	13,440	
Emergency Response Reserve		4,325	-	111	(535)	3,901	4,325	-	111	(535)	3,901	
Hedging Reserve		-	-	-	-	-	(1,565)	(471)	-	-	(2,036)	
Water Management Reserve		875	-	22	-	897	875	-	22	-	897	
Kuriwao Endowment Reserve		6,472	-	285	(360)	6,397	6,472	-	285	(360)	6,397	
Environmental Enhancement Reserve		74	-	253	(319)	8	74	-	253	(319)	8	
Total Reserves		555,621	2,129	3,696	(3,796)	577,650	274,479	(471)	31,639	(3,796)	301,851	
Total Equity and Reserves		680,058	(1,877)	83,666	(83,666)	678,181	653,913	36,580	111,609	(111,609)	690,493	

Cash Flow Statement for the Year ended 30 June 2021

		Council 2021	Council Budget	Council 2020	Group 2021	Group 2020
	Notes	\$000	\$000	\$000	\$000	\$000
Cash flows from operating activities Receipts from non-exchange transactions						
Receipts from customers		25,147	26,957	31,092	113,737	102,396
Grant income and subsidies		19,007	11,474	12,235	19,007	12,235
Other receipts		12,014	-	-	12,014	-
Receipts from exchange transactions		420	1 000	563	120	000
Interest and investment income Rental income		138 1,022	1,000	563 1,056	138 1,022	998 24,073
Subvention payment		100	_	1,030	1,022	24,073
Dividends		10,439	10,100	9,830	339	330
Other receipts		5,290	16,759	8,458	5,290	8,458
Payments to suppliers and employees		(72,761)	(68,899)	(65,257)	(129,430)	(126,285)
Interest and other costs of finance paid		-	(2)	-	(2,562)	(2,347)
Income tax received/(paid)		(250)	-	(250)	(6,596)	(10,674)
Donations		(350)	-	(350)	(350)	(350)
Net cash inflow/(outflow) from operating activities		46	(2,611)	(2,272)	12,609	8,834
Cash flows from investing activities						
Interest capitalised		-	-	-	(190)	(567)
Proceeds from sale of property, plant and						
equipment		1,399	410	182	1,435	855
Proceeds from sale of intangible assets Sale of held for sale assets			-	-	-	-
Sale of investment property			-	-	2,433	20,744
Advances (to)/from subsidiaries			_	_	27	(2,162)
Proceeds from other financial assets		581	-	(518)	581	(518)
Purchase of/improvements to investment						. ,
property			-	-	(14,144)	(25,609)
Purchase of other financial assets			-	-	-	-
Purchase of property in development			-	-	-	-
Purchase of property, plant and equipment		(5,376)	(5,401)	(3,688)	(12,048)	(24,131)
Purchase of intangible assets Repayment of lease improvements		(168)	(900)	(1,238)	(1,087)	(1,425)
		-		<u>-</u>	<u>-</u>	-
Net cash inflow/(outflow) from investing activities		(3,564)	(5,891)	(5,262)	(22,993)	(32,813)
Cash flows from financing activities						
Proceeds from borrowings		-	-	-	59,600	116,915
Repayment of borrowings		-	-	-	(52,800)	(100,305)
Net cash inflow/(outflow) from financing activities		_	_	_	6,800	16,610
Net increase/(decrease) in cash and cash					3,000	10,010
equivalents		(3,518)	(8,502)	(7,534)	(3,584)	(7,369)
Cash and cash equivalents at the beginning of						
the financial year		7,898	15,487	15,432	8,205	15,574
Cash and cash equivalents at the end of the						
financial year		4,380	6,985	7,898	4,621	8,205

For the purpose of the Statement of Cash Flows, cash and cash equivalents include cash on hand and in banks and investments in money market instruments, net of outstanding bank overdrafts.

The following terms are used in the Statement of Cash Flows:

- operating activities are the principal revenue producing activities of the Group and other activities that
 are not investing or financing activities;
- investing activities are the acquisition and disposal of long-term assets and other investments not included in cash equivalents; and
- financing activities are activities that result in changes in the size and composition of the contributed equity and borrowings of the entity.

(a) Reconciliation of Cash and Cash Equivalents

For the purposes of the cash flow statement, cash and cash equivalents include cash on hand and in bank and deposits in money market instruments, net of outstanding bank overdrafts. Cash and cash equivalents at the end of the financial year as shown in the Cash Flow Statements are reconciled to the related items in the Statement of Financial Position as follows:

	Council 2021 \$000	Council 2020 \$000	Group 2021 \$000	Group 2020 \$000
Cash and cash equivalents: Cash at bank and on hand Term deposits with maturities less than 3 months	4,380	7,898 -	4,621	8,205 -
	4,380	7,898	4,621	8,205

(b) Reconciliation of Surplus for the Year to Net Cash Flows from Operating Activities

	Council 2021 \$000	Council 2020 \$000	Group 2021 \$000	Group 2020 \$000
Surplus/(deficit) for the year	(8,354)	(4,006)	76,030	37,051
Add/(less) non-cash items:				
Depreciation and amortisation	3,360	2,841	15,396	13,855
(Gain)/loss on sale of property, plant and equipment	(834)	(53)	(865)	(77)
Write off of intangible assets	686	15	686	15
Provision for doubtful debts	10	4	9	4
(Gain)/loss on revaluation of investment property	(1,542)	(1,386)	(83,782)	(29,329)
Loss/(gain) on disposal of investment property	-	-	-	(1,656)
Net change in fair value of derivative financial instruments	-	-	(602)	232
Net change in fair value of financial instruments	(2,458)	(416)	(2,458)	(416)
Non-current employee entitlements	-	-	-	114
Share of surpluses retained by joint ventures	-	-	-	(203)
Movement in non-current employee entitlements	-	-	(101)	-
Deferred tax	-	-	2,035	(667)
Impairment of property plant and equipment	(121)	298	727	298
Write-off of property plant and equipment work in progress	564	2,324	564	2,324
	(8,689)	(379)	7,639	(15,506)
Movement in working capital:				
Trade and other receivables	1,094	192	5,392	(120)
Inventories	-	-	6,059	(1,275)
Other current assets	(184)	(72)	(3,005)	127
Trade and other payables	6,713	(2,189)	5,490	(6,028)
Provisions	784	-	555	(39)
Employee entitlements	328	176	(1,185)	369
Tax Payable	-	-	(1,594)	(2,462)
Movement in working capital items classified as investing activities	-	-	(6,742)	(3,283)
	8,735	(1,893)	4,970	(12,711)
Net cash inflow/(outflow) from operating activities	46	(2,272)	12,609	8,834

Notes to the Financial Statements for the Year ended 30 June 2021

1. Statement of Accounting Policies

Reporting Entity

The Council is a regional local authority governed by the Local Government Act 2002.

The Council Group (Group) consists of the Council and its subsidiary Port Otago Limited (100% owned). The Port Otago Limited Group consists of Port Otago Limited, its subsidiaries, associates and joint ventures.

The primary objective of the Council is to provide goods or services for the community or social benefit rather than making a financial return. The principal activities of the Group entities are described in Note 28. Accordingly, the Council has designated itself and the Group as public benefit entities for financial reporting purposes.

The Financial Statements of Council are for the year ended 30 June 2021 and were authorised for issue by Council on 27 October 2021.

Statement of Compliance

The financial statements have been prepared in accordance with the requirements of the Local Government Act 2002: Part 6, Section 98 and Part 3 of Schedule 10, which includes the requirement to comply with New Zealand generally accepted accounting practice (NZ GAAP).

The financial statements comply with Public Benefit Entity Public Sector (PBE (PS)) standards. The financial statements have been prepared in accordance with Tier 1 PBE standards.

Basis of Preparation

The financial statements have been prepared on the basis of historical cost, except for the revaluation of certain noncurrent assets and financial instruments (including derivative financial instruments). Cost is based on the fair values of the consideration given in exchange for assets.

The financial statements are presented in thousands of New Zealand dollars. New Zealand dollars are the Council's and Group's functional currency.

Accounting policies are selected and applied in a manner which ensures that the resulting financial information satisfies the concepts of relevance and reliability, thereby ensuring that the substance of the underlying transactions or other events is reported.

All foreign currency transactions during the financial year are brought to account using the exchange rate in effect at the date of the transaction. Foreign currency monetary items at reporting date are translated at the exchange rate existing at reporting date. Exchange differences are recognised in the surplus/(deficit) in the period in which they arise.

The financial statements are stated exclusive of GST, except for receivables and payables in the Statement of Financial Position which are recognised inclusive of GST. The GST component of cash flows arising from investing and financing activities which is recoverable from, or payable to, the taxation authority is classified as operating cash flows in the Cash Flow Statement.

The budget amounts in these financial statements are for Council only and are those approved by the Council in the Long-Term Plan / Annual Plan and have been prepared using accounting policies that are consistent with those adopted by the Council for the preparation of the financial statements.

Adoption of New and Revised Standard and Interpretations

 All mandatory new or amended accounting standards and interpretations were adopted in the current year. PBE IPSAS 41: Financial Instruments (early adopted)

None had a significant impact on these financial statements.

Standards and interpretations issued and not yet adopted

The following are new, revised, or amended standards that are applicable to the Group which are in issue by are not yet required to be adopted for the year end 30 June 2021.

- PBE IPSAS 40: PBE Combinations effective for periods commencing 1 January 2021
- PBE IPSAS 41: Financial Instruments effective for periods commencing 1 January 2022
- PBE FRS 48: Service Performance Reporting effective for periods commencing 1 January 2022

Council expects to adopt the above standard in the period in which they become mandatory. Council anticipates that the above standard are not expected to have a material impact on the financial statements in the period of initial application; however, a detailed assessment has yet to be performed.

Principles of Consolidation

The consolidated financial statements are prepared by combining the financial statements of all the entities that comprise the Group, being the Council entity and its controlled entities as defined in *PBE IPSAS 35 Consolidated Financial Statements*. A list of controlled entities appears in Note 28 to the financial statements. Consistent accounting policies are employed in the preparation and presentation of the consolidated financial statements.

The consolidated financial statements incorporate the financial statements of the Council and entities controlled by the Council and its subsidiaries. Control is achieved when the Council:

- Has power over the other entity
- Has exposure, or rights, to variable benefits from its involvement with the other entity
- Has the ability to use its power over the other entity to affect the nature or amount of the benefits
 from its involvement with the other entity

The Group financial statements are prepared by combining the financial statements of all the entities that comprise the Group, being the Council and its subsidiaries as defined by *PBE IPSAS 35: Consolidated Financial Statements*. Consistent accounting policies are employed in the preparation and presentation of the Group financial statements

On acquisition, the assets, liabilities and contingent liabilities of a controlled entity are measured at their fair values at the date of acquisition. Any excess of the cost of acquisition over the fair values of the identifiable net assets acquired is recognised as goodwill. If, after reassessment, the fair value of the identifiable net assets acquired exceeds the cost of acquisition, the deficiency is credited to profit and loss in the period of acquisition.

The interest of minority shareholders is stated at the minority's proportion of the fair values of the assets and liabilities recognised.

The consolidated financial statements include the information and results of each controlled entity from the date on which the Council obtains control and until such time as the Council ceases to control the entity.

In preparing the consolidated financial statements, all inter-company balances and transactions, and unrealised profits arising within the Group, are eliminated in full.

Accounting Policies

Accounting policies that summarise the measurement basis used and are relevant to the understanding of the financial statements, are provided throughout the accompanying notes.

The accounting policies adopted have been applied consistently throughout the periods presented in these financial statements.

Critical Estimates, Assumptions and Judgements

In preparing these financial statements the Council has made estimates, assumptions and judgements concerning the future. These estimates, assumptions and judgements may differ from the subsequent actual results. Estimates and judgements are continually evaluated and are based on historical experience and other factors, including expectations or future events that are believed to be reasonable under the circumstances. The estimates, assumptions and judgements that have a significant risk of causing a material adjustment to the carrying amounts of assets and liabilities within the next financial year are disclosed below:

Estimate of Fair Value of Investment Property - refer to Note 7

Estimate of Fair Value of Shares in Subsidiary - refer to Note 2

Property, Plant and Equipment - refer to Note 6

Classification of Property - refer to Note 7

The Group makes estimates and assumptions concerning the future. These estimates and assumptions may differ from the subsequent actual results and are continually being evaluated based on historical experience and other factors, including expectations of future events that are expected to be reasonable under the circumstances. Other than the COVID-19 impacts, referred to below, there are no estimates or assumptions in the view of Directors that have a risk of causing a significant adjustment to the carrying amounts of assets or liabilities within the next financial year.

Further information about significant areas of estimation uncertainty that have the most significant effect on the amount recognised in the financial statements is disclosed in the relevant notes:

- Fair value measurements of property portfolio assets refer to Note 7
- Property, plant and equipment refer to Note 6

Refer to Note 26 for the impact of COVID-19 on estimates and judgements.

2. Shares in Subsidiary and Dividend Income

Port Otago Limited is a 100% subsidiary of the Council.

Recognition and Measurement

The Council's investment in Port Otago Limited is carried at fair value in the Council entity's financial statements. At each balance date the Council obtains an annual valuation of the Council's shareholding in its subsidiary Port Otago Limited. The Port Otago group consists of Port Otago Limited, its subsidiaries, associates and joint ventures.

The annual valuation is determined by an independent firm of chartered accountants and business advisors.

In assessing the valuation, the valuers adopt methodologies appropriate for the components of the Port Otago Limited group, employing the discounted cashflow methodology for Port Otago port operations and net tangible assets approach for Chalmers Properties Limited. Changes in forecast cashflows and property values and other factors that

the fair value assessment is based on may result in the fair value of the shares in the subsidiary being different from previous estimates. The fair value is a level 3 fair value measurement, as the valuation technique includes inputs that are not based on observable market data (unobservable inputs).

Significant Assumptions Used in Determining Fair Value of Financial Assets and Financial Liabilities

The valuation for the shares in Port Otago Limited is a combination of a discounted cashflow and net tangible assets approach based on information provided by the entity and investment property valuations. The fair value of the shares in subsidiaries at 30 June 2021 was based on cashflows discounted using a weighted average cost of capital of 7.6% (2020: 7.2%), terminal growth rate 3% (2020: 2%) and discount for lack of marketability 5% (2020: 5%). Refer to Note 7 for revaluation inputs associated with the investment properties.

Sensitivity to WACC

- A decrease of 0.5% in WACC to 7.1% would result in a \$35.176m increase in fair value
- An increase of 0.5% in WACC to 8.1% would result in a \$28.296m decrease in fair value

Sensitivity to growth rate

- A decrease of 0.5% in the terminal growth rate to 2.5% would result in a \$19,341m decrease in fair value
- An increase of 0.5% in the terminal growth rate to 3.5% would result in a \$24,270m increase in fair value

Valuation uncertainty

As at the valuation date, the valuer has considered there is market uncertainty. The valuation is current at the date of valuation only. The value assessed may change significantly and unexpectedly over a relatively short period of time and historical transactional data may not be reflective of how markets might move under differing economic, monetary and fiscal conditions. There is the potential for market conditions to move rapidly in response to changes in the control or future spread of Covid-19.

	Council 2021 \$000	Council 2020 \$000	Group 2021 \$000	Group 2020 \$000
Balance at beginning of year Gain/(loss) recognised in other Comprehensive Revenue	536,364	534,235	-	-
and Expense	75,966	2,129	-	-
Balance at end of year	612,330	536,364	-	-

Related party transactions

During the year the following receipts/(payments) were made from/(to) Port Otago Limited:

	Council 2021 \$000	Council 2020 \$000
Dividend payment made to Council	10,100	9,500
Harbour Control Centre and other costs	(60)	(60)
Other expenses	175	90

3. Revenue

Recognition and Measurement

Revenue is recognised to the extent that it is probable that the economic benefits or service potential will flow to the group and the revenue can be reliably measured, regardless of when the payment is being made.

Revenue from Non-exchange Transactions

Rates revenue is recognised as income when levied. Council levies general rates for those functions that are assessed as providing benefits to all ratepayers within each of the constituent districts and city, and levies targeted rates where functions benefit a defined group of ratepayers.

Grants and subsidies are recognised upon entitlement, as conditions pertaining to expenditure have been fulfilled.

Other fee income from non-exchange transactions is recognised when the supplies and services have been rendered.

Revenue from Exchange Transactions

Dividend income is recognised on the date of the dividend declaration.

Interest revenue is recognised on a time proportionate basis using the effective interest method.

Revenue from port services is recognised in the accounting period in which the actual service is provided.

Revenue from the rendering of services, including relating to contracts and consent application that are in progress at balance date, is recognised by reference to the stage of completion of the transaction at balance date, based on the actual service provided as a percentage of the total services to be provided.

Rental income from operating leases is recognised on a straight line basis over the term of the relevant lease. Initial direct costs incurred in negotiating and arranging an operating lease are added to the carrying amount of the leased asset and recognised as an expense on a straight-line basis over the lease term.

Fees and charges are recognised as income when supplies and services have been rendered. Fees received from the following activities are recognised as revenue from exchange transactions: resource consent processing, pest animal and plant contract work, grazing leases and licenses and enforcement work.

Rates Revenue

	Council 2021 \$000	Council 2020 \$000	Group 2021 \$000	Group 2020 \$000
comprises:				
	11,201	11,311	11,143	11,275
	15,814	15,190	15,814	15,190
	27,015	26,501	26,957	26,465

Other Revenue

	Council 2021 \$000	Council 2020 \$000	Group 2021 \$000	Group 2020 \$000
Revenue from exchange transactions				
Port revenue	-	-	60,238	76,768
Consents and regulatory fees	2,338	2,511	2,338	2,511
Regional services revenue	-	-	-	-
Investment property rental income	673	693	27,822	18,161
Other property rental income	350	363	2,784	7,140
	3,361	3,567	93,182	104,580
Revenue from non-exchange transactions				
Consents and regulatory fees	904	432	904	432
Other activity fees and charges	11,110	9,918	11,110	9,918
	12,014	10,350	12,014	10,350

4. Other Gains/(Losses)

	Notes	Council 2021 \$000	Council 2020 \$000	Group 2021 \$000	Group 2020 \$000
Unrealised net change in value of investment property and property in development	7	1,542	1,386	83,782	29,329
Gain/(loss) on disposal of investment property	,	- 1,342	-	-	1,656
Gain/(loss) on disposal of property, plant and equipment		834	53	865	77
Net change in fair value of financial assets carried at fair value through surplus or deficit		2,458	416	2,458	416
Impairment of Property, plant and equipment	6	121	(298)	(727)	(298)
Net change in fair value of derivative financial instruments classified at fair value through surplus					
or deficit (interest rate swaps)		-	-	602	(232)
Total other gains/(Losses)		4,955	1,557	86,980	30,948
Gains		4,955	1,855	87,707	31,478
Losses		-	(298)	(727)	(530)

Gains or losses on the sale of investment property and property, plant and equipment are recognised when an unconditional contract is in place, it is probable that the Group will receive the consideration due, and significant risks and rewards of ownership of assets have been transferred to the buyer.

5. Other Financial Assets

	Council 2021 \$000	Council 2020 \$000	Group 2021 \$000	Group 2020 \$000
Held for trading – carried at fair value				
Current:				
Managed funds – cash (i)	2,113	3,192	2,113	3,192
Managed funds – bonds (i)(ii)	10,108	8,741	10,108	8,741
Managed funds – equities (i)	13,092	11,503	13,092	11,503
	25,313	23,436	25,313	23,436

Other financial assets are classified on initial recognition at fair value through surplus of deficit or loans and receivables.

Loans and Receivables at Amortised Cost

Loans and receivables are subsequently measured at amortised cost using the effective interest rate method.

Financial Assets at Fair Value through Surplus of Deficit

Financial assets are classified as financial assets at fair value through surplus or deficit where the financial asset:

- Has been acquired principally for the purpose of selling in the near future;
- Is a part of an identified portfolio of financial instruments that the Council and Group manages together and has a recent actual pattern of short-term profit-taking; or
- Is a derivative that is not designated and effective as a hedging instrument.

Financial assets at fair value through surplus or deficit are stated at fair value, with any resultant gain or loss recognised in the Statement of Comprehensive Revenue and Expense. The net gain or loss is recognised in the Statement of Comprehensive Revenue and Expense and incorporates any dividend or interest earned on the financial asset. Fair value is determined in the manner described later in this note.

(i) The Council and Group have classified their managed funds held for trading. The Group holds a portfolio of floating and fixed interest deposits, bonds and equity securities that is managed externally. This classification has been determined as all assets within this category are available for trading at any point. Financial assets held for trading purposes are classified as current assets and are stated at fair value, with any resultant gain or loss recognised in the surplus/(deficit).

79

(ii) The Group holds fixed interest bonds via its managed fund portfolio, the maturity dates range between 2022-2030.

Fair Value

The fair values of financial assets and financial liabilities are determined as follows:

Level 1 – the fair value of financial assets and financial liabilities with standard terms and conditions and traded on active liquid markets is determined with reference to quoted market prices. Financial assets in this category include managed fund equities and shares in listed companies.

Level 2 – the fair value of other financial assets and financial liabilities (excluding derivative instruments) is determined in accordance with generally accepted pricing models based on discounted cash flow analysis using prices from observable current market transactions and dealer quotes for similar instruments.

Level 3 – fair value measurements are those derived from valuation techniques that include inputs for the asset or liability that are not based on observable market data (unobservable inputs).

		Cou	ıncil		Group				
	Level 1 \$000	Level 2 \$000	Level 3 \$000	Total \$000	Level 1 \$000	Level 2 \$000	Level 3 \$000	Total \$000	
2021 Financial assets at FVTSD ¹ : Other financial assets	25,313	-	-	25,313	25,313	-	-	25,313	
2020 Financial assets at FVTSD ¹ : Other financial assets	23,436	-	-	23,436	23,436	-	-	23,436	

 $^{^{\}rm 1}$ FVTSD: Fair Value through the surplus or deficit

_

6. Property, Plant and Equipment

Council 2021	Cost 1 July 2020 \$000	Additions \$000	Disposals \$000	Transfers \$000	Reclass from intangible assets \$000	Cost 30 June 2021 \$000	Accumulated Depreciation and Impairment Charges 1 July 2020 \$000	Impairment Losses Charged in Profit or Loss \$000	Depreciation Expense \$000	Accumulated Depreciation Reversed on Disposal \$000	Accumulated Depreciation and Impairment Charges 30 June 2021 \$000	Book Value 30 June 2021 \$000
Council operational assets												
Land	12,550	-	-	-	-	12,550	-	-	-	-	-	12,550
Endowment land	1,495	-	(715)	-	-	780	-	-	-	-	-	780
Buildings	7,172	111	(3)	7	-	7,287	(1,816)	-	(320)	1	(2,135)	5,152
Plant and vehicles	9,540	1,483	(272)	116	23	10,890	(5,440)	-	(1,124)	226	(6,338)	4,552
Capital work in progress	337	365	(64)	(123)	-	515	-	-	-	-	-	515
Total operational assets	31,094	1,959	(1,054)	-	23	32,022	(7,256)	-	(1,444)	227	(8,473)	23,549
Council infrastructural assets												
Floodbanks	27,548	884	-	-	-	28,432	(165)	121	-	-	(44)	28,388
Protection works	9,741	-	-	-	-	9,741	-	-	-	-	-	9,741
Structures	41,796	615	-	854	-	43,265	(18,340)	-	(850)	-	(19,190)	24,075
Drains	3,760	-	-	-	-	3,760	-	-	-	-	-	3,760
Bridges	1,509	-	(54)	-	-	1,455	(1,087)	-	(45)	47	(1,085)	370
Culverts	1,278	48	(6)	-	-	1,320	-	-	-	-	-	1,320
Transport Infrastructure &								-				
hardware	2,723	640	(2)	-	1,938	5,299	(402)		(686)	-	(1,088)	4,211
Capital work in progress	746	1,230	(300)	(854)	-	822	-	-	-	-	-	822
Total infrastructural assets	89,101	3,417	(362)	-	1,938	94,094	(19,994)	121	(1,581)	47	(21,407)	72,687
Total Council property, plant and equipment	120,195	5,376	(1,416)	-	1,961	126,116	(27,250)	121	(3,025)	274	(29,880)	96,236

Council infrastructural assets represent Flood Protection and Control Works as defined in the Local Government (Financial Reporting and Prudence) Regulations 2014. All infrastructure assets acquired during the year were constructed by Council. There were no infrastructural assets transferred to the Council from external entities. Included in the infrastructure capital disposals are assets which were vested to Dunedin City Council and general public of Otago.

IPSAS 21 Impairment of a non-cash generating assets requires an impairment assessment if there is any indication that an asset may be impaired. During the February 2020 flood, flood protection assets in the Clutha and Queenstown regions were damaged. In 2020 the book value of the damaged flood assets was impaired using the restoration cost approach. During the 2021 financial year the assets were repaired, and the impairment was reversed.

Council 2020	Cost 1 July 2019 \$000	Additions \$000	Disposals \$000	Transfers \$000	Cost 30 June 2020 \$000	Accumulated Depreciation and Impairment Charges 1 July 2019 \$000	Impairment Losses Charged in Profit or Loss \$1,000	Depreciation Expense \$000	Accumulated Depreciation Reversed on Disposal \$000	Transfers \$000	Accumulated Depreciation and Impairment Charges 30 June 2020 \$000	Book Value 30 June 2020 \$000
Council operational assets												
Land	12,545	5	-	-	12,550	-	-	-	-	-	-	12,550
Endowment land	1,495	-	-	-	1,495	-	-	-	-	-	-	1,495
Buildings	7,031	117	-	24	7,172	(1,502)	-	(314)	-	-	(1,816)	5,356
Plant and vehicles	8,822	1,478	(507)	(253)	9,540	(4,958)	-	(992)	423	87	(5,440)	4,100
Capital work in progress	407	117	(40)	(147)	337	-	-	-	-	-	-	337
Total operational assets	30,300	1,717	(547)	(376)	31,094	(6,460)	-	(1,306)	423	87	(7,256)	23,838
Council infrastructural assets												
Floodbanks	27,548	-	-	-	27,548	-	(165)	-	-	-	(165)	27,383
Protection works	9,383	-	-	357	9,741	-	-	-	-	-	-	9,741
Structures	40,042	199	-	1,555	41,796	(17,386)	(133)	(821)	-	-	(18,340)	23,457
Drains	3,760	-	-	-	3,760	-	-	-	-	-	-	3,760
Bridges	1,509	-	-	-	1,509	(1,043)	-	(45)	-	-	(1,087)	422
Culverts	1,267	15	(4)	-	1,278	-	-	-	-	-	-	1,278
Transport Infrastructure &							-					
hardware	2,298	82	-	343	2,723	(53)		(262)	-	(87)	(402)	2,320
Capital work in progress	3,276	1,674	(2,324)	(1,880)	746	-	-	-	-	-	-	746
Total infrastructural assets	89,083	1,970	(2,328)	376	89,101	(18,482)	(298)	(1,128)	-	(87)	(19,994)	69,107
Total Council property, plant and equipment	119,383	3,688	(2,875)		120,195	(24,942)	(298)	(2,433)	423		(27,250)	92,945

Council infrastructural assets represent Flood Protection and Control Works as defined in the Local Government (Financial Reporting and Prudence) Regulations 2014. All infrastructure assets acquired during the year were constructed by Council. There were no infrastructural assets transferred to the Council from external entities. Included in the infrastructure capital disposals are assets which were vested to Dunedin City Council and Aurora.

IPSAS 21 Impairment of a non-cash generating assets requires an impairment assessment if there is any indication that an asset may be impaired. During the February 2020 flood, flood protection assets in the Clutha and Queenstown regions were damaged. The book value of the damaged flood assets have been impaired using the restoration cost approach. Refer to note 25 contingent liability and contingent asset for estimated restoration costs and estimated insurance proceeds.

Group 2021	Cost 1 July 2020 \$000	Additions \$000	Disposals \$000	Transfers \$000	Reclass from intangible assets \$000	Cost 30 June 2021 \$000	Accumulated Depreciation and Impairment Charges 1 July 2020 \$000	Impairment Losses Charged in Profit or Loss \$000	Depreciation Expense \$000	Accumulated Depreciation Reversed on Disposal \$000	Transfers \$000	Accumulated Depreciation and Impairment Charges 30 June 2021 \$000	Book Value 30 June 2021 \$000
Operational assets													
Land – Council	12,550	-	-	-	-	12,550	-	-	-	-	-	-	12,550
Endowment land – Council	1,495	-	(715)	-	-	780	-	-	-	-	-	-	780
Buildings – Council	7,172	111	(3)	7	-	7,287	(1,816)	-	(320)	1	-	(2,135)	5,152
Plant and vehicles – Council	9,540	1,483	(272)	116	23	10,890	(5,440)	-	(1,124)	226	-	(6,338)	4,552
Capital work in progress – Council	337	365	(64)	(123)	-	515	-	-	-	-	-	-	515
Land – Port	36,300	-	-	-	-	36,300	-	-	-	-	-	-	36,300
Buildings and improvements – Port	86,256	3,359	(760)	-	-	88,855	(26,590)	-	(3,197)	755	-	(29,032)	59,823
Wharves and berths dredging – Port	91,030	305	-	-	-	91,335	(24,327)	(848)	(1,999)	-	-	(27,174)	64,161
Plant, equipment and vehicles – Port	116,884	4,101	(279)	-	-	120,706	(59,022)	-	(5,917)	278	-	(64,661)	56,045
Capital work in progress – Port	4,845	-	(1,093)	-	-	3,752		-	-	-	-	-	3,752
Total operational assets	366,409	9,724	(3,186)	-	23	372,970	(117,195)	(848)	(12,557)	1,260		(129,340)	243,630
Council infra-structural assets													
Floodbanks	27,548	884	-	-	-	28,432	(165)	121	-	-	-	(44)	28,338
Protection works	9,741	-	-	-	-	9,741	-	-	-	-	-	-	9,741
Structures	41,796	615	-	854	-	43,265	(18,340)	-	(850)	-	-	(19,190)	24,075
Drains	3,760	-	-	-	-	3,760	-	-	-	-	-	-	3,760
Bridges	1,509	-	(54)	-	-	1,455	(1,087)	-	(45)	47	-	(1,085)	370
Culverts	1,278	48	(6)	-	-	1,320	-	-	-	-	-	-	1,320
Transport Infrastructure & hardware	2,723	640	(2)	-	1,938	5,299	(402)	-	(686)	-	-	(1,088)	4,211
Capital work in progress – Council	746	1,230	(300)	(854)	_	822	_	_	_	-	-	-	822
Total infrastructural assets	89,101	3,417	(362)	-	1,938	94,094	(19,994)	121	(1,581)	47		(21,407)	72,687
Total Group property, plant and equipment	455,510	13,141	(3,548)		1,961	467,064	(137,189)	(727)	(14,138)	1,307		(150,747)	316,317

Group 2020	Cost 1 July 2019 \$000	Additions \$000	Disposals \$000	Transfers \$000	Reclass \$000	Cost 30 June 2020 \$000	Accumulated Depreciation and Impairment Charges 1 July 2019 \$000	Impairment Losses Charged in Profit or Loss \$000	Depreciation Expense \$000	Accumulated Depreciation Reversed on Disposal \$000	Transfers \$000	Accumulated Depreciation and Impairment Charges 30 June 2020 \$000	Book Value 30 June 2020 \$000
Operational assets													
Land – Council	12,545	5	-	-	-	12,550	-	-	-	-	-	-	12,550
Endowment land – Council	1,495	-	-	-	-	1,495	-	-	-	-	-	-	1,495
Buildings – Council	7,031	117	-	24	-	7,172	(1,502)	-	(314)	-	-	(1,816)	5,356
Plant and vehicles – Council	8,822	1,478	(507)	(253)	-	9,540	(4,958)	-	(992)	423	87	(5,440)	4,100
Capital work in progress – Council	407	117	(41)	(147)	-	337	-	-	-	-	-	-	337
Land – Port	35,281	1,019	-	-	-	36,300	-	-	-	-	-	-	36,300
Buildings and improvements – Port	72,769	14,142	(655)	-	-	86,256	(24,079)	-	(2,919)	408	-	(26,590)	59,666
Wharves and berths dredging – Port	89,634	1,404	(8)	-	-	91,030	(22,326)	-	(2,009)	8	-	(24,327)	66,703
Plant, equipment and vehicles – Port	114,523	3,506	(1,145)	-	-	116,884	(54,964)	-	(5,181)	1,123	-	(59,022)	57,862
Capital work in progress – Port	1,988	2,857	-	-	-	4,845		-			-	-	4,845
Total operational assets	344,495	24,645	(2,356)	(375)	-	366,409	(107,829)	-	(11,415)	1,962	87	(117,195)	249,214
Council infra-structural assets					-								
Floodbanks	27,548	-	-	-	-	27,548	-	(165)	-	-	-	(165)	27,383
Protection works	9,383	-	-	357	-	9,741	-		-	-	-	-	9,741
Structures	40,042	199	-	1,555	-	41,796	(17,386)	(133)	(821)	-	-	(18,340)	23,547
Drains	3,760	-	-	-	-	3,760	-		-	-	-	-	3,760
Bridges	1,509	-	-	-	-	1,509	(1,043)		(45)	-	-	(1,087)	422
Culverts	1,267	15	(4)	-	-	1,278	-		-	-	-	-	1,278
Transport Infrastructure & hardware	2,298	82	-	343	-	2,723	(53)		(262)	-	(87)	(402)	2,320
Capital work in progress – Council	3,276	1,674	(2,324)	(1,880)	-	746	_		-	-	-	-	746
Total infrastructural assets	89,083	1,970	(2,328)	375		89,101	(18,482)	(298)	(1,128)	-	(87)	(19,994)	69,107
Total Group property, plant and equipment	433,578	26,615	(4,684)			455,510	(126,311)	(298)	(12,543)	1,962	-	(137,189)	318,321

Property, Plant and Equipment

Property, plant and equipment consist of:

Operational Assets

Operational assets include:

- Council-owned land, endowment land, buildings, and plant and vehicles; and
- Port owned land, buildings and improvements, wharves and berths dredging, and plant, equipment and vehicles.

Infrastructural Assets

Infrastructural assets deliver benefits direct to the community and are associated with major flood protection and land drainage schemes. Infrastructural assets include floodbanks, protection works, structures, drains, bridges, culverts, bus hubs and shelters.

Transport infrastructure assets and hardware deliver benefits to the transport bus network in Queenstown and Dunedin.

Restricted Assets

Endowment land is vested in the Council by the Otago Regional Council (Kuriwao Endowment Lands) Act. The Act restricts disposition of this land to freeholding initiated by lessees.

(a) Cost

Land and Buildings are recorded at cost or deemed cost less accumulated depreciation and any accumulated impairment losses.

Other property, plant and equipment is recorded at cost less accumulated depreciation and any accumulated impairment losses. Cost includes expenditure that is directly attributable to the acquisition of the assets. Where an asset is acquired for no cost, or for a nominal cost, it is recognised at fair value at the date of acquisition. When significant, interest costs incurred during the period required to construct an item of property, plant and equipment are capitalised as part of the asset's total cost.

(b) Depreciation

Operational assets with the exception of land, are depreciated on a straight-line basis to write-off the cost of the asset to its estimated residual value over its estimated useful life.

Infrastructural assets including floodbanks, protection works and drains and culverts are constructions or excavations of natural materials on the land and have substantially the same characteristics as land, in that they are considered to have unlimited useful lives, and in the absence of natural events, these assets are not subject to ongoing obsolescence or deterioration of service performance, and are not subject to depreciation. Other infrastructural assets are depreciated on a straight-line basis to write off the cost of the asset to its estimated residual values over its estimated useful life.

Expenditure incurred to maintain these assets at full operating capability is charged to the surplus/(deficit) in the year incurred.

The following estimated useful lives are used in the calculation of depreciation:

Operational Assets	Life
Buildings – Council	10-50 years
Plant and vehicles – Council	3-20 years
Buildings and improvements – Port	10-50 years
Wharves – Port	15-70 years
Vessels and Floating Plant – Port	5-30 years
Plant, equipment and vehicles – Port	3-30 years

Infrastructural Assets	Life
Floodbanks	Unlimited
Protection works	Unlimited
Drains	Unlimited
Culverts	Unlimited
Structures	8-100 years
Bridges	33-100 years
Transport infrastructure and hardware	5-15 years

The estimated useful lives, residual values and depreciation method are reviewed at the end of each annual reporting period.

(c) Disposal

An item of property, plant and equipment is derecognised upon disposal or recognised as impaired when no future economic benefits are expected to arise from the continued use of the asset.

Any gain or loss arising on derecognition of the asset (calculated as the difference between the net disposal proceeds and the carrying amount of the asset) is included in the surplus/(deficit) in the period the asset is derecognised.

Critical Judgements and Assumptions

(a) Council and Group

The Council owns a number of properties that are held for service delivery objectives as part of the Council's various flood protection schemes. The receipt of market-based rental from these properties is incidental to holding these properties. These properties are accounted for as property, plant and equipment.

(b) Group only

Port Otago Limited owns a number of properties that are classified and accounted for as property, plant and equipment rather than investment property if the property is held to meet the strategic purposes of the port, or to form part of buffer zones to port activity, or to assist the provision of port services, or to promote or encourage the import or export of goods through the port.

Impairment

At each reporting date, the Council and Group reviews the carrying amounts of its tangible and intangible assets to determine whether there is any indication that those assets have suffered an impairment loss. If any such indication exists, the recoverable amount of the asset is estimated in order to determine the extent of the impairment loss (if any). Where the asset does not generate cash flows that are independent from other assets, the Council and Group estimates the recoverable amount of the cash-generating unit to which the asset belongs. An impairment loss is recognised in the surplus or deficit whenever the carrying amount of the asset or its cash-generating unit exceeds its recoverable amount.

Useful Lives and Residual Values

At each balance date, the Group reviews the useful lives and residual values of its property, plant and equipment. Assessing the appropriateness of useful lives and residual value estimates of property, plant and equipment requires the Group to consider a number of factors, such as the physical condition of the asset, expected period of use of the asset by the Group, and expected disposal proceeds from the future sale of the asset.

An incorrect estimate of the useful life or residual value will impact on the depreciable amount of an asset, therefore impacting on the depreciation expense recognised in the surplus/(deficit), and carrying amount of the asset in the Statement of Financial Position. The Group minimises the risk of this estimation uncertainty by physical inspection of assets, asset replacement programmes and analysis of prior asset sales. The Group has not made significant changes to past assumptions concerning useful lives and residual values.

86

7. Investment Property

	Note	Council 2021 \$000	Council 2020 \$000	Group 2021 \$000	Group 2020 \$000
Balance at beginning of year		14,948	13,562	393,437	347,682
Acquisitions		-	-	-	-
Subsequent capital expenditure		-	-	10,328	16,059
Interest capitalised		-	-	190	394
Disposals		-	-	-	(426)
Net movement in incentives		-	-	121	(57)
Net movement in prepaid leasing costs		-	-	171	107
Transfer to property held for sale	8	-	-	-	(2,719)
Transfer to investment property inventories	9	-	-	7,751	-
Transfer from investment property inventories	9	-	-	-	3,068
Net gain/(loss) from fair value adjustments	4	1,542	1,386	83,782	29,329
Balance at end of year		16,490	14,948	495,780	393,437

Valuation Analysis	Council 2021 \$000	Council 2020 \$000	Group 2021 \$000	Group 2020 \$000
Valued at 30 June balance date as determined by:				
Jones Lang LaSalle	-	-	55,371	173,994
CVAS (NZ) Limited (Colliers)	-	-	182,075	204,495
Savills (NZ) Limited (Savills)	-	-	208,725	-
CBRE Limited (CBRE)	-	-	31,900	-
Tay and Tay Limited	16,490	14,948	16,490	14,948
	16,490	14,948	494,561	393,437
Plus: investment property under construction and carried				
at cost	-	-	1,219	-
	16,490	14,948	495,780	393,437

Investment property is property held to earn rentals and/or for capital appreciation. Investment property is measured initially at cost and subsequently at fair value. Gains or losses arising from changes in the fair value of investment property are reported in the surplus/(deficit) in the period in which they arise.

Subsequent expenditure is charged to the asset's carrying amount only when it is probable that future economic benefits associated with the item will flow to the Group and the cost of the item can be measured reliably. The fair value of investment property reflects the Director's assessment of the highest and best use of each property and, amongst other things, rental income, from current leases and assumptions about rental income from future leases in light of current market conditions. The fair value also reflects the cash outflows that could be expected in respect of the property.

No depreciation or amortisation is provided for on investment properties. However, for tax purposes, depreciation is claimed on building fit-out and a deferred tax liability is recognised where the building component of the registered building exceeds the tax book value of the building. The deferred tax liability is capped at the amount of depreciation that has been claimed on each building. Gains or losses on the disposal of investment properties are recognised in the surplus/(deficit) in the period in which the risks and rewards of the investment property have been fully transferred to the purchaser.

Borrowing costs are capitalised if they are directly attributable to the acquisition or construction of a qualifying property. Capitalisation of borrowing costs will continue until the asset is substantially ready for its intended use. The rate at which borrowing costs are capitalised is determined by reference to the weighted average borrowing costs and the average level of borrowings.

Due to the uncertainty related to the COVID-19 pandemic the investment property value may change unexpectedly over a relatively short time (including as a result of factors that the Valuer could not reasonably have been aware of as at the date of valuation). The valuations have been determined at 30 June 2021 based on a certain set of assumptions used by the valuers, however these could change in a short period due to ongoing property market transactions.

Critical Judgements

Fair Value of Property Portfolio Assets (includes investment property, property held for sale and property in development)

The fair value of the Council's and Group's investment property at 30 June 2021 requires estimation and judgement and has been arrived at on the basis of valuations carried out at that date by independent registered valuers who conform with the New Zealand Property Institute Practice Standards. The valuers have extensive market knowledge in the types of investment properties owned by the Council and Group.

The fair value was determined using valuation techniques via a combination of the following approaches:

- Direct Capitalisation: The subject property rental is divided by a market derived capitalisation rate to assess the market value of the asset. Further adjustments are then made to the market value to reflect under or over renting, additional revenue and required capital expenditure.
- Discounted Cash Flow: Discounted cash flow projections for the subject property are based on estimates of future cash flows, supported by the terms of any existing lease and by external evidence such as market rents for similar properties in the same location and condition, and using discount rates that reflect current market assessments of the uncertainty in the amount and timing of the cash flows.
- Sales Comparison: The subject property is related at a rate per square metre as a means of comparing
 evidence. In applying this approach a number of factors are taken into account, such as but not limited to,
 size, location, zoning, contour, access, development potential / end use, availability of services, profile and
 exposure, current use of surrounding properties, geotechnical and topographical constraints.

Significant inputs used together with the impact on fair value of a change in inputs:

	Cou Range of Significa Inp	int Unobservable	Group Range of Significant Unobservable Inputs		
Market capitalisation rate (%) (i)	4.65%	6.0%	4.0%	7.8%	
Market rental (\$ per Sqm) (ii)	\$48	\$203	\$10.50	\$456	
Discount rate (%) (iii)	6.75%	8.0%	5.8%	9.3%	
Rental growth rate (%) (iv)	2.0%	25%	1.6%	25%	
Terminal capitalisation rate (%) (v)	5%	6.5%	4.0%	8.0%	
Profit and risk rate (vi)	N/A	N/A	5.0%	5.0%	
Development sell down period (years) (vii)	N/A	N/A	2	2	

- (i) The capitalisation rate applied to the market rental to assess a property's value, determined through similar transactions taking into account location, weighted average lease term, size and quality of the property.
- (ii) The valuer assessment of the net market income that a property is expected to achieve under a new arm's length leasing transaction.
- (iii) The rate applied to future cash flows relating transactional evidence from similar properties.
- (iv) The rate applied to the market rental over the future cash flow projection.
- (v) The rate used to assess the terminal value of the property.
- (vi) The rate providing an allowance for the risks and uncertainties associated with similar activities in conjunction with current market conditions.
- (vii) The length of time in years anticipated to complete the sell down of developed land.

8. Property Held for Sale

	Note	Council 2021 \$000	Council 2020 \$000	Group 2021 \$000	Group 2020 \$000
Balance at beginning of year		-	-	-	2,105
Transfer from (to) investment property	7	-	-	-	2,719
Disposals		-	-	-	(4,824)
Balance at end of year		-	-	-	-

Property classified as held for sale is measured at:

- · Fair value for items transferred from investment property, and
- Fair value less estimated costs of disposal, measured at time of transfer, for items transferred from property, plant and equipment.

Property is classified as held for sale if the carrying amount will be recovered through a sales transaction rather than through continuing use. This condition is regarded as met only when the sale is highly probable and the property is available for immediate sale in its present state. There must also be an expectation of completing the sale within one year from the date of classification. Property is not depreciated nor amortised while it is classified as held for sale.

9. Investment Property Inventories

	Note	Council 2021 \$000	Council 2020 \$000	Group 2021 \$000	Group 2020 \$000
Balance at beginning of year		-	-	27,554	28,829
Transfer (to) from investment property	7	-	-	(7,751)	-
Transfer (to) from property held for sale	8	-	-	-	-
Transfer to investment property	7	-	-	-	(3,068)
Land acquired from joint venture partner		-	-	2,499	-
Disposals		-	-	(1,640)	(6,974)
Subsequent capital expenditure		-	-	833	8,594
Interest capitalised		-	-	-	173
Balance at end of year			_	21.495	27.554

	Council 2021 \$000	Council 2020 \$000	Group 2021 \$000	Group 2020 \$000
Comprising				
Developed land for sale	-	-	21,371	21,720
Units and warehouse developments	-	-	124	5,834
	-	-	21,495	27,554

Transfers to investment property from investment property inventories occur when there is a change in use evidenced by the commencement of a development with a view to sale. Future development stages that have not yet commenced and are being held for capital appreciation are accounted for in investment property.

Investment property inventories are accounted for as inventory and initially recognised at deemed cost represented by the fair value at the time of commencement of the development. Further costs directly incurred through development activities are capitalised to the cost of the investment property inventories.

Investment property inventories are valued annually and are measured at the lower of cost and fair value. Where costs exceed the fair value of the investment property inventories the resulting impairments are included in the Income Statement in the period in which they arise.

Developed Land for Sale

The \$21.4 million carrying value at balance date reflects the cost of 10.4 hectares of developed land for sale. In their June 2021 valuation, Jones Lang LaSalle stated a net realisable value of \$33.2 million for this land on hand. At June 2020, the \$21.7 million carrying value of developed land reflects the Groups 11.1 hectare share of the developed land. Jones Lang LaSalle stated a net realised value for the Groups share of developed land on hand at June 2020 of \$31.7 million.

10. Intangible Assets

	Council Computer Software \$000	Council Total \$000	Group Computer Software \$000	Group Resource Consents \$000	Group Total \$000
Gross carrying amount					
Balance at 30 June 2019 Additions	7,167 302	7,167 302	7,579 183	5,641 4	20,387 489
Capital WIP additions Capital WIP write off Transfer to complete asset Disposals	1,136 (15) (200) (32)	1,136 (15) (200) (32)	- - - - (30)	- - -	1,136 (15) (200) (62)
Balance at 30 June 2020	8,358	8,358	7,732	5,645	21,735
Additions Capital WIP additions Capital WIP write off Transfer to complete asset Transfer to Property plant and	1,070 40 - (941)	1,070 40 - (941)	914	4 - -	1,988 40 - (941)
equipment Write off to statement of comprehensive income	(1,961) (686)	(1,961) (686)	-	-	(1,961) (686)
Balance at 30 June 2021	5,880	5,880	8,646	5,649	20,175
Accumulated amortisation and impairment					
Balance 30 June 2019 Amortisation expense Disposals	(3,283) (408) 32	(3,283) (408) 32	(5,895) (563) 30	(1,430) (257) -	(10,608) (1,228) 62
Balance 30 June 2020 Amortisation expense Disposals	(3,659) (335) 2	(3,659) (335) 2	(6,428) (546)	(1,687) (255) -	(11,774) (1,136) 2
Balance at 30 June 2021 Net book value	(3,992)	(3,992)	(6,974)	(1,942)	(12,908)
As at 30 June 2021	1,888	1,888	1,672	3,707	7,267
As at 30 June 2020	4,699	4,699	1,304	3,958	9,961

The cost of acquiring an intangible asset is amortised from the date the asset is ready for use on a straight-line basis over the periods of expected benefit.

Computer Software

Computer software assets are stated at cost, less accumulated amortisation and impairment. The amortisation periods range from ${\bf 1}$ to ${\bf 5}$ years.

Resource Consents

For resource consents the amortisation periods range from 3 to 25 years. Where the periods of expected benefit or recoverable values have diminished, due to technological change or market conditions, amortisation is accelerated or the carrying value is written down.

Resource consents relate to the granting of the consents which will allow Port Otago Limited to deepen to 15 metres and widen the channel in Otago Harbour so larger ships will be able to call at Port Chalmers. Consents were granted in January 2013 and were activated in March 2015. Amortisation of the carrying amounts commenced on the activation of the consents and will be amortised over the life of the consents which is either 3 years or 20 years. An additional 25 year consent was granted in June 2017 to undertake maintenance dredging and disposal of dredge spoil.

Impairment

At each reporting date, the Council and Group reviews the carrying amounts of intangible assets to determine whether there is any indication that those assets have suffered an impairment loss. If any such indication exists, the recoverable amount of the asset is estimated in order to determine the extent of the impairment loss (if any). Where the asset does not generate cash flows that are independent from other assets, the Council and Group estimates the recoverable amount of the cash-generating unit to which the asset belongs.

11. Schedule of Depreciation and Amortisation

	None	Council 2021	Council 2020	Group 2021	Group 2020
	Notes	\$000	\$000	\$000	\$000
Depreciation of property, plant and equipment	6	3,025	2,433	14,138	12,543
Amortisation of intangible assets	10	335	408	1,136	1,227
Amortisation of leasing costs		-	-	121	85
		3,360	2,841	15,395	13,855

Depreciation and Amortisation by Activity (Council Only)

	Notes	Actual 2020/2021 \$000	Annual Plan 2020/21 \$000	Actual 2019/20 \$000	Annual Plan 2019/20 \$000
	Notes	3000	3000	3000	3000
Environment		235	271	225	234
Regional Leadership		11	-	47	-
Regulatory		164	206	211	212
Flood Protection and Control Works		863	898	843	831
Safety and Hazards		19	13	15	20
Transport		700	282	271	72
Corporate		1,368	1,297	1,229	1,163
		3,360	2,967	2,841	2,532

12. Trade and Other Receivables

	Council 2021 \$000	Council 2020 \$000	Group 2021 \$000	Group 2020 \$000
Trade and other receivables from exchange transactions				
Trade receivables (i) Provision for doubtful debts	2,270 (103)	5,132 (86)	13,329 (348)	20,353 (197)
	2,167	5,046	12,981	20,156
Sundry accruals	-	97	-	97
Goods and Services Tax receivable	298	290	298	290
	2,465	5,433	13,279	20,543
Trade and other receivables from non- exchange transactions				
Trade receivables (i) Provision for doubtful debts	4,754 (12)	2,222 (18)	4,753 (12)	2,222 (18)
	4,742	2,204	4,741	2,204
Accrued Income Goods and Services Tax receivable	1,111 -	1,775 -	1,111	1,775
	5,853	3,979	5,852	3,979
Total	8,318	9,412	19,131	24,522

⁽i) Trade receivables are non-interest bearing and generally on monthly terms.

Trade and other receivables that have fixed or determinable payments that are not quoted in an active market are classified as 'loans and receivables'. Loans and receivables are measured at amortised cost using the effective interest method less impairment.

Trade and other receivables are recognised initially at fair value and subsequently measured at amortised cost using the effective interest method, less provision for impairment. A provision for doubtful debts is established when there is objective evidence that the Council or Group will not be able to collect all amounts due according to the original terms of the receivables. The amount of the provision is the difference between the asset's carrying amount and the present value of estimated future cash flows, discounted at the effective interest rate. The amount of the provision is expensed in the surplus/(deficit).

13. Trade and Other Payables

	Council 2021 \$000	Council 2020 \$000	Group 2021 \$000	Group 2020 \$000
Trade payables for Exchange transactions (i)	11,519	6,548	14,042	10,623
Other accrued charges	5,512	3,770	9,938	7,803
Property deposits received		-	-	-
	17,031	10,318	23,980	18,426

(i) The average credit period on purchases is 30 days.

Trade payables and other accounts payable are recognised when the Council and Group becomes obliged to make future payments resulting from the purchase of goods and services. Trade and other payables are initially recognised at fair value and are subsequently measured at amortised cost, using the effective interest method.

14. Employee Entitlements

	Council 2021 \$000	Council 2020 \$000	Group 2021 \$000	Group 2020 \$000
Accrued salary and wages	266	145	933	1,356
Annual leave	1,855	1,648	5,230	6,013
Long service leave	-	-	919	1,016
Retiring allowances	22	22	59	64
Sick leave	-	-	130	108
	2,143	1,815	7,271	8,557
Disclosed in the financial statements as:				
Current	2,143	1,815	6,315	7,500
Non-current	-	-	956	1,057
	2,143	1,815	7,271	8,557

Provision is made for benefits accruing to employees in respect of wages and salaries, annual leave, long service leave, and sick leave when it is probable that settlement will be required and they are capable of being measured reliably.

Provisions made in respect of employee benefits expected to be settled within 12 months, are measured at their nominal values using the remuneration rate expected to apply at the time of settlement.

Provisions made in respect of employee benefits which are not expected to be settled within 12 months are measured as the present value of the estimated future cash outflows to be made by the Council and Group in respect of services provided by employees up to reporting date.

15. Borrowings and Finance Costs

15 (a) Borrowings

	Council 2021 \$000	Council 2020 \$000	Group 2021 \$000	Group 2020 \$000
Secured – at amortised cost				
Bank borrowings			79,090	72,290
			79,090	72,290
Analysed as:				
Current			5,240	5,140
Non-current			73,850	67,150
			79,090	72,290

Borrowings are recognised initially at fair value. Subsequent to initial recognition, borrowings are stated at amortised cost, with any difference between cost and redemption value being recognised in the Income Statement over the period of the borrowings, using the effective interest method.

The carrying amount of borrowings reflects fair value as the borrowing finance rates approximate market rates.

The Group has a \$81 million Short Term Advances Facility with ANZ Bank New Zealand Limited which the Group may draw from for terms ranging from call to the termination of the agreement, which is 1 July 2023 (2020: 1 July 2022). In addition the Group has a \$29 million Commercial Flexi Facility with ANZ Bank New Zealand Limited which is subject to an annual review. The next review is due on 30 June 2022 (2020: 30 June 2021).

The security for advances is a cross guarantee and indemnity between Port Otago Limited, Chalmers Properties Limited and Te Rapa Gateway Limited in favour of the lender, general security agreement over the assets of Port Otago Limited and Chalmers Properties Limited and registered first-ranking mortgages over land.

15 (b) Finance Costs

	Notes	Council 2021 \$000	Council 2020 \$000	Group 2021 \$000	Group 2020 \$000
iterest on loans		-	-	2,798	3,283
pitalised borrowing costs her		-	-	(190)	(567)
		-	-	-	-
		-	_	2,608	2.716

Borrowing costs directly attributable to the acquisition and/or construction of property, plant and equipment and long-term investment property development projects are capitalised as part of the cost of those assets. Other borrowing costs are expensed in the period in which they are incurred.

16. Reserves

COUNCIL	Available for Sale Revaluation Reserve \$000	Asset Replace- ment Reserve \$000	Emergency Response Reserve \$000	Kuriwao Endowment Reserve \$000	Asset Revaluation Reserve \$000	Water Manage- ment Reserve \$000	Building Reserve \$000	Environmental Enhancement Reserve	Total Reserves \$000
Opening balance 1 July 2019	514,235	5,034	4,325	6,472	11,501	875	13,105	74	555,621
Transfers in: Transfers from general rate equity Interest received Revaluation gain	2,129	1,183 119 -	111	121 164 -	1,386	- 22 -	337	250 3 -	1,554 756 3,515
	2,129	1,302	111	285	1,386	22	337	253	5,825
Transfers out: Transfers to general rate equity Transfers to targeted rate equity	-	(2,580) -	- (535)	(110) (250)		- -	(2) -	(319) -	(3,011) (785)
	-	(2,580)	(535)	(360)	-	0	(2)	(319)	(3,796)
Closing balances 30 June 2020	516,364	3,756	3,901	6,397	12,887	897	13,440	8	557,650
Transfers in: Transfers from general rate equity Transfers from targeted equity Interest received Revaluation gain	- - - 75,966	1,702 - 34	- 535 40 -	878 - 68 -	- - - 1,542	- - 8	- - 133	250 - 1 -	2,830 535 285 77,508
	75,966	1,736	575	946	1,542	8	133	251	81,158
Transfers out: Transfers to general rate equity Transfers to targeted rate equity	- -	(2,555)	-	(131) (250)	- - -			(250)	(2,936) (250)
	-	(2,555)	•	(381)	-	-		(250)	(3,186)
Closing balances 30 June 2021	592,330	2,937	4,476	6,962	14,429	905	13,573	9	635,622
Closing balances 30 June 2020	516,364	3,756	3,901	6,397	12,887	897	13,440	8	557,560

GROUP	Available for Sale Revaluation Reserve \$000	Asset Replace- ment Reserve \$000	Emergency Response Reserve \$000	Kuriwao Endowment Reserve \$000	Asset Revaluation Reserve \$000	Water Management Reserve \$000	Building Reserve \$000	Environmental Enhancement Reserve	Hedging Reserve \$000	Total Reserves \$000
Opening balances at 1 July 2019	-	5,034	4,325	6,472	246,159	875	13,105	74	(1,565)	274,479
Transfers in: Transfers from general rate equity Interest received Revaluation gain Change in fair value of interest rate swaps	- - -	1,183 119 -	- 111 -	121 164 -	29,329	- 22 -	- 337 -	250 3 -	- - - (654)	1,554 756 29,329 (654)
sinaps										
	-	1,302	111	285	29,329	22	337	253	(654)	30,985
Transfers out: Transfers to general rate equity Transfers to targeted rate equity Deferred tax arising on fair value movement	- - -	- (2,580) -	- (535) -	(110) (250)	-	-	(2) - -	(319)	183	(431) (3,182)
Realised on sale of assets	_	_	_	_	_	_	_	_	_	_
realised off sale of assets		()	()	()			(2)	()		()
	•	(2,580)	(535)	(360)	-	-	(2)	(319)	183	(3,613)
Closing balances 30 June 2020	-	3,756	3,901	6,397	275,488	897	13,440	8	(2,036)	301,851
Transfers in: Transfers from general rate equity Transfers from targeted rate equity Interest received Revaluation gain Change in fair value of interest rate swaps		1,702 - 34 -	- 535 40 -	878 - 68 -	- - 83,782 -	- - 8 -	- 133 -	250 - 1 -	- - - - 2,220	2,830 535 285 83,782 2,220
		1,736	575	946	83,782	8	133	251	2,220	89,652
Transfers out: Transfers to general rate equity Transfers to targeted rate equity Deferred tax arising on fair value movement		(2,555) - -	- -	(131) (250)	-	-	- - -	(250)	(622)	(2,936) (250) (622)
Realised on sale of assets	-	-	-	-	-	-	-	-	(022)	(622)
	-	(2,555)	-	(381)	-	-	-	(250)	(622)	(3,808)
Closing balances 30 June 2021	-	2,937	4,476	6,962	359,270	905	13,573	9	(438)	387,695

Restricted and Council Created Reserves

Restricted reserves are a component of equity generally representing a particular use to which various parts of equity have been assigned. Reserves may be legally restricted or created by the Council.

Restricted reserves are those subject to specific conditions accepted as binding by the Council and which may not be revised by the Council without reference to the Courts or a third party. Transfers from these reserves may be made only for certain specified purposes or when certain specified conditions are met.

Also included in restricted reserves are reserves restricted by Council decision. The Council may alter them without references to any third party or the Courts. Transfers to and from these reserves are at the discretion of the Council.

Available-for-Sale Revaluation Reserve

The available-for-sale revaluation reserve arises on the revaluation of the shares in subsidiary (Council only) and shares in listed companies (Group).

Asset Replacement Reserve

This reserve represents funds held for the replacement of Council operational assets.

Emergency Response Reserve

This reserve is separately funded to enable Council to respond appropriately to emergency situations.

Kuriwao Endowment Reserve - Restricted

This reserve represents the accumulation of net income from Kuriwao Endowment land less any distribution of that income. The reserve is available to fund works for the benefit of the Lower Clutha District.

Asset Revaluation Reserve

This reserve arises on the revaluation of investment property.

Water Management Reserve

The purpose of this reserve is to provide funding for water management initiatives in Otago.

Hedging Reserve

This reserve comprises the effective portion of the cumulative net change in the fair value of cash flow hedging instruments relating to interest payments that have not yet occurred.

Building Reserve

The purpose of this reserve is to set aside funding for a new head office for the Council.

Environmental Enhancement Reserve

The purpose of this reserve is to provide funding for the maintenance or enhancement of areas of the natural environment within the Otago region.

17 (a) Public Equity

			Group
			2020
\$000	\$000	\$000	\$000
72,647	72,482	340,758	327,479
(8,354)	(4,006)	76,030	37,051
40.000		40.000	40.545
			40,515 110
			2,580
2,333	2,300	2,333	2,300
-	_	-	-
250	319	250	319
-	2	-	2
52,919	43,526	52,919	43,526
(48,260)	(35,659)	(48,260)	(35,659)
(946)	(285)	(946)	(285)
* : :		* 1	(1,302)
(575)	(111)	(575)	(111)
			(29,329)
			(22)
			(337)
(250)	(253)	(250)	(253)
-	_	-	-
(53,451)	(39,355)	(135,692)	(67,298)
63,761	72,647	334,015	340,758
47,884	51,955	47,884	51,955
48,260	35,659	48,260	35,659
250	250	250	250
-	535	-	535
48,510	36,444	48,510	36,444
(49,983)	(40,515)	(49,983)	(40,515)
(49,983)	(40,515)	(49,983)	(40,515)
46,411	47,884	46,411	47,884
120,531	124,437	388,642	379,434
120,531 (8,354)	124,437 (4,006)	388,642 79,064	379,434 37,051
·	·	·	•
	(8,354) 49,983 131 2,555	2021 2020 \$000 \$000 72,647 72,482 (8,354) (4,006) 49,983 40,515 131 110 2,555 2,580 - - 250 319 - 2 52,919 43,526 (48,260) (35,659) (946) (285) (1,736) (1,302) (575) (111) (1,542) (1,386) (9) (22) (133) (337) (250) (253) - - (53,451) (39,355) 63,761 72,647 47,884 51,955 48,260 35,659 250 250 - 535 48,510 36,444 (49,983) (40,515)	2021 2020 2021 \$000 \$000 \$000 72,647 72,482 340,758 (8,354) (4,006) 76,030 49,983 40,515 49,983 131 110 131 2,555 2,580 2,555 - - - 250 319 250 - 2 - 52,919 43,526 52,919 (48,260) (35,659) (48,260) (946) (285) (946) (1,736) (1,302) (1,736) (1,542) (1,386) (83,783) (9) (22) (9) (133) (337) (133) (250) (253) (250) - - - (53,451) (39,355) (135,692) 63,761 72,647 334,015 47,884 51,955 47,884 48,260 35,659 48,260 2

Equity is the community's interest in the Council and Group and is measured as the difference between total assets and total liabilities. Equity is disaggregated and classified into a number of reserves.

Reserves are a component of equity generally representing a particular use to which various parts of equity have been assigned. Reserves may be legally restricted or created by Council.

17 (b) Public Equity Targeted Rates – Reserve Movements

		Council and	Group - 2021			Council and G	Group – 2020	
	Opening balance 1 July 2020 \$000	Transfers in \$000	Transfers out \$000	Closing balance 30 June 2021 \$000	Opening balance 1 July 2019 \$000	Transfers in \$000	Transfers out \$000	Closing balance 30 June 2020 \$000
Targeted Rating District Equity								
River Management Reserves								
Central Otago River Management	460	313	(339)	434	395	315	(248)	460
Clutha River Management	183	332	(332)	183	38	333	(188)	183
Dunedin River Management	1,462	268	(350)	1,380	1,479	287	(304)	1,462
Queenstown River Management	745	176	(214)	707	684	170	(109)	745
Waitaki River Management	512	407	(390)	529	222	411	(121)	512
Wanaka River Management	571	209	(1,054)	(274)	571	234	(234)	571
Shotover Delta Flood Mitigation	204	84	(39)	249	133	86	(15)	204
Stoney Creek	152	2	-	154	148	4	-	152
Flood and Drainage scheme reserves								
Alexandra Flood Protection	146	96	(186)	56	231	99	(184)	146
East Taieri Drainage	346	658	(550)	454	199	485	(338)	346
Leith Flood Protection	(15,734)	1,614	(856)	(14,976)	(14,665)	1,629	(2,698)	(15,734)
Lower Clutha Flood and Drainage	(101)	3,256	(3,842)	(687)	(197)	1,639	(1,543)	(101)
Lower Taieri Flood Protection	955	1,577	(1,195)	1,337	632	839	(516)	955
Lower Waitaki Flood Protection	4	203	(213)	(6)	(9)	162	(149)	4
Tokomairiro Drainage	244	144	(145)	243	150	129	(35)	244
West Taieri Drainage	(1,926)	889	(872)	(1,909)	(1,844)	664	(746)	(1,926)
Other Reserves								
Clean Heat Clean Air	47	-	(47)	-	209	3	(165)	47
Dunedin Transport Services	(4,504)	18,792	(20,777)	(6,489)	(2,539)	16,030	(17,995)	(4,504)
Queenstown Transport Services	(359)	8,029	(8,513)	(843)	(188)	7,096	(7,267)	(359)
Rural Water Quality	1,189	696	(271)	1,614	509	1,167	(487)	1,189
Dairy Monitoring	80	192	(198)	74	74	190	(184)	80
Wilding Pines	(205)	6,030	(6,114)	(289)	(144)	1,892	(1,953)	(205)
Emergency Management	(669)	2,852	(2,617)	(434)	(63)	2,564	(3,170)	(669)
Lake Hayes Restoration	(365)	-	(4)	(369)	(372)	16	(9)	(365)
Infrastructural Assets	64,447	1,691	(865)	65,273	66,304	-	(1,857)	64,447
	47,884	48,510	(49,983)	46,411	51,955	36,444	(40,515)	47,884

River Management Reserves

Targeted rating is used to fund river management works across the city and districts within Otago.

Flood and Drainage Scheme Reserves

Targeted rating is used to fund the costs associated with maintaining the level of flood and drainage protection provided by these schemes.

Transport Reserves

Targeted rating is used in Dunedin and Queenstown to fund the Council's costs associated with the provision of bus services.

Clean Heat Clear Air Reserve

The purpose of this reserve is to fund costs associated with the provision of funding associated with the improvement of insulation and heating in homes located within the targeted rating district.

Schedule of Internal Borrowing for Public Equity Targeted Rates - Reserve

Council 2021	Amount borrowed as at 30 June 2020 \$000	Funds borrowed during the year \$000	Funds repaid during the year \$000	Interest charged \$000	Amount borrowed as at 30 June 2021 \$000
Flood Protection and Control Works	17,761	5,590	(5,962)	194	17,583
Environment	570	6,111	(6,030)	7	658
Safety and Hazards	669	2,608	(2,852)	6	431
Transport	4,863	29,224	(26,822)	67	7,332
	23,863	43,533	(41,666)	274	26,004

Council 2020	Amount borrowed as at 30 June 2019 \$000	Funds borrowed during the year \$000	Funds repaid during the year \$000	Interest charged \$000	Amount borrowed as at 30 June 2020 \$000
Flood Protection and Control Works	16,706	4,555	(3,932)	432	17,761
Environment	516	1,949	(1,908)	13	570
Community	9	149	(162)	0	(4)
Safety and Hazards	63	3,161	(2,564)	9	669
Transport	2,727	25,167	(23,126)	90	4,863
	20,021	34,981	(31,692)	544	23,859

18. Income Taxes

Income Tax Recognised in Statement of Comprehensive Revenue and Expense

		Council 2021	Council 2020	Group 2021	Group 2020
	Notes	\$000	\$000	\$000	\$000
Income tax (expense)/benefit comprises:					
Current year – current tax		-	-	(4,914)	(6,885)
Current year – deferred tax		100	101	(2,035)	667
Prior period adjustment current tax		-	-	7	(108)
Prior period adjustment deferred tax		-	-	-	-
Income tax (expense)/benefit reported in the Statement of Comprehensive Revenue and					
Expense		100	101	(6,942)	(7,444)
The prima facie income tax expense on pre-tax accounting surplus reconciles to the income tax expense in the financial statements as follows:					
Surplus/(deficit) before income tax Imputation credits		(8,454) -	(4,107) -	82,972 -	44,495 -
		(8,454)	(4,107)	82,972	44,495
Income tax expense (credit) calculated at 28%		(2,367)	(1,150)	23,232	12,459
Non-deductible expenses		23,807	19,141	23,856	19,178
Non-assessable income		(18,712)	(15,429)	(40,348)	(15,950)
Unrealised change in investment property		-	-	(100)	(6,998)
Deferred tax expense relating to the origination					(000)
and reversal of temporary differences		-	-	92	(326)
Prior period adjustment Imputation credits utilised		- (2,828)	- (2,660)	210 -	(919)
Income tax expense (credit)		(100)	(101)	6,942	7,444

Council entered into an agreement for the Council to transfer 2020 tax year losses to its subsidiary Port Otago Limited. In conjunction with the tax loss transfer of \$257,857 (2020 tax year: \$359,850), by way of a tax loss offset, Port Otago Limited made a subvention payment of \$100,278 (2020 tax year: \$100,758) to the Council.

The tax expense represents the sum of the tax currently payable and deferred tax, except to the extent that it relates to items recognised directly in equity, in which case the tax expense is also recognised in equity.

Current tax payable is based on taxable profit for the period. Taxable profit differs from net surplus/(deficit) before tax, as reported in the Statement of Comprehensive Revenue and Expense, because it excludes items of income or expense that are taxable or deductible in other years and it further excludes items that are never taxable or deductible. The Council's and Group's liability for current tax is calculated using tax rates that have been enacted by the balance sheet date.

Deferred Tax Balances

Deferred tax comprise taxable and deductible temporary differences arising from the following:

COUNCIL 2021	Council Opening Balance \$000	Council Charged to Surplus/(Deficit) \$000	Council Charged to other Comprehensive Revenue and Expense \$000	Council Closing Balance \$000
Gross deferred tax asset: Tax losses	101	(3)	-	98
	101	(3)	-	98

COUNCIL 2020 Gross deferred tax asset:	Council Opening Balance \$000	Council Charged to Surplus/(Deficit) \$000	Council Charged to Other Comprehensive Revenue and Expense \$000	Council Closing Balance \$000
Tax losses	98	-	-	98
	98	-	-	98
GROUP 2021	Group Opening Balance \$000	Group Charged to Surplus/(Deficit) \$000	Group Charged to Other Comprehensive Revenue and Expense \$000	Group Closing Balance \$000
Gross deferred tax liability: Other financial assets Property, plant and equipment Investment property Other	(854) 11,365 5,110 (1,874)	169 (606) 2,199 273	622 - - -	(64) 10,759 7,309 (1,600)
	13,747	2,035	622	16,404
GROUP 2020	Group Opening Balance \$000	Group Charged to Surplus/(Deficit) \$000	Group Charged to Other Comprehensive Revenue and Expense \$000	Group Closing Balance \$000
Gross deferred tax liability: Other financial assets Property, plant and equipment Investment property Other	(606) 12,498 4,559 (1,854)	(65) (1,133) 551 (20)	(183) - - -	(854) 11,365 5,110 (1,874)
	14,597	(667)	(183)	13,747

Deferred tax is the tax expected to be payable or recoverable on differences between the carrying amounts of assets and liabilities in the financial statements and the corresponding tax bases used in the computation of taxable profit. Deferred tax liabilities are generally recognised for all taxable temporary differences and deferred tax assets are recognised to the extent that it is probable that taxable profits will be available against which deductible temporary differences can be utilised.

Such assets and liabilities are not recognised if the temporary difference arises from goodwill or from initial recognition (other than in a business combination) of other assets and liabilities in a transaction that affects neither the tax profit nor the accounting profit.

Deferred tax assets and liabilities are measured at the tax rates that are expected to apply to the period(s) when the asset and liability giving rise to them are realised or settled, based on tax rates (and tax laws) that have been enacted or substantively enacted by reporting date. The measurement of deferred tax liabilities and assets reflects the tax consequences that would follow from the manner in which the Council and Group expects, at the reporting date, to recover or settle the carrying amount of its assets and liabilities.

Current and deferred tax is recognised as an expense or income in the surplus/(deficit), except when it relates to items credited or debited directly to equity, in which case the deferred tax is also recognised directly in equity.

Imputation Credit Account Balances

	Group	Group
	2021	2020
	\$000	\$000
ce at end of year	47,693	45,993

Imputation credit balances available directly and indirectly to the Council through subsidiaries are \$47,791,000 as at 30 June 2021, and \$46,091,000 as at 30 June 2020.

19. Other Expenses

	Notes	Council 2021 \$000	Council 2020 \$000	Group 2021 \$000	Group 2020 \$000
Net bad and doubtful debts		16	43	16	59
Donations		350	350	544	466
Operating lease rental expenses:					
- Minimum lease payments		454	341	1,239	829
Company Directors' remuneration		-	-	387	356
Purchased materials and services		58,311	44,249	77,988	64,985
Fuel and electricity		372	417	2,795	3,155
Write-off of property, plant and equipment work in					
progress		564	2,380	564	2,380
		60,067	47,780	83,533	72,230

Included in the write-off of property, plant and equipment work in progress are assets which were vested to Dunedin City Council and the Otago community.

20. Remuneration (Council Only)

Employee Staffing Levels

The number of all employees, employed by the Council on the last day of the financial year was as follows:

	Number of Employees 30 June 2021	Number of Employees 30 June 2020
Full-time employees	231	186
Full-time equivalent number of other employees	19.8	20.6

Council regards one full-time equivalent as an employee who works 37.5 hours weekly.

Employee Remuneration

The following table classifies the number of all employees employed on the last day of the financial year into remuneration bands, calculated as the total annual remuneration (including the value of non-financial benefits) being received as at the last day of the financial year.

Total Annual Remuneration	Number of Employees 30 June 2021	Number of Employees 30 June 2020
Less than \$60,000	44	36
\$60,000 to \$79,999	74	77
\$80,000 to \$99,999	76	55
\$100,000 to \$119,999	33	21
\$120,000 to \$139,999	14	14
\$140,000 to \$199,999	10	5
\$200,000 to \$299,999	5	5
\$300,000 to \$319,999	1	1
	257	214

103

Chief Executive Remuneration

The Chief Executive of the Council is appointed under Section 42 of the Local Government Act 2002. During the period to 30 June 2021 the Chief Executive Sarah Gardner received salary payments amounting to \$316,631 (2020: \$281,770), and the total cost including fringe benefit tax of the remuneration package received during that period is calculated at \$360,026 (2020: \$322,550).

Elected Representatives' Remuneration

The following tables disclose the total annual remuneration (including the value of non-financial benefits) received by or payable to the Chairperson and other Councillors of the Council.

Council Remuneration 2021

Councillor	Meetings attended / eligible meetings ¹	Remuneration	Meeting fees	Allowances and mileage	Other	Total
		\$	\$	\$	\$	\$
Andrew Noone (Chairperson)	45/47	140,522	-	550	12,729	153,801
Michael Laws (Deputy Chairperson)	39/43	83,920	-	10,102	324	94,346
Hilary Calvert	46/47	62,239	-	550	-	62,789
Michael Deaker	41/43	62,239	-	1,045	-	63,284
Alexa Forbes	41/43	62,239	2,690	11,849	281	77,059
Marian Hobbs	40/43	62,239	-	3,415	-	65,654
Carmen Hope	37/43	62,239	-	10,701	97	73,037
Gary Kelliher	39/43	62,239	240	11,442	-	73,921
Kevin Malcolm	41/47	62,239	-	13,344	-	75,583
Gretchen Robertson	40/43	62,239	2,050	1,967	19	66,275
Bryan Scott	41/43	62,239	-	2,642	251	65,132
Kate Wilson	44/47	62,239	-	550	-	62,789
		846,832	4,980	68,157	13,701	933,670

Eligible meetings include attendance at Council and Committee Meetings and Subcommittee Audit and Risk (for Crs Calvert, Noone, Malcolm and Wilson). Councillors may have been absent on council business

Council Remuneration 2020

Councillor	Month in term	Meetings attended / eligible meetings ¹	Remuneration	Meeting fees	Allowances and mileage	Other	Total
			\$	\$	\$	\$	\$
Stephen Woodhead							
(Chairperson to Oct 19)	4	14/14	40,494	-	-	3,814	44,308
Gretchen Robertson	12						
(Deputy Chairperson to Oct 19)		39/40	65,469	8,053	1,354	422	75,298
Marian Hobbs	8						
(Chairperson from Oct 19)		26/26	102,246	-	725	-	102,971
Michael Laws	12						
(Deputy Chairperson from Oct 19)		37/40	74,033	-	10,918	321	85,272
Alexa Forbes	8	25/26	43,400	-	5,164	646	49,210
Graeme Bell	4	9/14	15,763	-	2,165	35	17,963
Douglas Brown	4	14/14	18,128	-	3,132	362	21,622
Michael Deaker	12	37/40	61,528	-	750	-	62,278
Gary Kelliher	8	24/26	43,400	-	6,631	-	50,031
Hilary Calvert	8	26/26	43,400	-	275	-	43,675
Carmen Hope	12	39/40	59,163	-	5,500	64	64,727
Kate Wilson	8	26/26	43,400	-	275	-	43,675
Trevor Kempton	4	14/14	18,128	-	475	-	18,603
Kevin Malcolm	8	26/26	43,400	-	1,214	-	44,614
Ella Lawton	4	11/14	15,763	4,187	4,079	455	24,484
Samuel Neill	4	14/14	15,763	-	475	-	16,238
Andrew Noone	12	37/40	61,528	4,837	1,646	108	68,119
Bryan Scott	12	40/40	61,528	520	1,196	27	63,270
			826,534	17,597	45,974	6,254	896,359

Severance Payments

For the year ended 30 June 2021, the Council had one (2020: one) severance payments totalling \$95,000 (2020: \$7,000).

21. Key Management Personnel Compensation

The compensation of the Councillors, Chief Executive and General Managers of the Council, and of the Directors and other senior management of the Port Otago Limited Group was as follows:

	Council 2021 \$000	Council 2020 \$000	Group 2021 \$000	Group 2020 \$000
Management personnel				
Short-term employee benefits Post-employment benefits	1,584 -	1,329 -	4,915 -	4,639 -
	1,584	1,329	4,915	4,639
Full-time equivalent number of key management personnel	6	6	24	24
Governing personnel				
Councillors remuneration	860	858	860	858
Directors' fees	-	-	387	356
	860	858	1,247	1,214

22. Employee Benefits Expense

	Council 2021 \$000	Council 2020 \$000	Group 2021 \$000	Group 2020 \$000
nd wages	20,886	17,133	51,487	50,230
tion plans	916	745	2,468	2,373
	154	211	154	211
	21,956	18,089	54,109	52,814

Superannuation Schemes

Recognition and Measurement

Contributions to defined contribution superannuation schemes are expensed when incurred.

23. Subsequent Events

On 5 October 2021 the Directors of Port Otago declared a final dividend of \$1.0 million for the year ended 30 June 2021. As the final dividend was approved after balance date, the financial effect of the dividend payable of \$1.0 million has not been recognised in the Balance Sheet.

On 21 September 2021 Council entered into the New Zealand Local Government Funding Agency (NZLGFA) as a guarantor. The NZLGFA was incorporated in December 2021 with the purpose of providing debt funding to local authorities in New Zealand and it has a current credit rating from Standard and Poor's of AA+.

24. Commitments for Expenditure

Capital Expenditure Commitment

At 30 June 2021 the Group had commitments for capital expenditure of \$20.4 million (2020: 4.78 million). Included in the above amounts are Council commitments of \$0.2 million (2020: \$0.77 million) relating to property, plant and equipment acquisitions and contracts for capital expenditure. Port Otago Limited had commitments for capital expenditure of \$20.2 million (2020: \$4.01 million) which relates to purchases and refurbishments of port assets and investment property.

Lease Commitments

Finance lease liabilities and non-cancellable operating lease commitments are disclosed in Note 27 to the financial statements.

25. Contingent Liabilities and Contingent Assets

Council Only Contingent Liabilities

The Council has been advised of potential claims in relation to the issue of resource consents. The Council does not expect any material uninsured liability to arise from these potential claims, (2020: \$Nil).

2020: During the February 2020 flood event our flood assets on the Taieri and Lower Clutha performed to the expected level of service, however minor damage was incurred to these assets. Council performed urgent repairs of \$535,000 and recorded a \$289,000 impairment to the value of the flood protection fixed assets in the 30 June 2020 Statement of Comprehensive Income.

Council has performed an assessment of the damaged assets and forecasted that \$5,700,000 future costs are required to restore the flood protection assets back to their expected level of service. This forecasted cost is likely to be incurred in the 2021 financial period but is dependent on COVID-19 restrictions and river levels allowing work to proceed.

Consistent with the nature of the Council's activities, the Council is involved in Environment, High and District Court proceedings resulting from decisions made by the Council as a planning and consenting authority under the Resource Management Act.

Council Only Contingent Assets

The Council does not have any contingent assets as at 30 June 2021.

2020: Council has assessed the insurance proceeds which are likely to be available in relation to the flood protection asset damaged from the February 2020 flood event. National Emergency Management Agency (NEMA) on preliminary insurance assessments has indicated that they will fund \$2,400,000 of the cost of repairs. Council's external insurance provider on preliminary assessments have indicated that they will fund the entire cost of repair to pump stations which is estimated to be \$177,000. Certainty on the insurance proceeds is dependent on repairs being performed and actual costs being determined and are likely to be received in 2021 financial period.

Group

There are no contingent liabilities or assets at 30 June 2020 (30 June 2019: \$Nil) other than those arising in the normal course of business.

26. Impact of COVID-19 pandemic on Council

There has been a minor impact on Council as a result of COVID-19 pandemic.

Council's subsidiary Port Otago Limited is held in Council financial statements at fair value. The valuation of Port Otago is based on current year performance and forecasted future performance. The global COVID-19 pandemic and resulting impacts on trade, the cruise industry and property markets has increased the level of uncertainty around certain estimates in the future performance of Port Otago. This has had a minor impact on the valuation of our subsidiary Port Otago.

During the period March to June 2020 the New Zealand Transport Agency (NZTA) required Council it provide free bus fares for all users (this continued into the 2021 financial period). Bus fare revenue was funded during this period directly by NZTA with \$2,300,000 received to compensate Council for lost bus fare revenue from customers. This was treated in the same manner as bus fare revenue and was recorded as other income on the Statement of Comprehensive Income.

The impact COVID-19 has had on Council levels of service has been recorded in the Statement of Service Performance section.

Group

An assessment of the impact of COVID-19 on the Group's Statement of Comprehensive Income and Statement of Financial Position is set out below, based on the information available at the time of preparing these financial statements.

Other Revenue

The New Zealand government banned cruise ships from entering New Zealand waters from 14 March 2020 resulting in no arrivals during the 2021 financial year compared to 112 cruise ship arrivals in the 2020 financial year. At this stage it is unlikely cruise ships will visit for the coming 2021/22 cruise ship season (2022 financial year).

Investment Property

As at June 2020, the independent valuations of the Group's investment property portfolio were reported on the basis of 'material valuation uncertainty', meaning less certainty and a higher degree of caution should be applied to the valuations. As at June 2021, the 'material valuation uncertainty' clause has been removed from all of the independent valuations.

27. Leases

Leases are classified as finance leases whenever the terms of the lease transfer substantially all the risks and rewards of ownership to the lessee. All other leases are classified as operating leases.

Council and/or Group as Lessor

Amounts due from lessees under finance leases are recorded as receivables at the amount of the net investment in the leases. Finance lease income is allocated to accounting periods so as to reflect a constant periodic rate of return on the net investment outstanding in respect of the leases.

Rental income from operating leases is recognised on a straight-line basis over the term of the relevant lease.

Council and/or Group as Lessee

Assets held under finance leases are recognised at their fair value or, if lower, at amounts equal to the present value of the minimum lease payments, each determined at the inception of the lease. The corresponding liability to the lessor is included in the Statement of Financial Position as a finance lease obligation.

Lease payments are apportioned between finance charges and reduction of the lease obligation so as to achieve a constant rate of interest on the remaining balance of the liability. Finance charges are charged directly against income, unless they are directly attributable to qualifying assets, in which case they are capitalised.

Rentals payable under operating leases are charged to income on a straight line basis over the term of the relevant

Lease Incentives

Benefits received and receivable as an incentive to enter into an operating lease are also spread on a straight line basis over the lease term.

Disclosures for lessees

Leasing Arrangements

Operating leases relate to property, vehicles and equipment leases. All operating lease contracts contain market review clauses in the event that the Council/Group exercises its option to renew. The Council/Group does not have an option to purchase the leased asset at the expiry of the lease period.

Non-cancellable Operating Lease Payments

	Council 2021 \$000	Council 2020 \$000	Group 2021 \$000	Group 2020 \$000
Not longer than 1 year	491	346	1,029	702
Longer than 1 year and not longer than 5 years	860	385	2,672	551
Longer than 5 years	-	-	1,939	109
	1,351	731	5,640	1,362

Disclosures for Lessor

Operating Lease Commitments as Lessor

The Group has entered into commercial property leases. These non-cancellable leases have remaining non-cancellable lease terms of up to 21 years.

Future minimum rentals receivable under non-cancellable operating leases as at 30 June are as follows:

GROUP	2021 \$000	2020 \$000
Rentals receivable		
Within one year	24,329	22,675
After one year but not more than five years	83,197	78,762
More than five years	86,869	91,146
Minimum future lease receivable	194,395	192,583

28. Subsidiaries, Associates and Joint Ventures

		Ownershi	p Interest
	Country of Incorporation	2021 %	2020 %
uncil – Otago Regional Council	New Zealand	-	-
sidiaries – Port Otago Limited	New Zealand	100	100

Otago Regional Council is the head entity within the consolidated group. Port Otago Limited holds the Group's interest in the other subsidiaries, associates and joint ventures detailed below.

The principal activities of the entities are:

		Ownershi	p Interest
	Principal activities	2021	2020
		%	%
Subsidiaries			
Chalmers Properties Limited	Property investment	100	100
Te Rapa Gateway Limited	Property investment	100	100
Fiordland Pilot Services Limited	Shipping services	100	100
Joint Ventures and Associates			
Hamilton Porter JV	Property investment	-	66.7

Subsidiaries

Subsidiaries are entities that are controlled, either directly or indirectly, by the Council. The results of subsidiaries acquired or disposed of during the period are included in the consolidated surplus/(deficit) from the effective date of acquisition or up to the effective date of disposal, as appropriate.

Joint Ventures

The remaining 33.3% interest in Hamilton Porter JV was purchased during the financial year. Refer to Note 29 for transaction details.

A joint venture is a joint arrangement whereby the parties that have joint control of the arrangement have rights to the net assets of the joint arrangement. Joint control is the contractually agreed sharing of control of an arrangement, which exists only when decisions about the relevant activities require unanimous consent of the parties sharing control.

109

The results, assets and liabilities of joint ventures are incorporated in these consolidated financial statements using the equity method of accounting. Under the equity method a joint venture is initially recognised in the consolidated statement of financial position at cost and adjusted thereafter to recognise the Group's share of the surplus or deficit and other comprehensive income of the joint venture. In assessing the Group's share of the surplus or deficit or other comprehensive income of the joint venture, the Group's share of any unrealised profits or losses on transactions between Group companies and the joint venture is eliminated. Dividends or distributions received from a joint venture reduce the carrying amount of the investment in that joint venture in the Group financial statements. When the Group's share of losses of a joint venture exceeds the Group's interest in that joint venture, the Group discontinues its share of further losses. Additional losses are recognised only to the extent that the Group has incurred legal or constructive obligations or made payments on behalf of the joint venture.

An investment in a joint venture is accounted for using the equity method from the date on which the investee becomes a joint venture until the date it ceases to be a joint venture. On acquisition of the investment in a joint venture, any excess of the cost of the investment over the Group's share of the net fair value of the identifiable assets and liabilities of the investee is recognised as goodwill, which is included within the carrying value of the investment. Any excess of the Group's share of the net fair value of the identifiable assets and liabilities over the cost of the investment, after reassessment, is recognised immediately in surplus or deficit in the period in which the investment is acquired.

On 30 April 2020 South Freight Limited, a subsidiary of Port Otago Limited, sold its 50% ownership interest in Icon Logistics Limited to Harbour Logistics Limited, the remaining shareholder. This investment was previously accounted for in the Group financial statements using the equity method. Icon Logistics Limited was allowed to use the equity method due to this better reflecting the substance of the economic reality of the Group's interest in the joint controlled entity Icon Logistics Limited.

On 30 June 2020 South Freight Limited and Port Otago Limited were amalgamated with Port Otago Limited becoming the amalgamated company. The shares of South Freight Limited were cancelled without payment or other consideration.

All companies in the Group have 30 June balance dates.

Joint Ventures Accounted for Using the Equity Method

	Note	Council 2021 \$000	Council 2020 \$000	Group 2021 \$000	Group 2020 \$000
Balance at beginning of year Share of profit from joint ventures recognised in the Statement of Comprehensive Revenue		-	-	-	2,003
and Expenses		-	-	-	203
Shareholder advances		-	-	-	-
Less Net assets sold				-	(2,206)
Balance at end of year		-	-	-	-

Joint Operations

A joint operation is a joint arrangement whereby the parties that have joint control of the arrangement have rights to the assets, and obligations for the liabilities, relating to the arrangement.

The Group's interest in joint arrangements is incorporated into the Group's financial statements and has been accounted in the Balance Sheet on the basis of the Group's proportionate interest in the fair value of each of the assets and liabilities of the joint arrangements, and in the Statement of Comprehensive Income on the basis of the Group's proportionate interest in the income and expenses incurred in relation to the joint arrangement. In determining the fair value of its share of the net assets and its share of net income of the joint arrangement, the Group applies the accounting policies set out in these financial statements.

Summarised financial information of jointly operations:

110

	Group 2021 \$000	Group 2020 \$000
Current assets	-	3,303
Non-current assets	-	5
Total assets	-	3,308
Current liabilities	-	(115)
Non-current liabilities	-	-
Total liabilities	-	(115)
Net assets	-	3,193

Any capital commitments and contingent liabilities arising from the Group's interests in joint ventures are disclosed in Notes 24 and 25 respectively.

29. Related Party Disclosures

Council

Otago Regional Council is the ultimate parent of the Group and controls one entity, being Port Otago Limited, including its subsidiaries, associates and joint ventures.

During the 30 June 2021 year, Councillors as part of a normal customer relationship, were involved in minor arm's length transactions with the Council, such as the payment of rates.

Related Party entity	Relationship to related party entity	Total paid by the entity to Council	Total paid by the entity to Council	Outstanding balance owed by Entity	Outstanding balance owed by Council
Councillor Hilary Calvert					
Auripo Holdings Limited	Shareholder	273	-	-	4,862
Councillor Marian Hobbs					
Otago Natural History Trust	Trustee	-	-	-	115,000
Orokonui Ecosanctuary Limited	Director	-	11,885	-	-
Councillor Gary Kelliher					
Springvale Downs Limited	Director/ Shareholder	76	-	-	-
Springvale Water Supply Company Limited	Director	94	-	-	-
Councillor Kevin Malcolm			-		
J & E Soper Family Trust	Trustee	121	-	-	-
Poltalloch South Trust	Trustee	121	-	-	-
Councillor Andrew Noone					
Ravensdown Limited	Shareholder	26,908	-	-	-
Silver Fern Farms Limited	Shareholder	11,610	-	-	-
Councillor Kate Wilson					
Predator Free Dunedin	Trustee (Ceased Dec 2020)	-	690,000	-	-
Strath Taieri Agriculture and Rural Tourism Trust	Trustee	232	-	-	-

During the 30 June 2020 year, Councillors as part of a normal customer relationship, were involved in minor arm's length transactions with the Council, such as the payment of rates.

Related Party entity	Relationship to related party entity	Total paid by the entity to Council	Total paid to the entity to Council	Outstanding balance owed by Council
Councillor Graeme Bell				
Meridian Energy Limited	Shareholder	-	273,752	4,862
Councillor Douglas Brown				
Alliance Group Limited	Shareholder	3,301	-	-
Contact Energy Limited	Shareholder	208,074	-	-
Farmlands Co-operative Society	Shareholder	-	5,975	
Meridian Energy Limited	Shareholder	-	273,752	4,862
North Otago Irrigation Company Limited	Shareholder	1,070	-	-
PGG Wrightsons Limited	Shareholder	-	720	1,072
Ravensdown Limited	Shareholder	7,366	-	-
Councillor Hilary Calvert				
Auripo Holdings Limited	Shareholder	273	-	-
Councillor Gary Kelliher				
Springvale Downs Limited	Director/ shareholder	76	-	-
Springvale Water Supply Company Limited	Director	38	-	-
Councillor Trevor Kempton				
Delta Utility Services Limited	Director	750	11,747	7,493
Naylor Love Limited	Director	-	61,133	-
Councillor Kevin Malcolm				
J & E Soper Family Trust	Trustee	121	-	-
Poltalloch South Trust	Trustee	5,142	-	-
Councillor Andrew Noone				
Ravensdown Limited	Shareholder	7,366	-	-
Silver Fern Farms Limited	Shareholder	15,436	-	-
Councillor Kate Wilson				
Predator Free Dunedin Strath Taieri Agriculture and Rural Tourism Trust	Trustee Trustee	- 574	-	350,000 -

Group

Refer to Note 2 for transactions between Council and Port Otago Limited.

Transactions with Icon Logistics Limited

Port Otago Limited had a 50% interest in Icon Logistics Limited through its wholly owned subsidiary, South Freight Limited. This interest was sold on 30 April 2020.

Icon Logistics Limited is a tenant and purchaser of services from Port Otago Limited. The amount received from Icon Logistics Limited during 2020 for property rentals and sale of services was \$121,732 with \$684 receivable at 30 June 2020.

Icon Logistics Limited also provides transport services to Port Otago Limited. The amount paid to Icon Logistics Limited during 2020 for the supply of transport services was \$1,326,499 with \$128,749 payable at 30 June 2020. South Freight Limited provided a \$200,000 shareholder advance to Icon Logistics Limited during the 2019 financial year. For the period ended 30 April 2020, interest revenue of \$5,340 was accrued.

Transactions with Hamilton Porter JV

Port Otago Limited had a 66.7% interest in the Hamilton Porter JV through its wholly owned subsidiary, Te Rapa Gateway Limited (TGL). During the year, TGL acquired the remaining 33.3% interest held by R&M Corporation Limited for \$2.4 million through a share sale and purchase, resulting in TGL being the sole shareholder of Hamilton Porter JV Company Limited (HPJVL) and sole beneficiary of the bare trust. Subsequently, all assets held by HPJVL were transferred to TGL and HPJVL was liquidated and wound up.

At June 2020, Te Rapa Gateway Limited provided an advance of \$103,000 to Hamilton Porter JV. Hamilton Porter JV also has an accounts payable balance owing for recharged costs of \$2,842.

Chalmers Properties Limited provided accounting and administration services to Hamilton Porter JV for which \$5,000 was charged for the 2020 financial year. At 30 June 2020 there were no balances owing to Chalmers Properties Limited

Transactions Fliminated on Consolidation

Related party transactions and outstanding balances with other entities in a group are disclosed in an entity's financial statements. Intra-group related party transactions and outstanding balances are eliminated in the preparation of consolidated financial statements of the group.

30. Remuneration of Auditors

	Council 2021 \$000	Council 2020 \$000	Group 2021 \$000	Group 2020 \$000
Audit fees for financial statement audit	125	121	125	121
Audit fees for audit of Annual Plan/Long-Term Plan	70	-	70	-
Other services	-	-	-	-
Fees for tax and advisory services – Council	-	-	-	-
	195	121	195	121
Audit fees to other auditors for audit of financial statements of group entities	_	_	127	129
statements of Broad children				
	-	-	127	129
	195	121	322	250

The auditor for and on behalf of the Controller and Auditor-General, of the Otago Regional Council, is Deloitte Limited, and of the Port Otago Limited Group is Audit New Zealand.

31. Financial Instruments

Financial Risk Management Objectives

The Council has established a Treasury Management Policy, which combines the Local Government Act 2002 requirement for local authorities to adopt a Liability Management Policy and an Investment Policy. These provide a framework for prudent debt management and the management of financial resources in an efficient and effective way.

The Council and Group does not enter into or trade financial instruments, including derivative financial instruments, for speculative purposes.

Significant Accounting Policies for Financial Instruments

Financial assets and financial liabilities are recognised in the Council's or Group's Statement of Financial Position when the Council and/or Group becomes a party to contractual provisions of the instrument.

Investments are recognised and derecognised on trade date where purchase or sale of an investment is under a contract whose terms require delivery of the investment within the timeframe established by the market concerned, and are initially measured at fair value, net of transaction costs, except for those financial assets classified as fair value through surplus or deficit which are initially valued at fair value.

Financial Assets are classified into the following specified categories: financial assets 'at fair value through surplus or deficit', 'available-for-sale' financial assets, and 'loans and receivables'. The classification depends on the nature and purpose of the financial assets and is determined at the time of initial recognition.

Impairment of Financial Assets

Financial assets, other than those at fair value through surplus or deficit, are assessed for indicators of impairment at each reporting date. Financial assets are impaired where there is objective evidence that as a result of one or more events that occurred after the initial recognition of the financial asset the estimated future cash flows of the investment have been impacted. For financial assets carried at amortised cost, the amount of the impairment is the difference between the asset's carrying amount and the present value of estimated future cash flows, discounted at the original effective interest rate.

Derivative Financial Instruments

The Council and Group enters into a variety of derivative financial instruments to manage its exposure to interest rate and foreign exchange rate risk, including foreign exchange forward contracts and interest rate swaps.

Derivatives are initially recognised at fair value on the date a derivative contract is entered into and are subsequently re-measured to their fair value at each balance date. The method of recognising the resulting gain or loss depends on whether the derivative is designated as a hedging instrument, and if so, the nature of the item being hedged.

The Group designates hedges of highly probable forecast transactions as cash flow hedges. Changes in the fair value of derivatives qualifying as cash flow hedges are recognised in other comprehensive revenue and expense and transferred to the cash flow hedge reserve in equity. The ineffective component of the fair value changes on the hedging instrument is recorded directly in the surplus/(deficit).

When a hedging instrument expires or when a hedge no longer meets the criteria for hedge accounting, any cumulative gain or loss existing in equity at that time remains in equity and is recognised when the forecast transaction is ultimately recognised in the surplus/(deficit). When a forecast transaction is no longer expected to occur, the cumulative gain or loss that was reported in equity is immediately transferred to the surplus or deficit. Changes in the fair value of any derivative instruments that do not qualify for hedge accounting are recognised immediately in the surplus/(deficit).

For qualifying hedge relationships, the Group documents at the inception of the transaction the relationship between hedging instruments and hedged items, as well as its risk management objective. The Group also documents its assessment, both at hedge inception and on an ongoing basis, of whether the derivatives that are used in hedging transactions are highly effective in offsetting changes in cash flows of hedged items.

The net differential paid or received on interest rate swaps is recognised as a component of interest expense over the period of the swap agreement.

A derivative is presented as a non-current asset or a non-current liability if the remaining maturity of the instrument is more than 12 months and it is not expected to be realised or settled within 12 months. Other derivatives are presented as current assets or current liabilities.

Fair Value of Financial Instruments

The group carries interest rate derivatives (derivative financial instruments) at fair value. The fair value of interest rate swaps is the estimated amount that the Group would receive or pay to terminate the swap at the reporting date, taking into account current interest rates. These instruments are included in Level 2 of the fair value measurement hierarchy. Interest rate derivative fair values are valued and are calculated using a discounted cash flow model using FRA rates provided by ANZ Bank New Zealand Limited based on the reporting date of 30 June 2021.

		cou	NCIL			GRO	UP	
	Level 1 \$000	Level 2 \$000	Level 3 \$000	Total \$000	Level 1 \$000	Level 2 \$000	Level 3 \$000	Total \$000
2021								
Financial asset at FVTSD: Other financial instruments	-	-	-	-	-	1,021	-	1,021
Financial liabilities at FVTSD: Other financial instruments	-	-	-	-	-	(1,255)	-	(1,255)
2020								
Financial liabilities at FVTSD: Other financial instruments	-	-	-	-	-	(3,056)	-	(3,056)

COUNCIL 2021	Loans and Receivables \$000	Fair Value Through Surplus or Deficit – Held for Trading \$000	Fair Value Through Other Comprehensive Revenue and Expense \$000	Financial Liabilities at Amortised Cost \$000	Total \$000
Financial Assets					
Cash and cash equivalents	4,380	-	-	-	4,380
Trade and other receivables (note 12)	8,318	-	-	-	8,318
Other financial assets (note 5)	-	25,313	-	-	25,313
Other current assets	698	-	-	-	698
Shares in subsidiary	-	-	612,330	-	612,330
Total financial assets	13,396	25,313	612,330		651,039
Financial Liabilities					
Trade and other payables (note 13)	-	-	-	17,031	17,031
Provision	-	-	-	783	783
Total financial liabilities	-	-	-	17,814	17,814

Categories of Financial Instruments

COUNCIL 2020	Loans and Receivables \$000	Fair Value Through Surplus or Deficit – Held for Trading \$000	Fair Value Through Other Comprehensive Revenue and Expense \$000	Financial Liabilities at Amortised Cost \$000	Total \$000
Financial Assets					
Cash and cash equivalents	7,898	-	-	-	7,898
Trade and other receivables (note 12)	9,412	-	-	-	9,412
Other financial assets (note 5)	-	23,436	-	-	23,436
Shares in subsidiary	-	-	536,364	-	536,364
Total financial assets	17,310	23,436	536,364	-	577,110
Financial Liabilities					
Trade and other payables (note 13)	-	-	-	10,318	10,318
Total financial liabilities				10,318	10,318

GROUP 2021	Loans and Receivables \$000	Fair Value Through Surplus or Deficit – Held for Trading \$000	Fair Value Through Other Comprehensive Revenue and Expense \$000	Financial Liabilities at Amortised Cost \$000	Total \$000
Financial Assets					
Cash and cash equivalents	4,621	-	-	-	4,621
Trade and other receivables (note 12)	19,131	-	-	-	19,131
Other financial instruments	-	1,021	-	-	1,021
Other financial assets (note 5)	-	25,313	-	-	25,313
Total financial assets	23,752	26,334	-		50,086
Financial Liabilities					
Other financial instruments	-	1,255	-	-	1,255
Trade and other payables (note 13)	-	-	-	23,980	23,980
Borrowings (secured) (note 15)	-	-	-	79,090	79,090
Total financial liabilities		1,255	-	103,070	104,325

GROUP 2020	Loans and Receivables \$000	Fair Value Through Surplus or Deficit – Held for Trading \$000	Fair Value Through Other Comprehensive Revenue and Expense \$000	Financial Liabilities at Amortised Cost \$000	Total \$000
Financial Assets					
Cash and cash equivalents	8,205	-	-	-	8,205
Trade and other receivables (note 12)	24,522	-	-	-	24,522
Other financial assets (note 5)	-	23,436	-	-	23,436
Total financial assets Financial Liabilities	32,727	23,436		-	56,163
Other financial instruments	_	3,056	-	_	3,056
Trade and other payables (note 13)	-	-	-	18,426	18,426
Borrowings (secured) (note 15)	-	-	-	72,290	72,290
Total financial liabilities	-	3,056	-	90,716	93,772

Market Risk

The Group's activities expose it primarily to the financial risks of changes in market prices of other financial assets (principally Managed Funds – Equities and Shares in Listed Companies), foreign currency exchange rates and interest rates.

There has been no change during the year to the group exposure to market risks or the manner in which it manages and measures the risk.

(a) Currency Risk

Currency risk is the risk that the fair value of a financial instrument will fluctuate due to changes in foreign exchange rates. The Group is exposed to currency risk in relation to the purchase of certain capital items denominated in foreign currencies. Foreign currency forward purchase contracts are used to manage the Group's exposure to movements in exchange rates on foreign currency denominated liabilities and purchase commitments. The Council is exposed to currency risk in relation to the investments denominated in foreign currencies forming part of the managed fund portfolio. The policy governing Managed Funds places restrictions on the currencies in which the fund manager may invest, and the amount of exposure to any one currency.

Amount of Exposure to Currency Risk

The Group's exposure to foreign currency risk for each class of financial instruments is as follows:

	Council	Council	Group	Group
	2021	2020	2021	2020
	\$000	\$000	\$000	\$000
Managed funds	8,340	6,734	8,340	6,734
Total Managed funds	8,340	6,734	8,340	6,734

The only significant sensitivity the group has in relation to changes in foreign currency relates to the Council's Managed funds. The carrying value of investments in equity securities held in AUD, USD and Euro denominated currency may fluctuate with changes in the exchange rate between the New Zealand dollar and the foreign currency.

A favourable movement of 10% in the exchange rates at 30 June 2021 would have the impact of increasing the carrying value of the Managed funds, and the Council surplus, by \$926,579 (2020: \$780,000), and an unfavourable movement of 10% would impact unfavourably to the extent of \$758,532 (2020: \$638,000).

(b) Interest Rate Risk

The Council and Group is exposed to interest rate risk as it borrows funds at floating interest rates. The risk is managed by the use of floating-to-fixed interest rate swaps contracts. These swaps have the economic effect of converting borrowings from floating rate to fixed rates.

Under interest rate swap contracts, the Group agrees to exchange the difference between fixed and floating rate interest amounts calculated on agreed notional principal amounts. Such contracts enable the Group to mitigate the risk of changing interest rates on borrowings. The fair value of interest rate swaps are based on market values of equivalent instruments at the reporting date.

The Council is also exposed to interest rate risk to the extent that it holds funds on demand, at call or in floating interest rate instruments as part of cash and cash equivalent balances and the managed funds portfolio.

The policy governing management of the managed funds places restrictions on how the funds may be invested, and the amount of exposure to interest rates from funds held at call and on a floating rate basis. Council invests surplus funds with Council-approved financial institutions, and holds sufficient funds on call as part of its cash management procedures.

The following table discloses the impact of a movement of plus and minus 100 basis points in interest rates applicable to those instruments.

Sensitivity to Interest Rate Risk

		20	21		2020			
GROUP	Profit -100bps \$000	Other Equity -100bps \$000	Profit +100bps \$000	Other Equity +100bps \$000	Profit -100bps \$000	Other Equity -100bps \$000	Profit +100bps \$000	Other Equity +100bps \$000
Financial Liabilities								
Borrowings	790	-	(790)		723	-	(723)	-
Derivatives – hedge accounted	-	(2,271)	-	823	-	(4,435)	-	(1,478)
Derivatives – non-hedge accounted	(229)	-	923		(895)	-	373	-
Total sensitivity to interest rate risk	561	(2,271)	133	823	(172)	(4,435)	(350)	1,478

Equity Price Risk

Equity price risk is the risk that the fair value of future cash flows of a financial instrument will fluctuate as a result of changes in market prices. The Group is exposed to equity securities price risk on its investments held in publicly traded securities.

The following information discloses the Group's exposure and sensitivity to equity price risk.

Exposure to Equity Price Risk

	Council 2021 \$000	Council 2020 \$000	Group 2021 \$000	Group 2020 \$000
Financial Assets				
Other financial assets	15,945	13,846	15,945	13,846
Exposure to equity price risk	15,945	13,846	15,945	13,846

Sensitivity to Equity Price Risk

	2021				2020				
		-10%		+10%		-10%		+10%	
COUNCIL and GROUP	-10%	Other	+10%	Other	-10%	Other	+10%	Other	
	Profit	Equity	Profit	Equity	Profit	Equity	Profit	Equity	
	\$000	\$000	\$000	\$000	\$000	\$000	\$000	\$000	
Financial Assets									
Other financial assets	(1,595)	-	1,595	-	(1,385)	-	1,385	-	
Total sensitivity equity price risk	(1,595)	_	1,595	_	(1,385)	-	1,385	_	

The sensitivity analysis shows the impact a movement of plus or minus 10% in the price of equities would have on the fair value of the equities.

Credit Risk

Credit risk refers to the risk that a counter party will default on its contractual obligations resulting in financial loss to the Group.

The Council has no significant concentrations of credit risk arising from trade receivables, as it has a large number of credit customers, mainly ratepayers, and Council has powers under the Local Government (Rating) Act 2002 to recover outstanding debts from ratepayers.

Council trade and other receivables mainly arise from the Council's statutory functions, therefore there are no procedures in place to monitor or report the credit quality of debtors and other receivables with reference to internal or external credit ratings.

The Council Treasury Management Policy details the objectives, policies and restrictions for management of the fund. The policy includes the key objective of capital preservation, placing restrictions on the exposure to credit risk.

The Group is predominantly exposed to credit risk arising from a small number of shipping line and warehouse clients comprising the majority amount of subsidiary trade receivables. Regular monitoring of trade receivables is undertaken to ensure that the credit exposure remains within the Group's normal trading terms of trade.

The carrying amount of financial assets recorded in the financial statements, net of any allowance for impairment, represents the Group's maximum exposure to credit risk without taking account of the value of any collateral obtained.

The credit risk on liquid funds and derivative financial instruments is limited because the counterparties are banks with credit-ratings assigned by international credit rating agencies.

Maximum Exposure to Credit Risk

The Group's maximum exposure for each class of financial instrument is as follows:

	Council 2021 \$000	Council 2020 \$000	Group 2021 \$000	Group 2020 \$000
Cash at bank and term deposits	4,380	7,898	4,380	8,205
Trade and other receivables	8,318	9,412	8,318	24,522
Other financial assets (Note 5)	25,313	23,436	25,313	23,436
Other financial instrument- asset	-	-	1,004	-
Other financial instrument- liability	-	-	(1,255)	(3,056)
Shares in subsidiary	612,330	536,364	612,330	-
	650,341	577,110	650,090	53,107

Liquidity Risk Management

Liquidity risk is the risk that the Group will encounter difficulty in raising liquid funds to meet commitments as they fall due. Prudent liquidity risk management implies maintaining sufficient cash, the availability of funding through adequate committed credit facilities, and the ability to close out market positions.

The Group manages liquidity risk by maintaining adequate reserves, banking facilities and reserve borrowing facilities by continuously monitoring forecast and actual cash flows and matching the maturity profiles of financial assets and liabilities.

Contractual Maturity Analysis of Financial Instruments

The following contractual maturity information analyses the Group's financial instruments into the relevant grouping based on the remaining period at balance date to the contractual maturity date. Future interest payments on floating rate debt are based on the floating rate of the instrument at balance date. The amounts disclosed are the contractual undiscounted cash flows.

	COUNCIL 2021				COUNCIL 2020					
	Weighted Average			Ageing of Cash Flows		Weighted Average			Ageing of C	ash Flows
	Effective Interest Rate	Carrying Amount \$000	Contractual Cash Flows \$000	Less Than 1 Year \$000	1 Year or Greater \$000	Effective Interest Rate	Carrying Amount \$000	Contractual Cash Flows \$000	Less Than 1 Year \$000	1 Year or Greater \$000
Financial Assets										
Cash and cash equivalents	-	4,380	4,380	4,380	-	0.05	7,898	7,898	7,898	-
Trade and other receivables Managed fund:	-	8,318	8,318	8,318	-	-	9,412	9,412	9,412	-
Cash and call deposits	-	2,113	2,113	2,113	-	-	3,192	3,192	3,192	-
Fixed interest securities	2.18	10,108	10,620	2,982	7,638	3.00	8,741	8,752	2,342	6,410
Equity securities	-	13,092	13,092	13,092	-	-	11,503	11,503	11,503	-
Shares in subsidiary	-	612,330	612,330	-	612,330	-	536,364	536,364	-	536,364
Total financial assets		650,341	650,853	30,885	619,968		577,110	577,121	34,347	542,774
Financial Liabilities										
Trade and other payables	-	(17,031)	(17,031)	(17,031)	-		(10,318)	(10,318)	(10,318)	-
Provision	-	(784)	(784)	(784)	-					
Total financial liabilities		(17,815)	(17,815)	(17,815)	-		(10,318)	(10,318)	(10,318)	-

	GROUP 2021					GROUP 2020					
	Weighted Average			Ageing of Cash Flows		Weighted Average			Ageing of Cash Flows		
	Effective Interest Rate	Carrying Amount \$000	Contractual Cash Flows \$000	Less Than 1 Year \$000	1 Year or Greater \$000	Effective Interest Rate	Carrying Amount \$000	Contractual Cash Flows \$000	Less Than 1 Year \$000	1 Year or Greater \$000	
Financial Assets											
Cash and cash equivalents	-	4,621	4,621	4,621	-	0.05	8,205	8,205	8,205	-	
Trade and other receivables Managed fund:	-	19,131	19,131	19,131	-	-	24,522	24,522	24,522	-	
Cash and call deposits	-	2,113	2,113	2,113	-	-	3,192	3,192	3,192	-	
Fixed interest securities Equity securities	2.18	10,108 13,092	10,620 13,092	2,982 13,092	7,638 -	3.00	8,741 11,503	8,752 11,503	2,342 11,503	6,410	
Total financial assets		49,065	49,577	41,939	7,638	-	56,163	56,174	49,764	6,410	
Financial Liabilities											
Trade and other payables	-	(23,980)	(23,980)	(23,980)	-	-	(18,426)	(18,426)	(18,426)	-	
Borrowings (secured) Provision	2.70	(79,090) (783)	(84,340) (783)	(16,495) (783)	(67,845) -	2.9	(72,290) -	(77,148) -	(44,140) -	(33,008)	
Other financial instruments	-	(234)	(271)	(716)	445	3.48	(3,056)	(3,160)	(1,112)	(2,048)	
Total financial liabilities		(104,087)	(109,374)	(41,974)	(67,400)		(93,772)	(98,734)	(63,678)	(35,056)	

Annual Report Disclosure Statement for year ending 30 June 2021

Purpose of this statement

The purpose of this statement is to disclose the Council's financial performance in relation to various benchmarks to enable the assessment of whether the Council is prudently managing its revenues, expenses, assets, liabilities, and general financial dealings.

The Council is required to include this statement in its Annual Report in accordance with the Local Government (Financial Reporting and Prudence) Regulations 2014 (the regulations). Refer to the regulations for more information, including definitions of some of the terms used in this statement.

Rates affordability benchmark

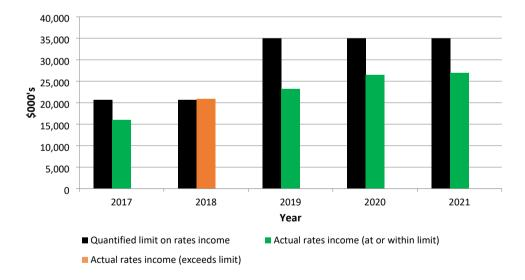
The Council meets the rates affordability benchmark if:

- Its actual rates income equals or is less than each quantified limit on rates; and
- Its actual rates increases equal or are less than each quantified limit on rates increases.

Rates (income) affordability

The following graph compares the Council's actual rate income with a quantified limit on rate contained in the financial strategy included in the Council's Long-Term Plan.

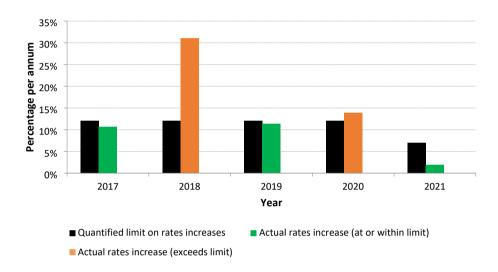
The quantified limit is set in the Council financial summary statement and measured in thousands of dollars. The quantified limits for rates are from the long-term plan 2018-2028. The quantified limit is \$35 million or 50% of total revenue.



122

Rates (increases) affordability

The following graph compares the Council's actual rate increases with a quantified limit on rate increases included in the financial strategy included in the Council's Long-Term Plan. The quantified limit is an increase of 7% per annum, (2017, 2018, 2019, 2020: 12%).



Rates affordability commentary

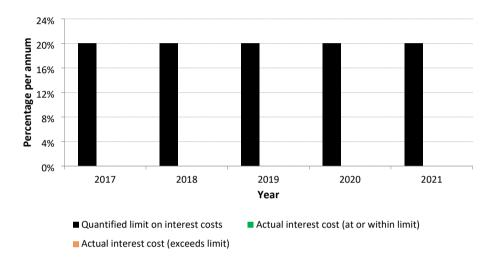
The Rates (Income) affordability graph shows the quantified limit was exceeded in 2018 and 2020. The quantified limit included in the Long-Term Plan was \$20,700,000 and the actual amount of revenue was \$20,908,000 in 2018. The Annual Plan for 2017/18 budgeted for rates of \$20,910,000.

The Rates (increases) affordability graph shows the quantified limit was exceeded in 2018 and in the 2020. The quantified limit included in the Long-Term Plan was an increase of 12% in 2018 and 2020, and the actual amount of the increase was 31% and 14%. The Annual Plan 2019/20 provided for additional general rate funded expenditure, primarily in the Environmental activity area and specifically associated with the water programmes.

Debt affordability benchmark

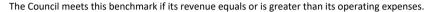
The Council meets the debt affordability benchmark if its actual borrowing is within each quantified limit on borrowing. The Council specifies the quantified limit on borrowing as being the interest cost on borrowing as a percentage of revenue (percentage of rates income in PY).

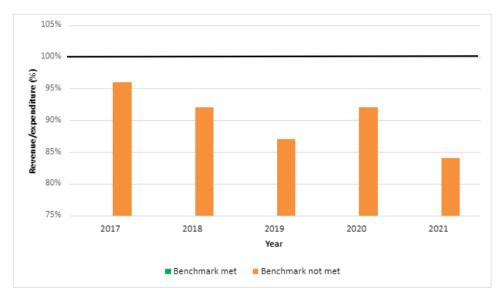
The following graph compares the Council's actual interest costs as a percentage of borrowing with a quantified limit specified in the financial strategy included in the Council's Long-Term Plan. The quantified limit is interest costs being a maximum of 20% of rates income, (2017-2020 20%).



Balanced budget benchmark

The following graph displays the Council's revenue (excluding development contributions, financial contributions, vested assets, gains on derivative financial instruments, and revaluations of property, plant, or equipment) as a proportion of operating expenses (excluding losses on derivative financial instruments and revaluations of property, plant, or equipment).





Balanced budget benchmark commentary

The balanced budget benchmark graph shows that in 2021-2017, Council's revenue was less than operating expenses. The Council is required to ensure that estimated revenue is sufficient to cover estimated operating costs unless Council resolves that in any particular year, it is financially prudent to fund a portion of operating costs from other sources, including reserve funds.

In the 2017 year, Council resolved to fund costs associated with particular activities from reserve funds, including funding from the general reserve for regional economic development, research and development, biodiversity restoration, stock truck effluent disposal sites and transport reserves for developmental transport activity.

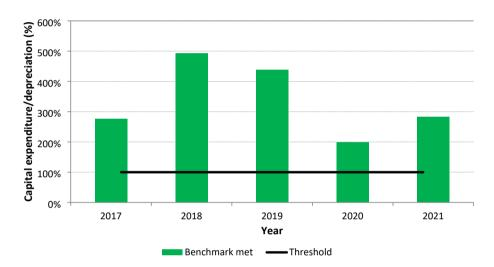
In the 2018-2021 years, Council resolved to fund costs associated with particular activities from reserves, with the activities most affected being the Environmental, Community and Transport activities.

Essential services benchmark

The following graph displays the Council's capital expenditure on network services as a proportion of depreciation on network services.

The Council's network services comprise flood protection and river management.

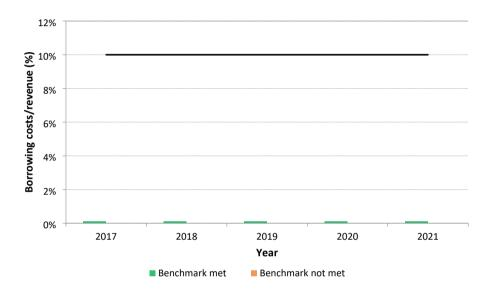
The Council meets this benchmark if its capital expenditure on network services equals or is greater than depreciation on network services.



Debt servicing benchmark

The following graph displays the Council's borrowing costs as a proportion of revenue (excluding development contributions, financial contributions, vested assets, gains on derivative financial instruments, and revaluations of property, plant, or equipment).

Because Statistics New Zealand projects the Council's population will grow more slowly than the national population growth rate, Council meets the debt servicing benchmark if its borrowing costs equal or are less than 10% of its revenue.

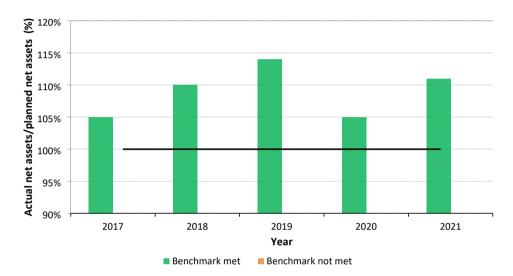


Debt control benchmark

The following graph displays the Council's actual net debt as a proportion of planned net debt. In this statement, net debt means financial liabilities less financial assets (excluding trade and other receivables).

The Council meets the debt control benchmark if its actual net debt equals or is less than its planned net debt.

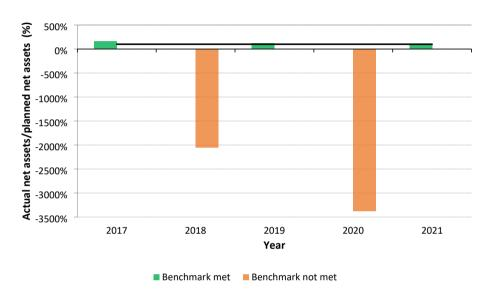
During the period 2016/17 to 2020/21, Council had budgeted net assets rather than net debt. For Council, the debt control benchmark is met if its actual net assets (financial assets, excluding trade and other receivables), less financial liabilities, equals or is more than its planned net assets.



Operations control benchmark

This graph displays the Council's actual net cash flow from operations as a proportion of its planned net cash flow from operations.

The Council meets the operations control benchmark if its actual net cash flow from operations equals or is greater than its planned net cash flow from operations.



Operations Control benchmark commentary

The Operations Control benchmark graph shows the actual net cash flow from operations as a percentage of the planned net cash flow from operations.

In the 2021 year, the actual cash flow from operations was a net inflow of \$271,000 compared to the planned net outflow of \$2,661,000. The major cause of this variance was an increase in grant revenue.

In the 2020 year, the actual cash flow from operations was a net outflow of \$2,272,000 compared to the planned net outflow of \$82,000. The major cause of this variance was an increase in service on water policy, science, and our emergency response to the COVID-19 pandemic.

In the 2019 year, the actual cash flow from operations was a net inflow of \$129,000 compared to the planned net outflow of \$1,357,000. The major cause of this variance was an increase in spending on capital projects, investment activities, in the current year.

In the 2018 year, the actual net cash flow from operations was a net outflow of \$5,729,000 compared to the planned net inflow of \$293,000. The major cause of this variance is associated with a lower revenue level than budgeted and an increased level of receivables than budgeted, concentrated on receivables from a small number of major organisations associated with transport projects.

In the 2017 year, the actual net cash flow from operations was a net inflow of \$3,173,000 compared to the planned net outflow of \$1,978,000.

Additional information

Rates Revenue

The rating base information in the table below is as at the preceding 30 June to the financial year shown in the table, and comprises the rating base for the region as a whole.

Otago Region	Rating Base Information for the Year Ended 30 June 2021	Rating Base Information for the Year Ended 30 June 2020
Total number of rating units	119,591	117,753
Total capital value of rating units	\$92,993,220,030	\$80,888,981,000
Total land value of rating units	\$49,147,606,280	\$41,964,349,700

Insurance of Assets

The total carrying value of all assets of the Council as at 30 June 2021 that are covered by insurance contracts amounts to \$16.978 million (2020: \$16.535 million) and the maximum amount to which they are insured is \$52.751 million (2020: \$48.008 million).

The total value of all assets of the Council as at 30 June 2021 that are self-insured amounts to \$97.637 million (2020: \$96.056 million).

Included in the value of self-insured assets are flood protection and drainage infrastructural assets of \$64.477 million (2020: \$62.822 million), land of \$29.060 million (2020: \$28.215 million), transport infrastructural assets and hardware of \$2.212 million (2020: \$0.321 million) and software of \$1.888 million (2020: \$4.699 million).

Flood protection and drainage infrastructural assets include floodbanks, protection works and drains and culverts. Assets of this nature are constructions or excavations of natural materials on the land, and have substantially the same characteristics of land, in that they are considered to have unlimited useful lives.

The Council does not maintain separate self-insurance funds, and considers that the level of reserve funds held is sufficient for the purpose of self-insuring assets that are not covered by insurance contracts.

As at 30 June 2021 the Council had not entered into any financial risk sharing arrangement for any assets held (2020: \$Nil).

Section four: The Organisation

Directory

Otago Regional Council councillors

A Noone Chairperson Deputy Chairperson Mlaws **Regional Councillors** H Calvert M Deaker A Forbes M Hobbs C Hope G Kelliher K Malcolm G Robertson **B** Scott K Wilson

Otago Regional Council executive staff

Chief Executive S Gardner **General Manager Corporate Services and Chief Financial Officer** N Donnelly General Manager Strategy, Policy and Science G Elsum **General Manager Operations G** Palmer **General Manager Regulatory and Communications** R Saunders **General Manager Governance, Culture and Customer** A Vercoe

Otago Regional Council details

Bankers Bank of New Zealand

Auditors Deloitte Limited on behalf of the

Auditor-General, Wellington

Solicitors Ross Dowling Marquet and Griffin

PO Box 1144, Dunedin

Principal office Philip Laing House, Level 2, 144

Rattray Street, Dunedin 9016

Website www.orc.govt.nz

Phone 0800 474 082

0800 800 033 (Pollution hotline)

Fmail customerservices@orc.govt.nz

Port Otago Limited

Chairperson Paul Rea **Deputy Chairperson** Pat Heslin Directors Tom Campbell Tim Gibson Jane Taylor Bob Fulton

Becky Lloyd **Kevin Winders**

Chief Executive

Office and depot locations

Offices

Dunedin office- Philip Laing House Monday to Friday. 8.00am to 5pm Closed on public holidays. Level 2 144 Rattray Street Dunedin 9016

Queenstown office

Monday to Friday. 8.00am to 4.30pm. Closed on public holidays. Terrace Junction 1092 Frankton Road Queenstown 9300

Depots

We have staff located at depots throughout the region.

Please note that depots do not service general enquiries or accept payments. Please contact us by email or phone for guidance or general enquiries.

Stafford Street Dunedin

70 Stafford Street Private Bag 1954 Dunedin 9054

Taieri

173 Dukes Road North North Taieri

Balclutha

Hasborough Place Balclutha 9230

Oamaru

32 Ribble Street Oamaru 9400

Palmerston

54 Tiverton Street Palmerston 9430

Alexandra office

William Fraser Building Dunorling Street Alexandra 9340

Cromwell

14 Rogers Street Cromwell 9310

Wanaka

185 Riverbank Road Wanaka 9382

Statement of compliance

In accordance with Part 3 of Schedule 10, Clause 34 of the Local Government Act 2002, the Council and management of Otago Regional Council confirm that all the statutory requirements in relation to the Annual Report have been complied with.

Andrew Noone Chairperson

Sarah Gardner
Chief Executive

Section five: Independent auditors' report

[Public entity letterhead]

27 October 2021

Heidi Rautjoki Deloitte Chartered Accountants PO Box 1245 Dunedin 9054

REPRESENTATION LETTER FOR THE YEAR ENDED 30 JUNE 2021

This representation letter is provided in connection with your audit, carried out on behalf of the Auditor-General, of the financial statements and statement of performance of Otago Regional Council and group for the year ended 30 June 2021 for the purpose of expressing an independent opinion about whether:

The financial statements:

- present fairly, in all material respects:
 - the financial position as at 30 June 2021; and
 - the financial performance and cash flows for the year then ended; and
- comply with generally accepted accounting practice in New Zealand in accordance with New Zealand Public Benefit Entity Public Sector Standards.

The statement of performance:

- presents fairly, in all material respects, the performance for the year ended 30 June 2021, including:
 - the performance achievements as compared with forecasts included in the statement of performance expectations for the financial year; and
 - the actual revenue and expenses as compared with the forecasts included in the statement of performance expectations for the financial year
- complies with generally accepted accounting practice in New Zealand.

We understand that your audit was carried out in accordance with the Auditing Standards issued by the Auditor-General, which incorporate the International Standards on Auditing (New Zealand).

General representations

To the best of our knowledge and belief:

- the resources, activities, and entities under our control have been operating effectively and efficiently;
- we have complied with our statutory obligations including laws, regulations, and contractual requirements; we have carried out our decisions and actions with due regard to minimising waste;
- we have met Parliament's and the public's expectations of appropriate standards of behaviour in the public sector (that is, we have carried out our decisions and actions with due regard to probity); and any decisions or actions have been taken with due regard to financial prudence

We also acknowledge that we have responsibility for designing, implementing, and maintaining internal control (to the extent that is reasonably practical given the size of Otago Regional Council and group) to prevent and detect fraud (a requirement of paragraph NZ40.1(a) in ISA (NZ) 240).

Representations on the financial statements and the statement of performance

We confirm that all transactions have been recorded in the accounting records and are reflected in the financial statements and statement of performance, and that, to the best of our knowledge and belief, having made such inquiries as we considered necessary for the purpose of appropriately informing ourselves:

- we have fulfilled our responsibilities for preparing and presenting the financial statements and the statement of performance as required by New Zealand Public Benefit Entity Public Sector Standards and,

in particular, that:

The financial statements:

- present fairly, in all material respects:
 - the financial position as at 30 June 2021; and
 - the financial performance and cash flows for the year then ended; and
- comply with generally accepted accounting practice in New Zealand in accordance with New Zealand Public Benefit Entity Public Sector Standards.

The statement of performance:

- presents fairly, in all material respects, the performance for the year ended 30 June 2021, including
 - the performance achievements as compared with forecasts included in the statement of performance expectations for the financial year; and
 - the actual revenue and expenses as compared with the forecasts included in the statement of performance expectations for the financial year.
- complies with generally accepted accounting practice in New Zealand.
- we believe the significant assumptions used by us in making accounting estimates, including those measured at fair value, are reasonable (a requirement of paragraph NZ22.1 in ISA (NZ) 540);
- we have appropriately accounted for and disclosed the related party relationships and transactions in the financial statements (a requirement of paragraph NZ26.1(b) in ISA (NZ) 550);
- we have adjusted or disclosed all events subsequent to the date of the financial statements and the statement of performance that require adjustment or disclosure (a requirement of paragraph NZ9.1 in ISA
- we believe the effects of uncorrected misstatements are immaterial, both individually and in the aggregate, to the financial statements and statement of performance as a whole. A list of the uncorrected misstatements is attached to this representation letter (a requirement of paragraph NZ14.1 in ISA (NZ) 450).
- we have disclosed all known actual or possible litigation and claims whose effects should be considered when preparing the financial statements. Where applicable, such litigation and claims have been accounted for and disclosed in accordance with New Zealand Public Benefit Entity Public Sector Standards (a requirement of paragraph NZ12.1 in ISA (NZ) 501).

Investment Property

Investment property is valued using the fair value model as detailed in the notes to the Council and consolidated

We believe that the measurement methods and significant assumptions adopted in determining the fair value of investment property are appropriate and consistently applied.

Investment in Shares in Port Otago Limited

Investment in Shares in Port Otago Limited is valued using the fair value model as detailed in the notes to the Council financial statements.

We believe that the measurement methods and significant assumptions adopted in determining the fair value of investment in shares in Port Otago Limited are appropriate and consistently applied.

Representations about the provision of information

We confirm that, to the best of our knowledge and belief, having made such enquiries as we considered necessary for the purpose of appropriately informing ourselves:
- we have provided you with:

- - all information, such as records and documentation, and other matters that are relevant to preparing and presenting the financial statements and the statement of performance; and unrestricted access to persons within the entity from whom you determined it necessary to obtain audit evidence
- we have disclosed to you the results of our assessment of the risk that the financial statements and statement of performance may be materially misstated as a result of fraud (a requirement of paragraph
- NZ40.1(b) in ISA (NZ) 240); we have disclosed to you all information in relation to fraud or suspected fraud that we are aware of and that affects the entity and involves:
 - management:
 - employees who have significant roles in internal control; or
 - employees who have significant roles in internal control, or others where the fraud could have a material effect on the financial statements and the statement of performance (a requirement of paragraph NZ40.1(c) in ISA (NZ) 240).
- we have disclosed to you all information in relation to allegations of fraud, or suspected fraud, affecting the entity's financial statements and statement of performance communicated by employees, former employees, analysts, regulators, or others (a requirement of paragraph NZ40.1(d) in ISA (NZ) 240)
- we have disclosed to you all known instances of non-compliance or suspected non-compliance with laws and regulations whose effects should be considered when preparing financial statements and the statement of performance (a requirement of paragraph NZ17.1 in ISA (NZ) 250 (Revised)); we have provided you with all the other documents ("other information") which will accompany the financial
- statements and the performance information which are consistent with one another, and the other
- information does not contain any material misstatements. we have disclosed the identity of the related parties, all of their relationships, and all of their transactions of which we are aware (a requirement of paragraph NZ26.1(a) in ISA (NZ) 550); and

Publication of the financial statements and statement of service performance and related audit report on a website

- The Council accepts that it is responsible for the electronic presentation of the audited financial statements
- and statement of service performance.

 The electronic version of the audited financial statements and statement of service performance and the related audit report presented on the website are the same as the final signed version of the audited financial statements and statement of service performance and audit report.
- We have clearly differentiated between audited and unaudited information on the website and understand the risk of potential misrepresentation without appropriate controls.
- We have assessed the security controls over audited financial and service performance information and the related audit report, and are satisfied that procedures are adequate to ensure the integrity of the information provided.
- Where the audit report on the full financial statements and statement of service performance is provided on a website, the financial statements and statement of service performance are also provided in full.

Going concern basis of accounting

We confirm that, to the best of our knowledge and belief, the Otago Regional Council and group has adequate resources to continue operations at its current level for the foreseeable future. For this reason, the Councillor's continues to adopt the going concern basis of accounting in preparing the financial statements and the statement of performance for the year ended 30 June 2021. We have reached this conclusion after making enquiries and having regard to circumstances that we consider likely to affect the Otago Regional Council and group during the period of one year from the date of this letter and to circumstances that we know will occur after that date which could affect the validity of the going concern basis of accounting.

We consider that the financial statements and the statement of performance adequately disclose the circumstances, and any uncertainties, surrounding the adoption of the going concern basis of accounting by the Otago Regional Council and Group.

Throughout the year, the Otago Regional Council and group has complied with the requirements of its banking arrangements, debenture trust deeds, or negative pledge agreements, including those relating to its net tangible assets ratios (a requirement of paragraph NZ 16.1 in ISA (NZ) 570).

The representations in this letter are made at your request, and to supplement information obtained by you from the records of the Otago Regional Council and group and to confirm information given to you orally.

Yours faithfully		
Chairperson		
Chief Executive	е	

Appendix 1: Summary of Unadjusted Misstatements

COUNCIL:

	I			
Unadjusted misstatements identified	Assets Dr/(Cr) (\$'000)	Liabilities Dr/(Cr) (\$'000)	Equity Dr/(Cr) (\$'000)	Profit or loss Dr/(Cr) (\$'000)
Current year:				
Incorrect classification of vested assets	(190)	-	-	190
Prior year:				
Interest accrual not reversed	-	-	97	(97)
Accrued expenses not accrued	-	·	192	(192)
Total	(190)		289	(99)

GROUP:

Unadjusted misstatements identified	Assets Dr/(Cr) (\$'000)	Liabilities Dr/(Cr) (\$'000)	Equity Dr/(Cr) (\$'000)	Profit or loss Dr/(Cr) (\$'000)
Current year:				
Incorrect classification of vested assets	(190)	-	-	190
Over accrual of ACC expense in the current year by POL	-	427	-	(427)
Prior year				
Interest accrual not reversed	-	-	97	(97)
Accrued expenses not accrued	-	-	192	(192)
POL fair value adjustment	-	-	(1,748)	1,748
Total	(190)	427	(1,459)	1,222

Appendix 2: Summary of Omitted Disclosures

Omitted disclosures assessed by management as not being material

Operating Leases as Lessor - Council - No commitments schedule in required bands (less than 1 year, 1 – 5 years, > 5 years)

Financial Instruments – contractual maturity analysis expanded into time bands (less than 1 year, 1-5 years, >5 years)

Financial Instruments - Council - Interest rate sensitivity analysis

Financial Instruments – Derivative Financial Instrument disclosures

Statement of Changes in Net Assets/Equity – there is no budget column included in the statement of changes in net assets/equity

7.2. Mana to Mana - Update

Prepared for: Council
Report No. GOV2142

Activity: Governance Report

Author: Amanda Vercoe, GM Governance, Culture and Customer

Endorsed by: Cr Andrew Noone, Chairperson

Date: 27 October 2021

PURPOSE

[1] To provide an opportunity for Council to reaffirm its shared commitment to its partnership with local iwi and the Treaty of Waitangi, to share the updated Mana to Mana Terms of Reference with Council, and seek agreement to ask Mana to Mana to consider expanding the membership to all Councillors.

EXECUTIVE SUMMARY

- [2] The ORC has a long-standing relationship with local iwi, which was formalised via a Memorandum on Understanding in 2003, and by the establishment of a governance group called Mana to Mana in 2011.
- [3] At the most recent Mana to Mana meeting (14 September 2021), Chair Noone undertook to ensure there was a relationship-building commitment going forward by Council, and a shared understanding of the Mana to Mana Terms of Reference, ORC's Treaty of Waitangi commitments, as well as Te Mana o Te Wai by ORC Councillors.

RECOMMENDATION

That the Council:

- 1) Notes this report.
- Reaffirms Councillors' commitment to ORC's partnership with iwi, and the Treaty of Waitangi.
- 3) **Notes** the updated Mana to Mana Terms of Reference.
- Requests the Chair to request Mana to Mana to consider expanding the membership to all 12 Councillors.
- 5) **Notes** that Mana to Mana operates on the basis of consensus.
- 6) Notes Councillors' commitment to ongoing bicultural competency learning.

BACKGROUND

[4] Mana to Mana was established in 2011, in order to serve as a forum for structured and robust Governance level engagement between Kāi Tahu and the Otago Regional Council, and to strengthen collaboration on environmental management.

- [5] It sits alongside the legislative requirements of local government to engage with Māori, to support the building of relationships in order to work together. It has historically been the forum for partnership discussion and raising issues.
- [6] This year the ropu (group) reviewed its Terms of Reference (ToR) and committed to resigning them, in order to demonstrate the strengthening of the partnership [this has been delayed due to COVID Alert Levels]. The updated ToR are attached.
- [7] Mana to Mana has met quarterly this year, with meetings focussed on developments in the Proposed Regional Policy Statement, the development of the Land and Water Regional Plan, local government reform, and emerging priorities in the shared environmental management space. At its most recent meeting, concerns were raised by iwi about the ORC governors' response to the Manuherekia minimum flows Notice of Motion.
- [8] In response, Chair Noone undertook to ensure there was a relationship-building commitment going forward, a shared understanding of the Mana to Mana Terms of Reference, Treaty of Waitangi commitments, as well as Te Mana o Te Wai by ORC Councillors going forward.

DISCUSSION

Commitment to Principles of the Relationship

- [9] The Mana to Mana ToR outline core principles that both Kāi Tahu and the Council are committed to:
 - To give effect to the Treaty of Waitangi and the key principles determined by the Courts
 - b. To work collaboratively in good faith and in a spirit of cooperation
 - c. To address any conflict or tension openly and constructively, and
 - d. To act in ways that enhances the Mana of each party
- [10] Support for resigning the ToR reflects a shared commitment to the principles above.

ORC membership of Mana to Mana

[11] The ToR currently provide for the ORC Chair, plus six Councillors to be members. At a meeting on 29 September 2021, Council resolved to:

"Request that staff arrange that all Councillors will become members of Mana to Mana, subject to Chair's consultation with Mr Ellison"

[12] Following discussion with Mr Edward Ellison and the Chair, it would be appropriate to ask Mana to Mana to consider expanding the membership at its next meeting on 9 November 2021. Mana to Mana is a consensus based ropu and it will be important to protect the integrity of that, if an expanded membership is agreed.

Council commitment to bicultural competency

- [13] In order to fulfil the Council's commitments to the partnership, Councillors also requested via resolution on 29 September 2021, that staff organise a bicultural competency workshop.
- [14] Bicultural competency is the ability to work alongside Te Ao Māori (Māori worldview) with confidence and understand how it is relevant to the work ORC does. People who are biculturally competent are usually able to relate to other ideas and people in a more

flexible and adaptable manner, in addition to working towards a greater relationship between Council and mana whenua. It can include Te Reo, Tikanga, Treaty of Waitangi and how it is honoured in practice, Te Mana O Te Wai, and marae protocols.

[15] Staff are working with Aukaha to set up a learning opportunity. In consultation with the Chair, a noho marae (overnight stay at the marae) is being arranged for early 2022. This will enable a number of learning modules to be discussed to support Councillors' engagement.

OPTIONS

- [16] The Treaty of Waitangi and various acts provide a legislative requirement for the Council to engage with Māori, and mana whenua, in the case of the Resource Management Act.
- [17] The ORC Chair undertook to seek a governance commitment to the partnership, in order to support the work that Council has underway.
- [18] Council can choose how it expresses its support for the partnership.

CONSIDERATIONS

Strategic Framework and Policy Considerations

- [19] There are legislative requirements throughout the Local Government Act, Resource Management Act and others that require ORC to engage with Māori and mana whenua. ORC Strategic Directions has the partnership with Kāi Tahu embedded throughout the work ORC does. The draft He Mahi Rau Rika (Significant, Engagement and Māori Participation Policy) also outlines why and how we work with Māori and mana whenua.
- [20] A strong governance partnership is important to the success of these strategic and policy documents.

Financial Considerations

[21] Nil.

Significance and Engagement

[22] A strong partnership with Māori and mana whenua is important to support ORC's significance and engagement considerations.

Legislative and Risk Considerations

- [23] There are legislative requirements throughout the Local Government Act, Resource Management Act and others that require ORC to engage with Māori and mana whenua.
- [24] Not engaging, or not engaging well, risks poorer outcomes for the community, and legislative challenge.

Climate Change Considerations

[25] Nil.

Communications Considerations

[26] Follow up on the Council decisions will need to be communicated to iwi partners through Mana to Mana.

NEXT	STEPS

[27] As above.

ATTACHMENTS

1. Mana to Mana Terms of Reference Updated 24 March 2021 Ver 2 [7.2.1 - 5 pages]

Mana-to-Mana

Kāi Tahu ki Otago Papatipu Rūnanga & Otago Regional Council

Terms of Reference

Reviewed April 2021

1. Background

- 1.1 Kāi Tahu Papatipu Rūnanga ki Otago (Kāi Tahu) and the Otago Regional Council (the Council) have a mutual and common interest in exercising effective and sustainable kaitiakitanga/stewardship over the diverse and unique Otago environment. Accordingly, both parties are committed to actively developing and implementing initiatives that strengthen the relationship of the two parties in order to achieve enhanced intergenerational outcomes within the natural and developed environments of the Otago region.
- 1.2 In 2003, Kāi Tahu and the Council entered into a Memorandum of Understanding that recognized and sought to provide for increased participation of Kāi Tahu in Otago's environmental management. This document seeks to further progress the relationship of the parties, and in particular, to provide for a process wherein the intent and expectations underlying the Memorandum of Understanding may be more effectively advanced.
- 1.3 Given the mutual desire of both parties to work collaboratively in a more structured and effective manner, a Mana-to-Mana governance level forum is being pursued as a key element of the relationship. These Terms of Reference seek to provide greater clarity on the role, objectives and operations of this forum.

2. Mana-to-Mana

- 2.1 The parties to the Mana-to-Mana Group shall consist of Kāi Tahu Papatipu Rūnanga and the Otago Regional Council.
- 2.2 Kāi Tahu representation shall consist of:
 - a. Te Rūnanga o Moeraki; as represented by the Chairperson or delegate
 - Kati Huirapa Rūnaka ki Puketeraki; as represented by the Chairperson, or delegate
 - c. Te Rūnanga o Ōtākou; as represented by the Chairperson, or delegate
 - d. Hokonui Rūnanga; as represented by the Chairperson, or delegate

- 2.3 Council representation shall consist of:
 - a. Chairperson, Otago Regional Council; and
 - b. Six (6) additional Councillors.

3. In Attendance

3.1 The Chief Executive, Otago Regional Council, Chief Executive, Aukaha, and Kaupapa Taiao Manager, Te Ao Marama Inc, shall attend meetings in a supporting capacity in order to deliver and report upon outcomes agreed to by the Mana-to-Mana Group and report on progress on the joint work programme.

4. Mana-to-Mana Aims and Objectives

- 4.1 The overarching aims of the Mana-to-Mana Group are to strengthen the collaboration of the parties in environmental management, and to serve as a forum for structured and robust Governance level engagement between Kāi Tahu and the Council.
- 4.2 Specific objective of the Mana-to-Mana Group are:
 - a. to provide a forum for relationship strengthening and collaboration on improving environmental sustainability;
 - b. identifying opportunities and mechanisms for Kāi Tahu to contribute to Council decision-making processes:
 - c. to ensure the Council is aware of and responsive to Tangata Whenua values, aspirations and priorities in respect to the environment;
 - d. to explore, develop and implement protocols for a multi-level structured engagement process between Kāi Tahu and the Council;
 - e. to explore, develop and implement institutional arrangements that enhance the Council's responsiveness to and engagement with Kāi Tahu;
 - f. to explore, develop and implement institutional arrangements that enhance Kai Tahu responsiveness to and engagement with the Council;
 - g. to set and oversee a broad ranging and robust joint work programme that covers; Resource Management, Resource Inventory, Working Protocols, Iwi Values and Statutory Processes;
 - h. the joint work programme will be incorporated into the Council Annual Plan and Rūnanga Plans at appropriate times; and
 - to review and amend, as required, the Memorandum of Understanding and other relevant documents to reflect shared outcomes sought under these Terms of Reference.

5. Mana-to-Mana Principles of Relationship

5.1 To fulfill the objectives of the Group, both Kāi Tahu and the Council are mutually committed:

- a. To give effect to the Treaty of Waitangi and the key principles determined by the Courts;
- b. To work collaboratively in good faith and in a spirit of cooperation;
- c. To address any conflict or tension openly and constructively; and
- d. To act in ways that enhances the Mana of each party.

6. Timeframe

6.1 The group was established on 22 March 2011. The Terms of Reference for the group will be reviewed periodically at the mutual agreement of the parties.

7. Acknowledgements of Parties

- 7.1 The parties acknowledge:
 - a. The Treaty of Waitangi is a founding document of Aotearoa and Te Waipounamu. It lays an important foundation for relationships between lwi, the Crown and by delegation Local Government;
 - b. The Chairpersons of Kāi Tahu ki Otago Papatipu Rūnanga have been mandated by their respective Rūnanga to engage with the Council and to serve on the Group on behalf of their respective Rūnanga; and
 - c. The Chairperson and Nominated Councillors are mandated as the Council representatives on the Group.
 - d. Upoko may choose to attend meetings.

Standard Operating Procedures

8. Meetings, Administration, & Costs

- 8.1 The meetings will be co-Chaired by one Rūnaka member and one Councillor.
- 8.2 Wherever possible, the parties shall seek to rotate hosting responsibilities for each meeting, with the aim of holding some meetings at one of the Kai Tahu Marae.
- 8.3 The Council shall provide administrative support to the Group, including:
 - a. convening meetings,
 - b. providing a minute taker; and
 - c. circulating meeting agendas.

9. Notice of Meetings

- 9.1 Written notice of all meetings shall be agreed upon and notified 14 working days before the date of the meeting.
- 9.2 The Group shall convene a minimum of 4 meetings per annum.

9.3 Every notice of a meeting shall state the place, day and time of the meeting and shall also state the subject matter in the form of an agenda.

10. Agenda

- 10.1 Both parties shall be responsible for development of and contribution to the agenda for each Group meeting
- 10.2 The agenda shall be circulated no later than 7 days working days before the date of the meeting.
- 10.3 Agenda items are to align with the Aims and Objectives of the Group.

11. Minutes

11.1 Administrative support shall keep a record of items discussed at meetings, to be noted by the Group at the subsequent meeting.

12. Decision Making Process

12.1 Will operate on the basis of consensus.

13. Costs

13.1 Each party shall cover individual expenses, unless by prior agreement.

14. Interested Parties

- 14.1 The parties to this agreement recognise that the relationship enshrined in these Terms of Reference are not exclusive, and that both parties may develop and maintain relationships with other interested parties that may assist in the furtherance of individual or shared objectives.
- 14.2 For the purposes of clause 14.1, interested parties may include;
 - a. Te Rūnanga o Ngāi Tahu
 - b. Murihiku / Te Ao Marama
 - c. Councils of Otago



Council Meeting 2021.10.27

Name:

Date:

7.3. He Mahi Rau Rika - Significance, Engagement and Māori Participation Policy - Adoption

Prepared for: Council

Report No. COMS2105

Activity: Community: Governance & Community

Author: Richard Saunders, General Manager Regulatory and Communications

Endorsed by: Richard Saunders, General Manager Regulatory and Communications

Date: 27 October 2021

PURPOSE

[1] This report presents Otago Regional Council's (ORC) draft He Mahi Rau Rika – Significance, Engagement and Māori Participation Policy for adoption.

EXECUTIVE SUMMARY

- [2] At the Strategy and Planning Committee on 7 July 2021 a draft He Mahi Rau Rika Significance, Engagement and Māori Participation Policy was approved for consultation.
- ORC has completed public consultation on the draft He Mahi Rau Rika. Two submissions were received, and a hearing was held on 16 September 2021. The Hearings Panel recommended that the draft He Mahi Rau Rika be approved for adoption.

RECOMMENDATION

That the Council:

- 1) Notes this report.
- 2) Adopts He Mahi Rau Rika Significance, Engagement and Māori Participation Policy.
- 3) **Acknowledges** and thanks the submitters on the draft He Mahi Rau Rika Significance, Engagement and Māori Participation Policy.
- 4) **Acknowledges** and thanks Councillors Deaker, Wilson and Scott for their work on the Hearings Panel.
- 5) **Notes** that the staff will include a discussion on engagement with Maata Waaka at a future Mana to Mana meeting.
- 6) **Notes** that staff will engage with submitters to discuss opportunities to improve engagement with Maata Waka.
- 7) **Notes** that performance against He Mahi Rau Rika Significance, Engagement and Māori Participation Policy will be evaluated annually.

BACKGROUND

[4] The Local Government Act 2002 (LGA2002) outlines the requirement for every local authority to adopt a Significance and Engagement Policy setting out an approach to identifying the degree of significance attached to issues, proposals, assets, decisions, and activities and providing clarity about how and when communities can expect to be engaged in decisions.

- [5] Work on ORC's Strategic Directions in 2020 identified the need to better meet ORC's responsibilities to our mana whenua partners and confirmed a commitment to undertake effective engagement with our communities.
- [6] Additionally, a review of the overall approach to communications and engagement at ORC is being implemented. This process included a series of interviews with councillors, senior managers, mana whenua and key stakeholders to identify opportunities to improve our delivery.
- [7] Through these workstreams an opportunity was identified to embed our commitment to partnership with mana whenua within a new Significance and Engagement Policy. This policy would also provide a clear and updated framework on when and how we will engage with lwi more broadly, and the wider community as part of decision-making processes.
- [8] The Governance, Communications and Engagement Committee noted the drafting of the new Significance, Engagement and Māori Participation Policy at the 10 February 2021 meeting. The requirement to complete a Special Consultative Procedure was also noted.
- [9] A draft He Mahi Rau Rika Otago Regional Council Significance, Engagement and Māori Participation Policy (He Mahi Rau Rika) was developed in partnership with mana whenua and with the principles of Te Tiriti o Waitangi being front of mind. These principles are set out in the Crown Treaty Framework and include partnership, participation and protection.
- [10] The draft SEMP was approved for consultation at the Strategy and Planning meeting on 7 July 2021. Councillors Deaker, Wilson and Scott were appointed to hear and consider submissions.

DISCUSSION

- Public consultation on the draft policy commenced on 19 July 2021 and closed on 16 August 2021. Two submissions were received with one submitter wishing to be heard.
- [12] A hearing was held on 16 September 2021. A copy of the report from the Hearings Panel is included as Attachment 1.
- [13] The Hearings Panel recommended that the policy be adopted by Council. Additionally, the panel requested that a discussion occurs at Mana to Mana to explore opportunities for the appropriate inclusion of Maata Waka in ORC governance groups and engagement activities. The panel also requested that staff engage directly with a submitter, Mr Kiore, to discuss options for increasing engagement with Maata Waka in Otago.
- [14] The full list of recommendations from the Hearings Panel were:
 - a. **Receives** the submissions from Mathew Kiore and Aukaha.
 - b. **Thanks** Mathew Kiore and Aukaha for their submissions on the draft He Mahi Rau Rika Significance, Engagement and Māori Participation Policy.
 - c. **Recommends** the draft He Mahi Rau Rika Significance, Engagement and Māori Participation Policy is adopted by Council without changes.

- d. **Requests** that staff include at a future Mana to Mana meeting a discussion on the appropriate inclusion of Maata Waka in He Mahi Rau Rika and/or governance groups.
- e. **Requests** that staff engage with Mr Kiore to discuss options for increasing engagement with Mata Waka in Otago.
- f. **Requests** that ORC's performance against He Mahi Rau Rika is evaluated annually and reported to the Governance, Communications and Engagement Committee.
- [15] He Mahi Rau Rika has been through a design process in partnership with mana whenua and is now ready for adoption. A copy of the final draft He Mahi Rau Rika Significance, Engagement and Māori Participation Policy is included at Attachment 2.

OPTIONS

[16] **Option 1** – Adopt the Policy, He Mahi Rau Rika – Significance, Engagement and Māori Participation Policy

Advantages:

- The new policy makes a public commitment to partnership and engagement which is consistent with the strategic directions approved by Council.
- The adopted policy will confirm the ORC's commitment to a closer partnership with mana whenua.
- Engagement and communication with Iwi, stakeholders and the Otago community will be consistent and meet the public commitments set out in the policy

Disadvantages

- It is anticipated that some projects will incur additional costs to ensure they undertake engagement consistent with the new policy.
- [17] **Option 2** Adopt the Policy with Changes

Subject to the nature of the changes the advantages and disadvantages of this option are considered to be the same as option 1.

[18] **Option 3** – The Policy is not adopted

Advantages:

 There will be no potential additional costs incurred to upcoming projects in ensuring they meet the new policy.

Disadvantages

- ORC will not have a policy which supports the achievement of the approved strategic directions.
- ORC will not confirm its public commitment to a partnership with mana whenua through this updated policy
- Engagement and communication with Iwi, stakeholders and the community will remain inconsistent in the absence of a clear policy.
- [19] The recommended option is Option 1, to adopt He Mahi Rau Rika Significance, Engagement and Māori Participation Policy

CONSIDERATIONS

Strategic Framework and Policy Considerations

[20] He Mahi Rau Rika – Significance, Engagement and Māori Participation Policy is consistent with the recently approved strategic directions. It directly delivers on our commitments to 'partner with mana whenua and make Mātauranga Kāi Tahu an integral part of our decision making' and to 'effectively engage communities'.

Financial Considerations

[21] There are no financial considerations associated with this report.

Significance and Engagement

- [22] The policy will replace the existing Significance and Engagement policy. Legal Services has confirmed that the new policy meets the requirements of the Local Government Act.
- [23] In accordance with the Local Government Act a special consultative process was completed.

Legislative and Risk Considerations

[24] ORC is required to have a Significant and Engagement Policy. This policy will fulfil this requirement.

Climate Change Considerations

[25] There are no climate change considerations associated with this report.

Communications Considerations

[26] He Mahi Rau Rika – Significance, Engagement and Māori Participation Policy is ORC's public commitment to partner with mana whenua and engage with our community. Following adoption, guidance will be provided to staff to ensure that the commitments within the policy are met.

NEXT STEPS

- [27] Following adoption, the new policy will be shared with mana whenua and key stakeholder groups to make them aware of the commitments ORC are making to partnership and engagement.
- [28] Performance against the policy will be evaluated annually and reported to the Governance, Communications and Engagement Committee.
- [29] Staff will include a discussion at an upcoming Mana to Mana meeting on future engagement opportunities with Maata Waaka.

ATTACHMENTS

- 1. Hearing Panel Report He Mahi Rau Rika [7.3.1 3 pages]
- 2. He Mahi Rau Rika: ORC Significance, Engagement and Māori Participation Policy [7.3.2 17 pages]

Report from the Hearings Committee: He Mahi Rau Rika – Significance, Engagement and Maori Participation Policy

Author: Councillor Michael Deaker, Hearings Committee Chair

Date: 28 September 2021

PURPOSE

[1] This report presents the outcome of the hearing committee's consideration of submissions received on the draft He Mahi Rau Rika – Significance, Engagement and Maori Participation Policy (SEMP).

EXECUTIVE SUMMARY

- [2] The draft SEMP was approved for consultation at the Strategy and Planning meeting on 7 July 2021.
- [3] Two submissions were received with one submitter wishing to be heard. A late change of availability meant that this submitter could not attend on the date arranged. In lieu of attendance the submitter sent some further information for the consideration of the hearings panel.
- [4] The hearings panel considered the submissions received at a meeting on 16 September 2021 and recommended that the draft SEMP be adopted by Council.

RECOMMENDATION

That the Hearings Panel:

- 1) Receives the submissions from Mathew Kiore and Aukaha.
- 2) **Thanks** Mathew Kiore and Aukaha for their submissions on the draft He Mahi Rau Rika Significance, Engagement and Maori Participation Policy.
- Recommends the draft He Mahi Rau Rika Significance, Engagement and Maori Participation Policy is adopted by Council without changes.
- 4) **Requests** that staff include at a future Mana to Mana meeting a discussion on the appropriate inclusion of Maata Waka in He Mahi Rau Rika and/or governance groups.
- 5) **Requests** that staff engage with Mr Kiore to discuss options for increasing engagement with Mata Waaka in Otago.
- 6) Requests that ORC's performance against He Mahi Rau Rika is evaluated annually and reported to the Governance, Communications and Engagement Committee.

BACKGROUND

[5] The Local Government Act 2002 (LGA2002) outlines the requirement for every local authority to adopt a Significance and Engagement Policy setting out an approach to identifying the degree of significance attached to issues, proposals, assets, decisions, and activities and providing clarity about how and when communities can expect to be engaged in decisions.

- [6] Work on ORC's Strategic Directions in 2020 identified the need to better meet ORC's responsibilities to our mana whenua partners and confirmed a commitment to undertake effective engagement with our communities.
- [7] Additionally, a review of the overall approach to communications and engagement at ORC is being implemented. This process included a series of interviews with councillors, senior managers, mana whenua and key stakeholders to identify opportunities to improve our delivery.
- [8] Through these workstreams an opportunity was identified to embed our commitment to partnership with mana whenua within a new Significance and Engagement Policy. This policy would also provide a clear and updated framework on when and how we will engage the wider community as part of decision-making processes.
- [9] The Governance, Communications and Engagement Committee noted the drafting of the new Significance, Engagement and Māori Participation Policy at the 10 February 2021 meeting. The requirement to complete a Special Consultative Procedure was also noted.
- [10] A draft He Mahi Rau Rika Otago Regional Council Significance, Engagement and Māori Participation Policy was developed in partnership with mana whenua.
- [11] The draft SEMP was approved for consultation at the Strategy and Planning meeting on 7 July 2021.

DISCUSSION

- [12] Public consultation of the draft SEMP was undertaken between 19 July 2021 and 16 August 2021 and was advertised in the ODT and community papers during the week of the 24 July 2021.
- [13] At the end of the consultation period two submissions were received.
- [14] One submission was received from Aukaha supporting the draft SEMP. This submission was received by the panel who also thanked Aukaha for their ongoing support of ORC's work programme.
- [15] A submission was received from Mathew Kiore. Mr Kiore wished to be heard in support of his submission. A hearing was set up accordingly however other commitments prevented Mr Kiore from attending. An additional email was received from Mr Kiore outlining key points to support his submission.
- [16] The panel received and thanked Mr Kiore for his articulate submission. The issue of engagement with Maata Waka was of interest to the panel and a recommendation will be made for staff to follow that up.
- [17] Mr Kiore's submission was in support of the strong relationship established between ORC and mana whenua. Further to that Mr Kiore's submission strongly advocates for increased focus on Maata Waka relationships as many Māori live outside their tribal area. Mr Kiore would like to see provision for the inclusion of Maata Waka on governance groups at ORC.


- [18] The panel questioned Mr Saunders on whether Maata Waka was provided for in the draft SEMP. Mr Saunders confirmed that there was no specific reference to Maata Waka in the document. The draft SEMP does make reference to ORC's obligations under the Local Government Act 2002 (LGA) which includes a responsibility to facilitate participation by Māori in local decision making processes.
- The panel support exploring the options available to increase engagement with Maata Waka. It was agreed by the panel to request that staff refer this issue to Mana to Mana for a discussion on the options available and engage with Mr Kiore to seek his opinion on suitable options.

Date: 14 October 2021

Meeting Concluded

Signed:

Councillor Michael Deaker (Hearing Panel Chair)





Introduction

The purpose of Otago Regional Council's (the Council's) engagement with mana whenua, stakeholders, and the community is to enable people to contribute to Council decision making in a transparent and equitable way, enabling better outcomes for the region.

The Council's Significance, Engagement and Māori Participation Policy sets out how engagement and communications will occur, including with Māori in recognition of our partnership approach. The policy:

- sets out the Council's approach to engagement, including commitments and practice principles;
- outlines how the Council will facilitate working with and partnering with Māori:
- identifies how and when stakeholders and communities can expect to be engaged in, or specifically consulted on, decisions about issues, proposals, assets, decisions, and activities; and
- enables the Council and our communities to understand the significance that the Council places on certain issues, proposals, assets, decisions, and activities. This enables us to meet the requirements of the Local Government Act 2002 Section 76AA.

The Significance, Engagement and Māori Participation Policy applies across the Council. When assessing the degree of significance and deciding on appropriate engagement or consultation processes, Council must comply with all relevant legislative requirements for consultation and honour any agreements it has entered into.

Engagement with Māori is a requirement of legislation and a key part of engagement for the Council. We aspire to go beyond statutory responsibilities to ensure meaningful engagement with mana whenua based on the principles of partnership of the Treaty of Waitangi / Te Tiriti o Waitangi.

Mana whenua are Māori who are of this place, whose whakapapa, traditions, and histories are provenanced to the Otago Region. To recognise the value that engagement with mana whenua adds through the sharing of their knowledge and wisdom, the policy sets out how the Council works with Kāi Tahu, as mana whenua and representatives of the Treaty partner in the region, to develop a trusted and enduring relationship, and to enable the development of mana whenua capacity to contribute to decision making.

As an overall principle, the greater involvement of Māori in local government activity, including Māori whose whakapapa to land and place is elsewhere in New Zealand, is recognised and supported. However, such involvement does not substitute for the role of Kāi Tahu as mana whenua and Treaty partners.

This policy does not apply to decision making under the Resource Management Act 1991 and/or other legislation that includes a prescribed consultative or engagement process. Such processes are often minimum process requirements and do not preclude other, informal methods of consultation and engagement.



ORC Significance, Engagement and Māori Participation Policy V4. FEB 2021

Kā Kika Tauraki me kā Wero




Commitments and Challenges

Our organisational vision is that "Otago's communities, through engagement, trust us to make well-informed decisions and enable solutions.'

This requires an effective approach to engagement and communications so that the people of Otago can have trust and confidence in our decision-making processes and our actions.

To enable this vision, Council has made a commitment to the following areas:

- Effectively engage communities;
 Collaborate to deliver;
 Make decisions which are evidence-based and timely; and Focus on customer needs.



Mahi Katahi ki te Mana Whenua

Māori participation

Various Acts provide a legislative requirement for the Council to engage with Māori. The Local Government At 2002 (LGA) requires local authorities to facilitate participation by Māori in local decision-making processes. This recognises and respects the Crown's responsibility to take account of the principles of the Treaty of Waitangi /Te Tiriti o Waitangi and to maintain and improve opportunities for Māori to contribute to and partner in local government decision making processes. These requirements are additional to general policies and processes for community engagement.

Mana whenua are the tangata whenua who hold traditional customary authority and maintain contemporary relationships within an area determined by whakapapa, resource use and ahīkaroa (the long burning fires of occupation). In Otago, Kāi Tahu are mana whenua. The four Kāi Tahu ki Otago Rūnaka are Te Rūnanga o Mōeraki, Kāti Huirapa Rūnaka ki Puketeraki, Te Rūnanga o Ōtākou and Hokonui Rūnanga, with three marae located in the region. Awarua Rūnanga, Waihopai Rūnaka and Ōraka Aparima Rūnaka also share interests in South Otago, the Mata-au Clutha River, and the inland lakes and mountains. Enabling mana whenua engagement will help ensure that Council can take into account the relationship of Māori and their culture and traditions with their ancestral land, water, sites, wāhi tapu, valued flora and fauna and other taonga as required by legislation (LGA, Section 77(1)(c)).

The LGA has many references to the participation of Māori including actively fostering the development of Māori capacity to enable their contribution to decision making and working with Māori to further community outcomes (in particular LGA sections 4, 14, 77, 81 and 82).

For the Council, these legislative requirements are considered a bottom line. We aspire to go beyond these statutory responsibilities to ensure meaningful engagement with mana whenua which recognises the principles of partnership of the Treaty. This also recognises the value that engagement with mana whenua adds through the sharing of their knowledge and wisdom.







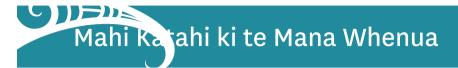
Ōtākou Marae Credit: Te Rūnanga o Ngāi Tahu



ORC Significance, Engagement and Māori Participation Policy V4. FEB 2021



Council Meeting 2021.10.27



Engagement with Mana Whenua

Our commitment is to partner with mana whenua and make mātauranga Kāi Tahu an integral part of our decision-making. This recognises the status of mana whenua as the Treaty partner in the Otago region and the need to continue the journey that Council has begun to more effectively involve Māori in decision making. This includes acknowledging historic grievances and respecting Kāi Tahu ki Otago customs and beliefs when engaging with mana whenua.

The process of engagement is based on continuing to build trusted and enduring relationships which requires an ongoing commitment. Council has committed to a range of channels and relationships to enable mana whenua participation, support the development of capability, and build relationships.

These include the following activities and commitments:

Table 1: Council relationship arrangements with mana whenua

Relationship element	Key aspects
Mana to Mana agreement and relationship	This enables councillors and Rūnanga Chairs / Upoko to regularly meet to identify and agree key areas for engagement and partnership.
lwi representation on Strategy and Planning Committee	Two mana whenua representatives with full voting rights have been appointed on the Strategy and Planning Committee.
Mana Whakahono a Rohe (Future work programme)	This RMA partnership agreement will provide a process for development of relationships and building a partnership approach to RMA processes and decision making.
2003 Memorandum of Understanding and Protocol between Otago Regional Council, Te Rūnaka Kāi Tahu and Kāi Tahu ki Otago for Effective Consultation and Liaison	This agreement helps to clarify how Council will engage with Kāi Tahu ki Otago on a range of issues. There are four Kāi Tahu ki Otago Rūnaka being: Te Rūnanga o Mōeraki; Kati Huirapa Rūnaka ki Puketeraki; Te Rūnanga o Ōtākou; and Hokonui Rūnanga.
Land and Water Regional Plan Governance Structure	This includes both mana whenua representatives on the Governance Group as well as the regional working group level.



ORC Significance, Engagement and Māori Participation Policy V4. FEB 2021

•



Relationship element	Key aspects
Charter of understanding with Te Ao Marama and Southland Rūnaka; and participation in Southland Te Rōpū Taiao hui	There are three Ngãi Tahu ki Murihiku Rūnaka with interests in the Otago region:
Internal cultural awareness and training / induction	Developing and implementing a programme of cultural competency enhancement to offer organisational training in Te Reo, Treaty of Waitangi training, and tikanga from a Kāi Tahu perspective.
Engagement with Mana Whenua on a range of key issues	Including working with and through Aukaha and Te Ao Marama Inc (the Papatipu Rūnaka consultancy services, Aukaha, representing Kāi Tahu ki Otago, and Te Ao Marama Inc, representing Ngāi Tahu ki Murihiku, to provide a first point of contact and to facilitate engagement in resource management processes) we actively engage with mana whenua on a range of issues, including land, water and air quality, biodiversity, climate change and emergency management.
Regional Engagement: Te Rôpū Taiao Otago Charter and Hui	A regional coordinating group involving Otago Mayors and the ORC Chair and Kāi Tahu ki Otago Rūnaka Chairs to identify and agree key areas for engagement and partnership across Otago.



ORC Significance, Engagement and Māori Participation Policy V4. FEB 2021



Decision making

Engagement with our communities and stakeholders supports effective and informed decision making. When making decisions, Council needs to be satisfied that:

- · We have sufficient information on the relevant issues and options, including:
 - The requirements of legislation
 - Technical matters and available information
 - Financial implications and affordability
 - Costs and benefits (whether financial or otherwise)
 - Formal plans previously consulted on
- · The implications of an issue or decision for mana whenua of the region have been fully considered; and
- We know enough about and have given adequate consideration to the views and preferences of affected and interested parties.

Our engagement policy and practice principles

This Policy supports us to meet these requirements and our wider policy commitments through delivery of best practice communications and engagement based on an approach that is:

- Sharing and open
- Enables ownership of issues; and
- · Builds trust and understanding.

In delivering this approach:

- We want to identify interested and affected persons.
- We want to work in partnership with mana whenua and have good, robust conversations with communities and stakeholders to ensure we are making decisions that reflect not only the legislation that drives our work, but also the views and aspirations of the people of Otago
- We will consider where engaging with the community is needed to understand the views and preferences of
 people likely to be affected by or interested in a proposal or decision. This helps us to consider the social,
 cultural, economic, and environmental well-being of our communities and region.
- We need to engage with the right people at the right time in line with our practice principles

When we will engage

We will work in partnership with mana whenua when:

It is a matter of significant importance to mana whenua (see Significance section below)

We will involve mana whenua and engage with communities and stakeholders when:

- There is a statutory requirement
- The matter is considered significant (see Significance section below)
- · We need the input of community and stakeholders to ensure we make the best decision for the community
- We need to use an open engagement process to build relationships, ownership of issues and solutions or true
 and understanding



ORC Significance, Engagement and Māori Participation Policy V4. FEB 2021



The right conversations - our practice principles

We will apply our values and practice principles to inform what type of communication or engagement we should be having on any issue:

- We are Team ORC and speak with one consistent voice
- We deliver on our commitments to mana whenua
- We know who to engage and communicate with based on our relationships and understanding of our stakeholders and communities (which may vary on a case by case basis)
- We know why we are engaging and communicate this clearly. This will evolve as a process moves forward
- We know how and when to engage and communicate so that this is timely and tailored to the audience and context and meets our statutory obligations and any agreements and memorandum of understandings
- We are genuine, confident and clear so that our communications and engagement:
 - Sets clear expectations
 - Is evidence based
 - Set out options available, including pros and cons (if applicable)

 - Include any content required by statute
 Reflects our responsibilities and accountabilities
- We are collaborative and two way
 - we share, listen and use stakeholder and community input to inform our decisions

In order to ensure that the appropriate level of mana whenua engagement is undertaken, it is crucial that as assessment of the degree of significance of proposals and decisions is undertaken in the early stages of a proposal. This assessment will elicit a suitable framework for mana whenua.

Our approach recognises that engagement is a process and so the type of conversation evolves as a proposal develops. Engagement includes the following aspects:

- Vision / issues open and aspirational conversations to understand the issues and capture ideas.
- Checking understanding concept sharing and checking to ensure we have listened and there is a shared understanding.
- Formal feedback engagement or consultation on a draft plan or policy
- Sharing the direction / decision
- Delivery working through implementation.

How we will engage

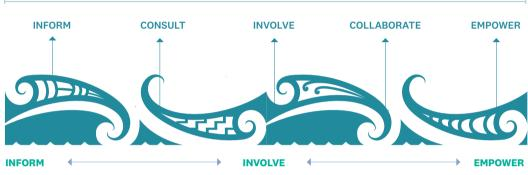
nt in a range of ways. This will depend on the type of conversation to be had, who is time and cost allowed for and any legislative requirements.

e International Association for Public Participation (IAP2) has developed a Public Participation Spectrum to monstrate the possible types of engagement with the community. This model outlines an increasing level of public pact as you progress through the spectrum from left to right, 'inform' through to 'empower'. In simply 'informing' eholders there is no expectation of receiving feedback, and consequently there is a low level of public impact the other end of the spectrum, 'empowering' stakeholders to make decisions implies an increased therefore an increased level of public impact. Differing levels of engagement phases of decision making on an issue and fo different stakeholders.

ORC Significance, Engagement and Māori Participation Policy V4. FEB 2021



How we will engage



© International Association for Public Participation www.iap2.org

It will not always be appropriate or practicable to conduct processes at the 'collaborate' or 'empower' end of the spectrum. Many issues will not warrant such an involved approach. Time and money may also limit what is possible on some occasions.

Engagement approaches and tools will be reviewed as a proposal or process develops and as community views, preferences, and values become better understood.

In general, the more significant an issue, the greater the need for community engagement. When engaging with the community, the Council will:

- seek out and encourage contributions from people who will or may be affected by or have an interest in a decision or matter.
- provide reasonable access to relevant, timely and balanced information in a manner and format that is appropriate to the preferences and needs of those persons.
- provide people who are invited or encouraged to present their view with information concerning the purpose of the consultation and the scope of the decisions to be taken following consideration of the views presented.
- Provide people who wish to have their views on the decision or matter considered by the Council with an opportunity to present those views in a manner or format that is appropriate to the preferences and needs of those persons.
- Receive the views presented with an open mind and give due consideration to those views.
- provide a clear record or description of the relevant decisions made by Council and explanatory material relating to the decision.



ORC Significance, Engagement and Māori Participation Policy V4. FEB 2021

10



Informed by IAP2 best practice, examples of types of engagement and ways of engaging are shown below in Table 2.Each situation will be assessed on a case-by-case basis

Table 2: IAP2 best practice principles and methods of engagement

	INFORM	CONSULT	INVOLVE	COLLABORATE	EMPOWER
What Engagement Involves	One-way communication to provide the public with balanced and objective information about the problems, alternatives and / or solutions, or about something that has happened or is going to happen	Two-way communication to obtain public feedback on ideas, analysis, alternatives, or proposals to inform decision making	Participatory process to help identify issues and views and ensure these are understood and considered prior to decision making.	Working together to develop an understanding of the issues and interests to work out alternatives and potential solutions and to inform decision making process.	To place final decision-making in the hands of the public. Noting that, under the Local Government Act 2002, the regional council chair and councilors are elected to make decisions on behalf of their communities
Types of issues we might use this for	Annual Report Low significance policies	Consultation document for the Long Term Plan	Regional Plan	Catchment planning	Local Body elections
Tools we might use	Websites Fact sheets / newsletters Social media Adverts Email Text alerts	Formal submissions and hearings Display advertising Websites Public notices Focus groups Surveys	Workshops Focus groups Citizens panels Follow statutory processes	Collaborative stakeholder groups Technical alliance Participatory decision-making	Binding referendum Local body elections
What this looks like	We will keep you informed.	We will keep you informed, listen to and acknowledge concerns and provide feedback on how public input was considered in makingthe decision.	We will work with you to ensure that your concerns and issues are directly reflected in the alternatives developed and provide feedback on how public input was considered in making the decision.	We will look to you for direct advice and innovation in formulating solutions and incorporate your advice and recommendations into the decisions to the maximum extent possible.	We will implement what you decide / we will enable you to decide

ORC Significance, Engagement and Māori Participation Policy V4. FEB 2021



Legislative Considerations

Many of the Council's decisions are prompted or guided by particular legislation, and some of the legislation will dictate the process for consultation and decision making. This includes how the public should be informed, how public submissions are considered, and how decisions are made.

Even if a decision is clearly a significant one, this policy does not apply to the requirements for decision-making prescribed in any other enactments, such as the Resource Management Act 1991 (RMA) and the Biosecurity Act 1993.

There are a number of decisions that can only be made if they are explicitly provided for in the Council's Long-Term Plan as set out by the LGA. These are:

- To significantly alter the intended level of service provision for any significant activity undertaken by or on behalf of the Council, including a decision to commence or cease any such activity:
- To transfer the ownership or control of a strategic asset to or from the Council.

In addition, the Council is required to use the Special Consultative Procedure set out in section 83 of the LGA (with the modifications set out in section 93A) in order to adopt or amend a Long-Term Plan or make, amend or revoke a Bylaw. If the Council is carrying out consultation in relation to an amendment to its Long-Term Plan at the same time as, or combined with, consultation on an Annual Plan, the Special Consultative Procedure must be used for both matters.

There may be other situations where the Council considers it appropriate to use a Special Consultative Procedure.

For all other issues requiring a decision, the Council must determine the appropriate level of engagement (refer section 82 of LGA) on a case by case basis.





ORC Significance, Engagement and Māori Participation Policy V4. FEB 2021

12

Aromatawai ana i te Hirika Assessing Significance



Significance is defined under the LGA as:

"... the degree of importance of the issue, proposal, decision, or matter, as assessed by the local authority, in terms of its likely impact on, and likely consequences for.—

- the current and future social, economic, environmental, or cultural well-being of the district or region:
- (b) any persons who are likely to be particularly affected by, or interested in, the issue, proposal, decision, or matter:
- (c) the capacity of the local authority to perform its role, and the financial and other costs of doing so"

Council staff will consider each issue, proposal, decision, or matter before them to determine the degree of significance attached to it. The degree of significance will influence our approach to decision making and engagement. In the context of this policy, mana whenua perspectives on the significance of these issues will be sought in order to identify the appropriate level of engagement.

In general, the more significant the matter, the greater the need for community engagement, recognising that sometimes operational work the Council is undertaking will be highly significant to those immediately impacted but may not otherwise trigger 'significance' under this policy.

Significance assessment - Key criteria and thresholds for significance

Council has identified key criteria and indicative thresholds to assist in determining significance (Table 2 below). If the indicative threshold is met on any of the key criteria, the matter is deemed to have high significance and further assessment should be undertaken. The additional criteria and factors in Table 3 guide further assessment.

There may be instances where even though the criteria for significance are met that engagement or consultation is not required, for example, when the views of the community are well understood, or the decision is required in a very short timeframe. In that instance, any decision made by the Council may need to comply with section 80 of the LGA. Section 80 applies where a decision of Council is significantly inconsistent with any policy adopted by the Council (including this policy) or any plan required by the LGA or any enactment. Section 80 requires Council to identify:

- the inconsistency; and
 - the reasons for the inconsistency; and
- any intention of the Council to amend the policy or plan to accommodate the decision.

ORC Significance, Engagement and Māori Participation Policy V4. FEB 2021



Table 3: Key criteria for assessment of significance

Key Criteria	Indicative Threshold	
Impact on community including costs directly or indirectly to the community or part of the community, whether through rates, fees or otherwise	Major impacts on the well-being (social, cultural, economic, or environmental) of a community of interest in the region or the population of a specific area within the region; or	
Potential effect on Council's ability to undertake statutory functions	Likely to be an adverse effect on Council's ability to undertake any statutory function or role; or	
Financial impacts	A decision involves an unbudgeted expenditure exceeding 10% of Council's total annual expenditure. Excludes the following: Civil Defence emergency event response expenditure Expenditure funded from external funding Emergency works (for example section 330 of the RMA)	

Table 4: Additional criteria for assessment of significance

Additional Criteria	Factors to consider
Mana Whenua	 The interests and values of mana whenua including relationship, interests, or traditions in relation to land, water, wāhi tapu and other taoka Kāi Tahu interests and values include, but are not confined to, those described in: The Ngāi Tahu Claims Settlement Act 1998 The Kāi Tahu Resource Management Plan 2005 Te Tangi a aTauira, the Cry of the People - Ngãi Tahu ki Murihiku Natural Resource and Environmental Management Plan 2008 The Regional Policy Statement 2019 and the proposed Regional Policy Statement 2021
Policy and outcomes	 Potential impacts on the delivery or outcomes of Council's policy and strategies The degree to which the proposal or decision contributes to promoting or achieving particular community outcomes The degree of benefits that may be achieved The magnitude of costs to the Council or / and to affected community groups The extent to which the proposal or decision flows consequentially from a decision already mad or decision made in the Long Term or Annual Plan Any inconsistency with any existing policy, plan, or legislation
Communities and stakeholders	If the issue, proposal, or decision involves a strategic asset as listed in this policy or changes the level of services of any significant activity Level of community interest in the proposal, issue, or decision Any wider national or international interest or views The extent to which the views of the community are already understood The timeframes for community engagement, including any other concurrent engagement processes or matters involving the same or similar communities Potential intergenerational impacts of policies or decisions The impacts on people's ability to use property or essential services



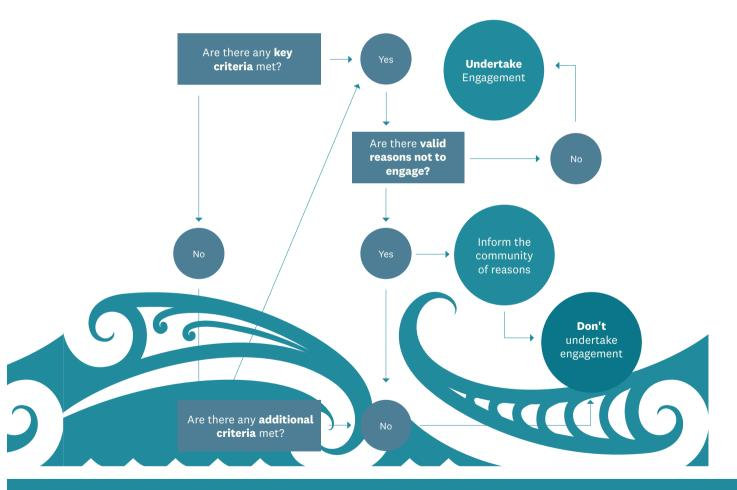
ORC Significance, Engagement and Māori Participation Policy V4. FEB 2021

14

Aromatawai ana i te Hirika Assessing Significance



Additional Criteria	Factors to consider
Context and implications	 The extent to which the proposal or decision could have an adverse effect on the environmental outcomes as set out in the Council's plans and policies If the proposal or decision impacts upon a physical or community resource that is scarce, rare, or unique and / or under threat If the proposal or decision would be irreversible If there are high levels of controversy around the proposal or decision The practical requirements of efficient decision making in situations of urgency



ORC Significance, Engagement and Māori Participation Policy V4. FEB 2021



A strategic asset is defined in the LGA as:

"in relation to the assets held by a local authority, means an asset or group of assets that the local authority needs to retain if the local authority is to maintain the local authority's capacity to achieve or promote any outcome that the local authority determines to be important to the current or future well-being of the community; and includes —

- (a) any asset or group of assets listed in accordance with section 76AA(3) by the local authority; and
- (b) any land or building owned by the local authority and required to maintain the local authority's capacity to provide affordable housing as part of its social policy; and
- (c) any equity securities held by the local authority in-
- (i) a port company within the meaning of the Port Companies Act 1988:
- (ii) an airport company within the meaning of the Airport Authorities Act 1966"

Under the LGA, any decision to transfer the ownership or control of a strategic asset to or from Council would be considered significant and must be provided for in the Long Term Plan (and therefore consulted on through a Special Consultative Procedure in the Long Term Plan or in an amendment to the Long Term Plan).

The Council's strategic assets are considered to be:

- · Council shares held in Port Otago Limited
- Flood Protection and Drainage Schemes*
- * The flood protection and drainage schemes, managed as a whole, are considered to be strategic. However not all trading decisions made about these assets are regarded as significant, nor do they affect the asset's strategic nature, e.g., the Lower Taieri Flood Protection Scheme is strategic, but some bridges within the scheme area may not be, and the purchase or sale of such bridges may not amount to a significant decision.

Acquisition or disposal of a component of a strategic asset will not trigger this provision, unless it is considered that the component is an integral part of the strategic asset and that its acquisition or disposal would substantially affect the operation of the strategic asset.







Otago Community Event Alexandra



ORC Significance, Engagement and Māori Participation Policy V4. FEB 2021

16

Kā Hereka



In committing to effective engagement and consultation, the Council must also recognise that there is a time and financial cost to seeking the views and input of stakeholders and the community. The time and level of engagement undertaken needs to be appropriate to the decision / actions to be taken by Council. It will not be possible to engage extensively on every decision that the Council makes nor will the engagement bind the Council to the views of any particular community or affected party.

There will also be times where the Council does not engage such as:

- where time does not allow due to the need to make an urgent decision such as in an emergency
- where the views of the community are well understood
- in relation to operational, administrative and personnel decisions. This policy does not apply to such matters.



7.4. Otago South River Care Group - Councillor Appointment

Prepared for: Council

Report No. GOV2146

Activity: Governance Report

Author: Amanda Vercoe, GM Governance, Culture and Customer

Endorsed by: Cr Andrew Noone, Chairperson

Date: 27 October 2021

PURPOSE

[1] To provide further information on the request to appoint a councillor representative on the Otago South River Care project governance group.

EXECUTIVE SUMMARY

- [2] The Otago South River Care Group has been successful in receiving \$1.8million funding from the Ministry of Primary Industries to help achieve their vision "To engage our communities to protect and enhance water quality now and for future generations".
- [3] The key outcomes being sought from the project are:
 - a. Support for farmer lead catchment group to achieve on the ground outcomes to improve their environmental health.
 - b. Wider community engagement and wellness.
 - c. Increased innovation.
- [4] The group has asked for an ORC governor to join the project governance group overseeing the project.
- [5] As requested at the 29 September 2021 Council meeting, further information has been sought about the appointment from the Otago South River Care group as below:
 - a. ORC involvement was referenced in the funding application.
 - b. The funding is not contingent on an ORC representative being part of the project governance group.
 - c. The project governance group has been set up to oversee the project and report back to the Otago South River Care catchment group. It does not have decision making responsibilities (for staffing or expenditure for example).
 - d. The project governance group membership includes a young farmer, a communications representative, an iwi representative, plus members of the Catchment Group. ORC was asked to nominate a representative in order to be kept in the loop about the project's progress. The ORC is welcome to also nominate an alternate
 - e. The group had its first meeting on 14 October 2021.
 - f. Should ORC choose not to nominate a councillor to join the group, the work will continue with no issues.
- [6] Should a councillor be nominated to join the project governance group, in order to manage any potential conflict of interest issues arising, it would be prudent to reference

the appointment on the councillor's declaration of interests register and recuse themselves from future decisions that may relate to funding that organisation.

RECOMMENDATION

That the Council:

- 1) **Notes** this report.
- 2) **Agrees** to nominate [insert name] an ORC councillor to join the Otago South River Care governance group.
- 3) **Agrees** to nominate [insert name] as an alternate.

BACKGROUND

[7] Nil.

DISCUSSION

[8] Nil.

OPTIONS

[9] Councillors can choose to nominate a councillor to join the project governance group, or not.

CONSIDERATIONS

Strategic Framework and Policy Considerations

[10] Nil.

Financial Considerations

[11] Nil.

Significance and Engagement

[12] Nil.

Legislative and Risk Considerations

- [13] The Local Government Act 2002, Local Authorities (Members' Interests) Act 1968, ORC code of conduct and ORC standing orders are relevant to consider as part of the nomination process.
- [14] It is recommended that if a councillor is nominated to a community governance group, this is recorded on their declaration of interests register, and that the councillors recuse themselves from funding decisions (in particular) in relation to that community group.

Climate Change Considerations

[15] Nil.

Communications Considerations

[16] Nil.

NEXT STEPS

[17] To advise the Otago South River Care group of the outcome of the discussion.

ATTACHMENTS

Nil

7.5. ORC Whare Rūnanga / ORC Dunedin Head Office: Update

Prepared for: Council

Report No. GOV2144

Activity: Governance Report

Nick Donnelly, GM Corporate Services

Authors:

Amanda Vercoe, GM Governance

Endorsed by: Sarah Gardner, Chief Executive

Date: 27 October 2021

PURPOSE

[1] To provide an update on the ORC Whare Rūnanga / Dunedin Head Office Accommodation process.

EXECUTIVE SUMMARY

- [2] Port Otago Ltd has purchased the former Warehouse Building in Maclaggan Street, with the intention of repurposing it as the new Head Office for the Otago Regional Council (ORC). The project is in an early planning phase, and initial scoping for building user needs is expected to take place before Christmas.
- [3] Council will receive regular updates as the project progresses and key governance decisions are needed. Council may wish to consider nominating a Councillor to be a member of the ORC Internal Steering Group. Councillors will also be invited to attend a scoping session for the Council Chamber as users.
- To provide input to the Port and the design team on ORC's building requirements, ORC is setting up internal working groups to coordinate technical inputs and ensure broader staff input and engagement. We are also working with Aukaha to set up a working partnership so that the cultural values of the area, and the partnership between Council and mana whenua are reflected in the project.

RECOMMENDATION

That the Council:

- 1) **Notes** this report.
- 2) Appoints Cr [insert name] to the Steering Group.

BACKGROUND

- [5] Port Otago Ltd (POL) has purchased the former Warehouse Building in Maclaggan Street, with the intention of repurposing it as the new Head Office for the ORC. ORC and the Port entered into a Heads of Agreement in June 2021 for Council to lease the premises once the refurbishment is completed.
- [6] Implementation of this project is being undertaken by Port Otago who will coordinate and manage the design and construction resources required to refurbish the building to meet ORC requirements. Port Otago has established a Project Control Group that

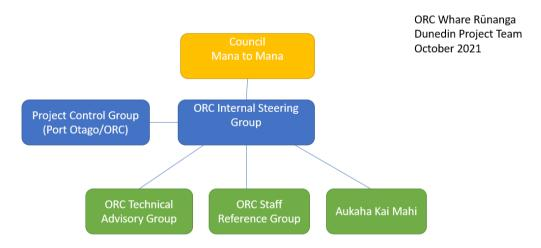
includes the CE and members of the Port Executive; the ORC CE, CFO, and internal project manager; and the external project manager working for the Port. There are no Port Board members on the project control group.

[7] Port Otago has consulted local iwi and have given the project the working name of "Whare Rūnanga" (which can be translated to 'Council House').

DISCUSSION

ORC role

- [8] With the Port managing the overall refurbishment and building project, a key role of the ORC is to provide input into the scoping and design phase to ensure the building will be able to meet requirements that are specific to Council. We want to ensure that staff are part of the process and are engaged with the end result. The project is also an opportunity to work with our Kāi Tahu partners to reflect the cultural values and narrative of the location to mana whenua. Councillor involvement is suggested through Council reporting processes and a position on the internal Steering Group.
- [9] To support the above, a project structure has been set up as below. This structure is focussed on the operational needs of the offices and the process, and the execution of that
- [10] While a large part of the building will be fairly standard office usage, we have some specific technical requirements for areas such as: Civil Defence Emergency Management, the Council Chamber, Customer Experience, and specific storage and equipment requirements for Environmental Monitoring and Science staff.
- [11] Once the design work has been done, the groups below will focus on supporting the transition and change management process.



- [12] Further detail on the purpose of the groups is below:
 - Council: Will receive regular reporting from the Project Sponsor (Chief Executive) and Internal Project Manager (Executive Advisor) to make key decisions, be updated on key developments, project milestones, and finances. Council may also wish to nominate a Councillor to be a member of the ORC Internal Steering Group.

Councillors will also be included in key stakeholder discussions focussed on their requirements and the Council Chamber. This role is consistent with Waikato Regional Council and Greater Wellington Regional Council governance roles in their recent accommodation upgrades. Except that there was not a Councillor on the Steering Group in either case.

- Mana to Mana: Will receive regular reporting on project developments with respect to reflecting iwi partnership and cultural narratives and values in design work.
- ORC Internal Steering Group: Reports to Council. Purpose is to oversee ORC inputs into the design process and internal implementation of the project and resolve competing demands, be guardians of the internal outcomes sought from the project and measures of success, elevate potential risks, and be visible champions for change internally. The group will also guide the transition process and progress associated work programmes linked to the move to the new Head Office. Membership includes ELT, Executive Advisor, Chairs of Technical and Staff Reference Groups. As above, Council may also wish to nominate a Councillor to be a member of this group.
- ORC Technical Advisory Group: Makes recommendations to the Steering Group.
 Purpose is to provide operational input to the scoping and design process and plan for the transition to the new building. Members will represent specific work needs of various teams, but will also take an organisation wide view.
- ORC Staff Reference Group: Provides advice to the Steering Group. Supports staff
 engagement in the life of the project and transition process. Members will take an
 organisation wide view rather than a team centric view.
- Aukaha Kai Mahi: Works with internal groups to provide guidance and advice based on the cultural narrative of the area and values, that will inform design.

Timeline, progress to date and next steps

- [13] The Project Control Group held its initial meeting on 4 August 2021. This meeting was focused on agreeing the project start up process and the indicative programme and timeline.
- [14] The project is working to an indicative completion date of December 2022. This is an aspirational target and is indicative only at this point. This date will change as the scope of work is determined and resourcing / procurement requirements are confirmed.
- [15] Ultimately the timeline will be heavily influenced by the final scope that is agreed, market supply capacity and any unforeseen delays should they occur i.e. further Covid related shutdowns. Council's current leases at Philip Laing House expire in October 2023 so at this point there is sufficient buffer between that date and December 2022 to mitigate the risk of any delays.
- [16] Two meetings were held in September 2021 to interview and select the design team. GHD Woodhead (GHD) have been appointed to lead the scoping and design work. They have a local office in Dunedin and the core design team for the project are based in Christchurch.
- [17] They are planning to conduct early scoping discussions with staff and key stakeholders, including the internal groups outlined above. The first of these was an online meeting with the Executive Leadership Team on 19 October 2021, followed by two days of onsite meetings with staff and key stakeholder groups at the end of October or beginning of November 2021.

[18] We will also arrange a session with GHD for Councillors, either on those two days or separately via zoom, so that Councillor views as "users" can be incorporated.

Finances

- [19] The Long-Term Plan 2021-31 has provided for Council leasing new head office premises.
- [20] Capital expenditure of \$5,000,000 was included in year 2 (2022-23) of the LTP. This is intended to cover leasehold improvements and fitout not included in the core building refurbishment. Capital costs are to be funded from the Building Reserve.
- [21] Additional operating costs of \$2,000,000 were included from year 3 (2023-24) of the LTP. This is intended to cover rent and other operating costs associated with the lease i.e. rates. Lease operating costs are included in overheads and are reallocated to activities via overhead recharges.
- [22] The amounts included in the LTP are high level estimates at this point and more precise amounts will be confirmed once full cost estimates are developed as the project progresses. The final amounts will also depend on how costs are allocated between the Port as lessor and Council as lessee.

OPTIONS

[23] Council may wish to nominate a Councillor to join the ORC Internal Steering Group.

CONSIDERATIONS

Strategic Framework and Policy Considerations

[24] Nil.

Financial Considerations

[25] As outlined above.

Significance and Engagement

[26] Nil.

Legislative and Risk Considerations

[27] Nil.

Climate Change Considerations

[28] Sustainability will be a consideration in the accommodation fit out.

Communications Considerations

[29] Nil.

NEXT STEPS

- [30] To schedule a meeting with Councillors and GHD as part of the initial scoping discussions.
- [31] Report regularly to Council.

ATTACHMENTS

Nil

7.6. Queenstown Public Transport Business Case

Prepared for: Council
Report No. PPT2115

Activity: Transport - Public Passenger Transport

Endorsed by: Gavin Palmer, General Manager Operations

Garry Maloney, Manager Transport

Date: 27 October 2021

PURPOSE

Author:

[1] The purpose of this report is to seek approval of the Queenstown Public Transport Business Case (QTBC) scope.

EXECUTIVE SUMMARY

[2] In February 2021, Council endorsed in principle the QTBC1.

- [3] The QTBC is a set of integrated and complementary land transport projects to "allow the Queenstown Lakes District to continue to grow sustainably and continue to be a highly desirable place to live, work and play" over the next 30 years.
- [4] Key to the success of the QTBC is the need for significant further development of public transport over the next ten years. This needs to be supported by infrastructure and behaviour change aspects for it to be successful.
- The proposed Council programme to do that requires undertaking a Public Transport Business Case (provided for in the 2021/31 Long-Term Plan). The business case will further refine the outcomes of the QTBC and build a complete understanding of the acceptable risks, uncertainties and benefits associated with the investment, so that a final decision can be made about whether to implement it.
- [6] Appended to this report is a Scoping Paper setting out what the Public Transport Business Case will cover. The Scoping Paper has been endorsed by the Way to Go Board and approval is now sought from Council prior to preparing the business case.

RECOMMENDATION

That the Council:

- 1) **Notes** this report.
- 2) **Approves** the scope of the Queenstown Public Transport Business Case as described in the appended Queenstown Public Transport Business Case Scoping Paper.

BACKGROUND

[7] The February 2021, Strategy and Planning Committee received a report on the QTBC and made the following resolution:

¹ Queenstown Transport Business Case, Report No. PPT2101, Report to 10 February 2021 meeting of the Otago Regional Council Strategy and Planning Committee.

- "Endorses in principle the Queenstown Business Case as the basis for more detailed investigations subject to the Long-Term Plan consultation process."
- [8] The 2021-31 Long-Term Plan confirmed the need for the Business Case and provides for the funding of the Business Case based on current estimates.
- [9] The QTBC is a set of integrated and complementary land transport projects that have been developed for the Way to Go (W2G) transport partnership for the Wakatipu Basin². Component projects are expected to be delivered by each partnership agency.
- [10] Key to the success of the QTBC is the need for significant further development of public transport over the next ten years. This needs to be supported by infrastructure and behaviour change aspects for it to be successful.
- [11] The mode shift change target of 40% non-vehicle modes by 2028 on State highway 6A is a considerable challenge. Additional bus services and physical infrastructure changes will deliver some but not all the change required. This level of mode shift will require a detailed system of actions and collaboration by W2G partners to support increased levels of service for active travel (walking and cycling), public transport, parking management, and other initiatives.
- [12] The QTBC is forecast to reduce emissions by 15% between 2018 and 2048.
- [13] The proposed Council programme to achieve increased mode share for public transport is:
 - 2021/22 further investigation (Public Transport Business Case [PTBC] estimated total cost of \$1.5m).
 - 2024/30 delivery of improved bus services (especially in 2027, but dependent upon the Detailed Business Case (DBC) and subsequent approval processes of Council and Waka Kotahi NZ Transport Agency (Waka Kotahi or WKNZTA) – estimated additional total cost of \$131m).
 - 2028/30 infrastructure (i.e., Queenstown public transport interchange and Frankton public transport interchange - also dependent upon the Detailed Business Case and subsequent approval processes of Council and Waka Kotahi - estimated additional total cost of \$61m).
- [14] It is noted that the 2021-31 Long-Term Plan does not provide for the activities in the second and third bullets above as current estimates are not sufficiently developed for them to be included in a Long-Term Plan.
- [15] The DBC usually only involves further detailed analysis of the preferred option and the do-minimum option identified in the programme business case (that is, it builds on previous work, rather than starting afresh). It is aimed at building a complete understanding of the acceptable risks, uncertainties and benefits associated with the investment, so that a final decision can be made whether to implement it.
- [16] This means the proposed PTBC will provide more detailed analysis of the costs, risks and benefits of the second and third bullet points above.

٠

² Way to Go is a transport collaboration between Queenstown Lakes District Council (QLDC), Otago Regional Council (ORC), and Waka Kotahi New Zealand Transport Agency (Waka Kotahi, or WKNZTA).

- [17] To progress the PTBC requires:
 - · Co-investment from Waka Kotahi; and
 - Approval by Council of a business case scope (the purpose of this report and as was agreed with Council).

DISCUSSION

- [18] Appended to this report is a draft PTBC scope, comprising:
 - Purpose.
 - Workstreams.
 - Items in/out of scope.
 - Key deliverables.
 - Approach and Work Programme.
 - Governance and Management.
- [19] Key points to note in the proposed Scope are as follows:
 - The purpose of the PTBC is to develop a 30-year public transport service plan that is agreeable by the partners, is adaptable, realistic, fundable, accepted by the community, and aligned to the Spatial Plan, QTBC and the ORC Regional Public Transport Plan (RPTP).
 - It will cover detailed analysis on how bus routes and fleet will evolve over the next 15-years (2021-2036), in three-year increments, with a high-level view of public transport requirements over the following 15-years' (2037-2051).
 - The geographical area will effectively be that area currently serviced by the existing bus service (see Figure 1).

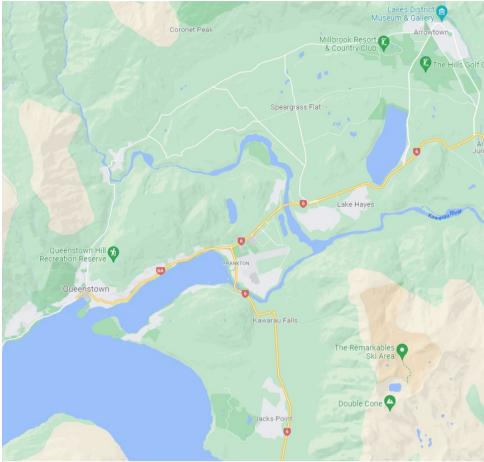


Figure 1: Geographic Area of PTBC

- It will consider integration of intra/inter-regional and private funded services (e.g. tourist services, ski buses), ferry services and active travel. It will not cover high-capacity offline passenger transport (e.g. gondola) other than identifying in the 30-year period when a high-capacity offline passenger transport system should be addressed.
- It will be integrated with the Queenstown Lakes Spatial Plan³, transport Queenstown Business Cases (comprising Frankton to Queenstown Single Stage Business Case and Queenstown Town Centre Detailed Business Case) and relevant Masterplans.
- It will have six workstreams (service of demand, quality of service, public transport
 infrastructure, asset ownership and system management and funding) that will
 provide the input to the standard detailed business case reports of Strategic,
 Economic, Commercial, Financial and Management Cases. These documents will
 provide the justification (or not) for future investments in public transport
 infrastructure and services.
- [20] The following Scope development and assurance process was undertaken:
 - Initial scope discussions held with Waka Kotahi (6 August 2021) and QLDC (19 August 2021).
 - Scope document prepared by ORC.

³ https://www.qldc.govt.nz/your-council/major-projects/queenstown-lakes-spatial-plan

- Scope document circulated to Waka Kotahi and QLDC for feedback.
- Scope document updated.
- W2G Management Team discussions (commenced 21 September 2021).
- W2G Board consideration (endorsed on 15 October 2021).
- [21] Feedback on the Scope was provided by Waka Kotahi and QLDC and has been incorporated in the appended Scoping Paper.
- [22] A key matter raised by QLDC staff related to the geographic extent of the PTBC, being mindful of perceived public transport demands across the district (e.g. upper Clutha, Cromwell to Queenstown, etc). The PTBC notes it needs to consider those connections and while it will not provide detailed planning for those centres, it does flag the need to subsequently investigate them. These will be progressed through collaborating with QLDC as it looks to refresh its Wanaka Single Stage Business Case and, subject to subsequent Long-Term Plan processes/decisions, to consider the wider area in the 2024 2027 period.
- [23] The W2G Board endorsed the appended Scope, noting subsequent refinement of deliverables (such as the level of detail that the PTBC would provide on Hubs for example) would be undertaken by the W2G Management Team and reported to the Board.

OPTIONS

- [24] In considering this report and its attachment, the Council has two options as follows:
 - Option 1: approve the proposed Scope.
 - Option 2: not approve the proposed Scope.
- [25] The recommended option is Option 1, especially given both W2G Partners have endorsed the Scoping Paper through the W2G Board.
- [26] Although Council has approved funding for the PTBC to be progressed, it was agreed that would only take place with Council's approval of the scope. As such, Option 2 would delay commencement of the project.

CONSIDERATIONS

Strategic Framework and Policy Considerations

- [27] ORC's 2021/31 Long-Term Plan outlines how activities undertaken by Council will help to achieve community outcomes. One of the Community Outcomes that ORC aims to achieve is sustainable, safe, and inclusive transport. Council investing in the proposed QTBC interventions will help deliver this outcome.
- The Regional Land Transport Plan 2021-2031 aligns with the strategic priorities of the Government Policy Statement on Land Transport Funding (Safety, Better Travel Options, Improving Freight Connections and Climate Change).
- [29] The RLTP included the PTBC as an activity in the Programme and WKNZTA included the activity in the 2021-24 National Land Transport Programme with a probable funding status.⁴

⁴ New activities that are expected to proceed during this NLTP period, subject to a successful business case and funding being available when the application is received.

[30] The proposed purpose of the PTBC states that it will align with the Regional Public Transport Plan and the document itself outlines the key policies in the Plan "as carbon reduction, integrated network, adaptability, and resilience, high-quality, accessible, safe and affordable."

Financial Considerations

- The PTBC is a budgeted activity in Years 1 and 2 of Council's 2021-31 Long-Term Plan. Council staff are in the process of seeking approval from WKNZTA for its co-investment (to the value of \$765,000).
- [32] To obtain WKNZTA funding, Council is required to prepare a 'Point of Entry' document for its approval (in progress).

Significance and Engagement Considerations

[33] The attached PTBC scope has been developed in consultation with W2G partners and considered by both the Management Team and Board (which endorsed it on 15 October 2021).

Legislative and Risk Considerations

[34] There are no legislative considerations in regard to the proposed decisions sought in this paper.

Climate Change Considerations

The proposed PTBC will consider climate change as part of its development (see section 2.3.2 of the appended Scoping Paper – "Fleet decarbonisation").

Communications Considerations

- [36] There are no communications considerations in regard to the proposed decisions sought in this paper.
- [37] Stakeholder and community engagement are addressed in section 3 of the appended Scoping Paper.

NEXT STEPS

- [38] The next steps in the process are to:
 - Obtain WKNZTA co-investment approval through the Point of Entry document.
 - W2G Management Team to refine specification of deliverables.
 - Prepare procurement strategy for delivery of the PTBC.
 - Undertake PTBC strategic assessment.

ATTACHMENTS

1. Public Transport Business Case Scoping Plan - October 2021 [7.6.1 - 15 pages]

Otago Regional Council Queenstown Public Transport Business Case

SCOPING PAPER

15 October 2021

October 2021

Page | 1

Contents

1	INTRODUCTION	1
1.1	Report Purpose	1
1.2	Background	1
2	PURPOSE AND SCOPE	2
2.1	Purpose	2
2.2	Workstreams	2
2.3	Items in scope	3
	3.1 Service of demand	
	3.2 Quality of service	
	3.3 Public transport infrastructure	
	3.5. Funding	
2.4	Items out of scope	
0	CONCULTATION	
3	CONSULTATION	О
3.1	Approach	6
3.2	Purpose	6
3.3	Objectives	6
3.4	Communication approach	6
3.5	Channels	7
4	DELIVERABLES	8
5	APPROACH AND WORK PROGRAMME	10
5.1	Approach	10
5.2	Programme	10
6	GOVERNANCE AND MANAGEMENT	11
6.1	Project team structure	11

October 2021

Page | i

7 PARTNERS APPROVAL OF SCOPE.....ERROR! BOOKMARK NOT DEFINED.

APPENDIX A: SUMMARY OF QUEENSTOWN BUSINESS CASE... ERROR! BOOKMARK NOT DEFINED.

October 2021 Page | ii

Glossary of Terms

Term	Description	
DBC	Detailed Business Case	
NLTP	National Land Transport Programme	
ORC	Otago Regional Council	
QTBC	Queenstown Transport Business Case	
PTBC	Queenstown Public Transport Business Case	
QLDC	Queenstown Lakes District Council	
RLTP	Regional Land Transport Plan	
RPTP	Regional Passenger Transport Plan	
SSBC	Single Stage Business Case	
TDM	Travel Demand Management	
W2G	Way to Go	
WKNZTA	Waka Kotahi NZ Transport Agency	

1 Introduction

1.1 Report Purpose

This document outlines the scope of the PTBC, and sets out:

- Purpose and scope, noting items that are in and out of scope
- Consultation arrangements
- · Deliverables, in terms of advisory papers and reporting aligned to business case requirements
- · Work programme, including approach to the initial phase of work
- Governance.

The scope is for QLDC, and Waka Kotahi W2G Management Team members endorsement prior to endorsement by the W2G Board for the scope to be submitted to ORC Councillors for approval.

1.2 Background

The QTBC outlines the case for investment for a suite of multi-modal transport interventions covering the Whakatipu Basin over the next 30 years. The approach focuses on targeted bus priority and walking and cycling infrastructure improvements, bus rapid transit services and travel behaviour initiatives to reduce growth in private car use. The QTBC notes:

- A fundamental shift of 16% to 40% of people using alternative modes to the private car during peak
 periods on SH6A by 2028. This proportion increases to 60% by 2048 at historic pre-COVID traffic volume
 growth (the current view is that there will be a period of slower growth due to COVID, but that growth will
 recover in the medium term and then rapidly continue as anticipated); and
- The PTBC will cover public transport services and supporting infrastructure (fleet, hubs, depots and stops) and consider options for a more sustainable funding model to enable a step change in service provision.

The QTBC was approved by ORC and QLDC in January 2021, and Waka Kotahi in February 2021. A summary of the Business Case is presented in Appendix A.

The QTBC identified that further work is required, including the preparation of a detailed PTBC, to inform future investment decisions for public transport service provision. Funding has been allocated through ORC's Long-Term Plan 2021-31.

This Scoping Paper is for the detailed PTBC. For clarity, the business case is referred to as the PTBC, as not all business case elements will be at a detailed level, as discussed in Chapter 2. However, it is expected that any components like service frequency improvements will be sufficiently developed to enable a funding application and implementation to occur in 2024-27. Service improvements for future years will need to be clearly articulated and include a solid economic case.

ORC is responsible for delivering the PTBC as regional councils plan and procure service delivery of public transport services.

The project scope is to be endorsed by QLDC and WKNZTA. Both have an essential role in achieving the outcomes of the QTBC in terms of infrastructure delivery and achieving travel behaviour change to alternative modes than the private car.

2 Purpose and Scope

2.1 Purpose

The PTBC purpose is defined as:

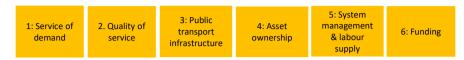
"To develop a 30-year public transport service plan that is agreeable by the partners, is adaptable, realistic, fundable, accepted by the community, and aligned to the Spatial Plan, QTBC and the ORC RPTP."

It is noted that:

- The PTBC will cover detailed analysis on how bus routes and fleet will evolve over the next 15-years (2021-2036), in three-year increments, with a high-level view of public transport requirements over the following 15-years' (2037-2051). Three-year increments have been chosen to align with the next RPTP update (2024), LTP/RLTP/NLTP funding periods (next update 2024 then every three years), and the next bus operating contract (2027). The public transport service plan will also test when public transport infrastructure (e.g., transport hubs) will reach capacity based on service, frequency, and vehicle size requirements.
- The PTBC geographical area will not be inconsistent with the QTBC and include the area bounded by:
 - Arrowtown in the north;
 - SH6/McDonnell Road intersection in the east;
 - o Jacks Point in the south; and
 - Sunshine Bay in the west.
- The PTBC will also take into consideration of transport connections that intersect with the area outlined above such as from Cromwell, Glenorchy and Kingston.
- The PTBC will not cover the planning for a public transport system outside this geographical area. It is intended (subject to subsequent Long Term Plan processes/decisions) to consider the wider area in the 2024 2027 period.
- The PTBC will cover a detailed analysis of public bus services. It will consider integration of intra/interregional and private funded services (e.g., tourist services, ski buses), ferry services and active travel
 drawing on work from previous ferry and active travel business cases. It will not cover high-capacity
 offline passenger transport (e.g., gondola) except identifying in the 30-year period when a highcapacity offline passenger transport system should be addressed.
- The PTBC will be integrated with the Spatial Plan, Queenstown Business Cases (e.g., the Lake Wakatipu Public Water Ferry Services DBC, Active Travel SSBC), and relevant Masterplans (e.g., Queenstown Town Centre, Frankton and Queenstown Events Masterplan, and Queenstown Town Centre Masterplan).
- The policies in the RPTP are summarised as carbon reduction, integrated network, adaptability, and resilience, high-quality, accessible, safe, and affordable.

2.2 Workstreams

There are six components of work required to address the key questions required of the business case.



- 1. **Service of demand**. The forecast patronage demand that needs to be moved by public transport and active travel modes considering population and tourism growth, origins and destinations, and the impacts of travel demand management initiatives (such as a concessionary fare scheme between Cromwell and Queenstown).
- 2. Quality of service. The quantum and type of public transport fleet required taking into consideration government policy on the decarbonisation of public transport, the W2G Partners climate change action plans and the design of the network and levels of service that will also give effect to that decarbonization outcome. An assessment of the service quality will also be considered (e.g., convenience, look, cabin environment, ease of use), and expansion trigger points for when investment is required.
- 3. **Public transport infrastructure.** The life of the public transport bus hubs and when changes in configuration and/or capacity and operation are required, understanding the demand and bus fleet vehicles sizes
- 4. **Asset ownership.** The future fleet and depot ownership and operating model required to deliver an upgraded service.
- 5. **System management and labour supply.** The supply of bus drivers, pay and accommodation, staff capability and IT systems required to plan and operate the public transport system at Council(s).
- 6. **Funding**. The costs and how the proposals should be funded over the 15-year period, including potential opportunities around different funding models.

2.3 Items in scope

2.3.1 Service of demand

- Data collection. Obtaining robust data will be critical to underpin and provide credibility to the
 analysis. Existing patronage and origin-destination data will need to be obtained. It is anticipated
 that market segmentation data will need to be ascertained to understand service demand for
 different user groups e.g., tourists (by season), residents, schools.
- Forecasting. It is envisaged that a simple be-spoke forecasting tool will be developed for this PTBC which could potentially build on the spreadsheet developed for the QBC, with a four-stage transport model being a medium-term requirement i.e., to be developed in 2024-27. As noted in the items out of scope, it is not proposed to build a new strategic public transport model as part of this work. The scope will include testing the 40% non-car mode share in terms of need and deliverability by 2028, and the impacts and timings of critical TDM policies and implementation plans e.g., Parking Implementation Plan and TDM SSBC.

2.3.2 Quality of service

 Fleet decarbonisation. Government policy stipulates that by 2025 only zero-emission public transport buses will be allowed to be purchased, and the public transport fleet will be completely decarbonised by 2035. A plan will be prepared on how to decarbonise the fleet consistent with

the government policy. This will cover potential technologies, ownership models, procurement changes, and funding approaches. The plan will articulate what type of vehicles are required and when over the next 15-years. Along with the passenger forecasting previously mentioned an assessment will be made on the impacts of the new fleet through reducing carbon emissions.

- Service patterns. A plan will be developed on the public transport network and frequencies to
 meet future demand over the next 15-years. It will also investigate the case, including economic
 case for lead public transport services in new growth/development areas e.g., Southern and
 Eastern Corridors
- On-demand services. The plan will identify areas where on-demand services should be considered for further detailed investigation, e.g. smaller settlements where some service may be required to deliver social outcomes, to reach catchments where buses cannot get to, or where this would have a negative impact on network functionality or legibility, such as Queenstown Hill (which new housing areas are proposed) and access to Lakeview.

2.3.3 Public transport infrastructure

- Public transport hubs (Frankton, Stanley Street, and ferry wharfs) and bus stops. The life of the
 bus hubs and depots will be assessed taking into consideration forecast fleet numbers and bus
 size, and bus stop changes required to accommodate public transport user demand and
 integration with walking and cycling networks and supporting infrastructure such as intelligent
 transport systems as they relate to public transport.
- Park-and-ride. The requirements for park-and-ride will be tested, using the existing business case
 work, as part of the service design to <u>confirm</u> whether park-and-ride is required in the shortmedium term, in which catchment areas, and how this will impact fleet and service design.

2.3.4 Asset ownership and system management

- Ownership and operating model. A plan will be developed on the changes that could be adopted
 in the future to existing ownership and operating models, particularly given the objective of
 decarbonising public transport. This plan will cover vehicles, depots, intelligent transport systems,
 and bus stops.
- System management. The plan will outline what resources and systems are required to deliver the step change in upgraded service, and whether these proposals are deliverable.

2.3.5 Funding

Sustainable funding model. A plan will be developed addressing the appropriate funding mix from ratepayers, central government, and other alternative sources of revenue, including parking and developer/third party contributions. This will outline what is affordable given Queenstown's unique environment with a relatively small number of ratepayers compared to demand and service levels required. Demand is disproportionately influenced by the number of visitors, noting that pre-COVID estimates suggest 39 visitors to every resident at peak tourist times of the year. Affordability and funding mechanisms will be key inputs into the planning of the next LTP.

2.4 Items out of scope

- Development of a new strategic public transport model. It is envisaged that a simple spreadsheet model will be developed, with potential to build a four-stage model in 2024-27 outside this contract.
- Analysis of fares by zones/user groups i.e., fares will be tested at a Whakatipu Basin level, not disaggregated by varying fare structures across zones or user groups
- A public transport assessment for new development proposals (e.g., Ladies Mile, Lakeview). The PTBC
 will provide strategic inputs and outputs to future development proposals (e.g. preliminary
 assessment of routes and frequencies), but not detailed public transport planning within the
 development e.g., bus stop locations.
 - Development of a TDM implementation plan.
 - High-capacity offline passenger transport options, (e.g., gondola), as previous forecasts have estimated that this will not be required beyond a 30-year period (2051).

3 Consultation

3.1 Approach

The PTBC purpose (section 2.1) specifically notes that the 30-year public transport service plan is to be acceptable by the community. A communication and engagement plan (The plan) will provide a framework for ORC, as lead agency on this business case, on how community acceptability to the PTBC will be achieved.

The plan is currently being drafted and will include objectives, approach, key messages, key timelines, audience and risk analysis and mitigation as well as key channels (some of which are listed below). The plan will be developed in collaboration with the W2G Partners.

As we have consulted with the public on previous W2G business cases, we will take the same approach at appropriate stages of the business case development.

3.2 Purpose

The key purpose is:

- To position the business case as an investment in the community.
- To engage with the community throughout the process to inform and consult on the business case including on public transport fleet requirements, networks and service quality.
- To raise awareness around travel choice, mode shift, sustainability outcomes.

3.3 Objectives

The following primary objectives have been identified:

- Ensure a WTG partnership approach to engagement
 - To ensure consistency with and continuity from other WTG engagement programmes by recognising and executing communications within the wider programme
 - Work with the WKNZTA and QLDC communication leads to identify opportunities to integrate and share key messages across related programmes around public transport and mode shift.
- To adopt an end-to-end engagement approach with key stakeholders (see approach).
- To provide accessible channels and platforms for authentic community engagement, working with community transport interest groups.

3.4 Communication approach

With these objectives in mind, the approach is to engage with the community at key milestones of the programme, while identifying opportunities to ensure key messages are included in related programmes and projects, for example NZUP and Climate Change Action Plan, while ensuring the distinctions between these.

Engagement will commence after council signals we can move forward, with a sustained information campaign to keep stakeholders updated at regular intervals and aligning with broader ORC mode shift marketing.

We will formally engage with consultation in mid-2022 seeking feedback on tangible programme outcomes for example fleet decarbonisation and route/frequency improvements. This would be a four-week consultation on ORC's YourSay platform or, for continuity, on QLDC's Let's Talk where all WTG engagement has taken place so far.

The last interaction will close the loop demonstrating how feedback contributes to the decision-making process and sharing next steps.

3.5 Channels

The following channels and platforms across the partners will support our engagement:

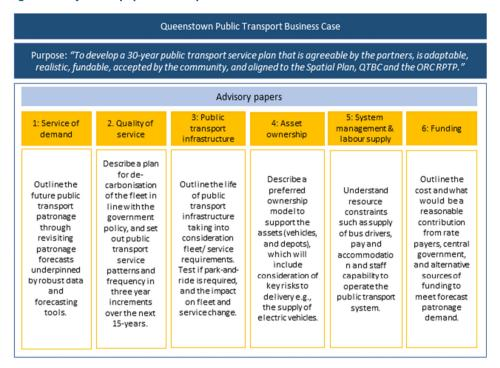
Media release(s), Way To Go and ORC website content, digital media, Way To Go newsletter, On Board with Orbus, QDLC Scuttlebutt.

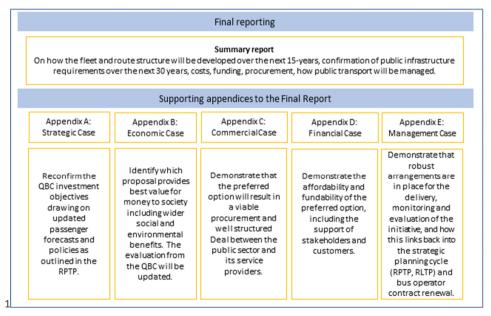
When we consult more formally, Public Notice ODT, YourSay/Let's Talk engagement, advertising though Allied Press, direct contact with key stakeholders/stakeholder groups.

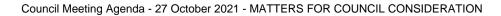
4 Deliverables

A list of key deliverables are presented in Figure 1.

Figure 1: Key PTBC papers and reports







Further work will identify the level of detail required of each deliverable.

5 Approach and Work Programme

5.1 Approach

The approach will be to undertake a strategic assessment then refine further work packages. The strategic assessment will comprise of:


- Agreeing datasets to underpin the assessment.
- Reconfirm the QTBC investment case objectives, including drawing on the policies in the RPTP.
- Outline the benefits that could be gained from the potential investment; and
- Confirm that there is an agreed way forward with stakeholders, demonstrating to politicians, stakeholders, and customers why we are going in a particular direction.

This strategic assessment will be the platform for further evaluation and aid in preparing a more detailed scope to that set out in this Project Plan and enable a procurement strategy to be developed. After this stage, there would be a hold point (December 2021) where partners will consider and sign off on a more detailed scope document for each work stream.

5.2 Programme

This will be an 18-month work programme. Final outcomes will need to be agreed by the partners by the end of 2023 so information can be interpretated to feed into the next LTP, RLTP and NLTP. An indicative programme is presented in Figure 2.

Figure 2: Indicative programme of works

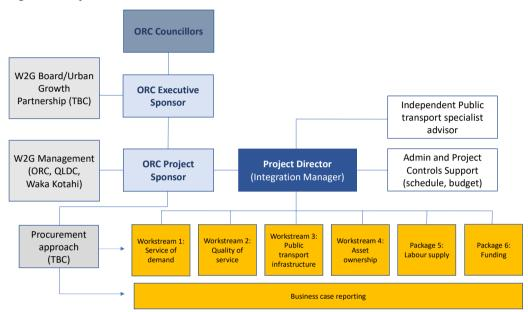


6 Governance and management

6.1 Project team structure

The project team structure is presented in Figure 3.

Figure 3: Project team structure



September 2021 P a g e | 11

7.7. Update on South Dunedin/Harbourside Climate Change Adaptation

Prepared for: Council

Report No. HAZ2018

Activity: Safety & Hazards - Flood Risk Management

Author: Gavin Palmer, General Manager Operations

Endorsed by: Gavin Palmer, General Manager Operations

Date: 27 October 2021

PURPOSE

To update Council on the arrangements between Otago Regional Council (ORC) and Dunedin City Council (DCC) for delivery of the South Dunedin/Harbourside natural hazards adaptation programme of work. This complements the update presented in the Chairperson's report to the 29 September 2021 meeting of Council.

EXECUTIVE SUMMARY

[2] Staff of ORC and DCC have been working together to progress arrangements for a more integrated programme of work for South Dunedin/Harbourside (Figure 1). Good progress has been made, with appointment of a joint programme manager.



Figure 1. South Dunedin and Harbourside.

[3] The programme manager's first substantive task is to complete a current state assessment or 'snapshot' of the South Dunedin Future (SDF) Programme, including canvassing current understandings across both councils of the vision, problem

- definition, outcomes and objectives, work streams and activities currently involved in the SDF Programme. This will be brought to Council next month for noting.
- [4] In addition, staff of both Councils have worked together to jointly scope and procure a project that will develop a framework for how the Dynamic Adaptive Pathways Process (DAPP) could be applied to South Dunedin/Harbourside. This will inform a project plan that will be brought to Council for endorsement early next year.

RECOMMENDATION

That the Council:

- 1) **Receives** this report.
- 2) **Notes** the appointment, with Dunedin City Council, of a programme manager to further develop and oversee the programme of work for South Dunedin/Harbourside natural hazards adaptation.

BACKGROUND

- [5] On 1 December 2020, the Strategy and Planning Committee considered the following three options for collaboration with DCC on delivery of the South Dunedin/Harbourside natural hazards adaptation programme of work¹.
 - a. Option 1 (status quo): ORC's role is to focus on the technical aspects, principally natural hazards identification, assessment, and reporting. ORC and DCC programmes of work remain separate with ORC providing input to DCC's South Dunedin Future (SDF) programme. ORC would continue to have separate public communications and engagement activity.
 - b. **Option 2**: This option is similar to Option 1 but includes a joint governance structure involving ORC and DCC elected members. This would create a forum for political discussion and provide oversight. A similar example is the Connecting Dunedin (transport) arrangement between ORC, DCC and Waka Kotahi/NZTA.
 - c. **Option 3**: ORC and DCC develop a fully integrated programme of work with agreed objectives, scope, and shared resources such as a jointly appointed programme director. As with Option 2, a joint governance structure involving ORC and DCC elected members would be put in place. Option 3 would draw from the example of the Wakatipu Transport Governance Group and Way2Go transport partnership between ORC, Queenstown-Lakes District Council and Waka Kotahi/NZTA.
- [6] The Committee made the following resolutions at that meeting:

That the Council:

- 1. Receives this report.
- 2. **Notes** the programme of work being delivered by ORC in relation to South Dunedin/Harbourside natural hazards adaptation.

¹ ORC Role in South Dunedin Harbourside Collaboration with DCC. Report No. P&S1885. Report to 1 December 2020 meeting of the Otago Regional Council Strategy and Planning Committee.

- 3. **Selects Option 3** presented in this report for continuing to collaborate with Dunedin City Council on delivery of that programme.
- 4. **Authorises** staff and the Chair to engage with Dunedin City Council to progress the preferred option and to report back to Council.
- [7] These resolutions have similar intent as the following resolution made by the Policy Committee on 17 October 2018²:

That through the Chair and CE we initiate discussion around forming a governance group on South Dunedin, including councillors.

[8] The desire to work collaboratively with DCC was formalised prior to that in the following resolution made by the Technical Committee on 24 July 2014³:

That Council work collaboratively with DCC on the climate change adaption work programme with respect to the South Dunedin harbourside area.

[9] This report provides an update on progress with implementing the resolutions of the December 2020 meeting of the Strategy and Planning Committee. It complements the update presented in the Chairperson's report to the 29 September 2021 meeting of Council.

DISCUSSION

- [10] Staff of both councils have been progressing arrangements for a more integrated programme of work for South Dunedin/Harbourside. Good progress has been made, with appointment of a joint programme manager. The programme manager is an employee of DCC, but their role is part-funded by ORC. ORC's funding contribution for the 2021/22 year is \$50,000. This was provided for in the 2021/31 Long Term Plan.
- [11] The programme manager's first substantive task is to complete a current state assessment or 'snapshot' of the South Dunedin Future (SDF) Programme, including canvassing current understandings across both councils of the vision, problem definition, outcomes and objectives, work streams and activities currently involved in the SDF Programme. This will be brought to Council next month for noting.
- In addition, staff of both Councils have worked together to jointly scope and procure a project that will provide a framework for how the Dynamic Adaptive Pathways Process (DAPP) could be applied to South Dunedin/Harbourside (Figure 2). This will inform a project plan that will be brought to Council for endorsement early next year.

² South Dunedin Collaboration. Report No. EHS1830. Report to 18 October 2018 meeting of the Otago Regional Council Policy Committee.

³ Update on South Dunedin Groundwater Monitoring and Sea Level Rise. Report No. 2014/0957. Report to 24 July 2014 meeting of the Otago Regional Council Technical Committee.

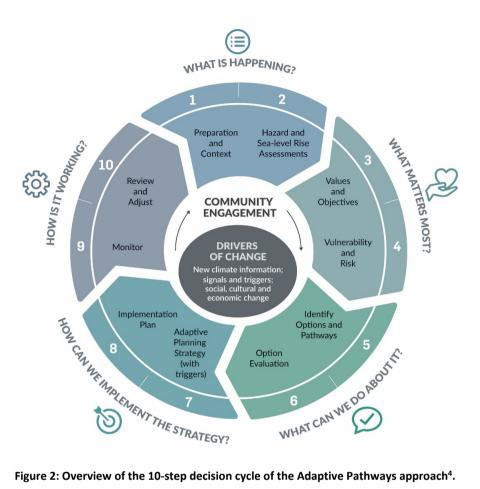


Figure 2: Overview of the 10-step decision cycle of the Adaptive Pathways approach4.

ORC's technical work on South Dunedin/Harbourside is continuing in conjunction with the programme planning work. Seven additional permanent monitoring bores have been drilled in the area between August and October 2021, bringing the total number of permanent monitoring wells to 315 (Figure 3). Additional temporary groundwater pumping sites were also drilled to assess shallow and deep groundwater flow at points beneath South Dunedin, important data for new models (Figure 4). Core samples were also extracted during the drilling programme, from which material can be dated to improve understanding of past vertical land movements along Dunedin's coastline, and their implications for future relative sea level change. Samples and data collected in this recent work are being analysed by GNS Science and ORC Science and Natural Hazards team members.

⁴ Coastal Hazards and Climate Change, Guidance for Local Government, Ministry for the Environment, Publication ME1341, December 2017.

⁵ Permanently monitored sites as of October 2021. Five additional piezometers installed by DCC and University of Otago are occasionally accessed for readings and may be permanently instrumented with data loggers in future.



Figure 3: Overview of the South Dunedin/Harbourside groundwater monitoring network completed in September 2021



Figure 4: Drilling rig set up for aquifer testing in South Dunedin (Tonga Park, October 2021)

ORC is working with the University of Otago, School of Surveying on improving the monitoring network for vertical land motion in South Dunedin. The current focus is on defining the coverage of the network and identifying adequate sites in the South Dunedin/Harbourside area to install the monitoring equipment. It is planned to install the equipment this financial year. The improved network will provide a better understanding of vertical land motion and its relationship to long-term land motion, which has implications for future relative sea level. It complements ORC's continuous monitoring of land motion at the Green Island sea level recorder.

CONSIDERATIONS

Policy Considerations

[15] Council's previous resolutions to do with collaboration with DCC are noted in the paper.

Financial Considerations

[16] There are none arising directly from this paper.

Significance and Engagement

[17] This paper does not trigger ORC's policy on Significance and Engagement.

Legislative Considerations

[18] The likely reforms of the Resource Management Act and strengthening of provisions to do with local authority leadership for climate change adaptation are noted.

Risk Considerations

[19] There are none arising directly from this paper.

NEXT STEPS

[20] Continue the current state analysis and bring to Council next month for noting.

ATTACHMENTS

Nil

8.1. Recommendations of the Strategy and Planning Committee Resolution

That the Council adopts the resolutions of the 13 October 2021 Strategy and Planning Committee.

Report	Resolution	Res#	Mover/ Seconder
TAG Report	1) Notes this report	SP21-112	Cr Malcolm / Cr Noone
Strategic Directions - Approval	1) Adopts the following amendment to the Strategy Directions document: a) Addition of reference to mitigation and reduction under climate change.	SP21-113	Cr Calvert / Cr Forbes
Strategic Directions - Approval	1) Adopts the following amendment Strategy Directions document: a) Customer needs to be moved up the list of commitments.	SP21-114	Cr Calvert / Cr Forbes
Strategic Directions - Approval	1) Adopts ORC's Strategic Directions in Appendix 1.	SP21-115	Cr Calvert / Cr Forbes
Cosy Homes Trust Annual Report 2021	1) Notes this report.	SP21-116	Cr Malcolm / Cr Noone
Otago Greenhouse Gas (GHG) Profile Update	1) Notes this report	SP21-117	Cr Wilson / Cr Calvert
Otago Greenhouse Gas (GHG) Profile Update	1) Delegate to the Chair, writing a letter to appropriate Ministers to seek clarification and consideration of issues based on the Otago Greenhouse Gas paper October 2021 that are presenting to Otago; And invite representatives to meet with Council.	SP21-118	Cr Wilson / Cr Calvert
LWRP Governance Group Update – Otago 2021	1) Notes this report.	SP21-119	Cr Calvert / Cr Wilson

8.2. Recommendations of the Otago Southland Regional Transport Committee Resolution

That the Council adopts the resolutions of the 1 October 2021 Otago Southland Regional Transport Committee.

Report	Resolution	Res#	Mover/ Seconder
9.1 Regional Land Transport Plan Programme 2018- 2021 Final Project Status Report	1) Note the report and provide direction on any actions required, based on the information provided.	N/A	Cr Wilson / Cr Baird
9.2 Regional Land Transport Plan 2021-2024 Update - September 2021	1) Note the report and to provide staff with direction based on the information provided.	N/A	Cr Forbes / Cr O'Malley
9.3 Waka Kotahi NZ Transport Agency Update	1) Note the report and provide any feedback to Waka Kotahi NZ Transport Agency included in the presentation.	N/A	Cr Baird / Cr Forbes
9.3 Waka Kotahi NZ Transport Agency Update	1) Give instruction for a formal letter to be sent to the agency, highlighting previous correspondence in relation to the Mataura Intersection Safety Project and to request that this project be given priority to the development of the next stages in the funding process.	N/A	Cr Wilson / Cr O'Malley
9.4 Canterbury Mayoral Forum Letter	1) Note the report	N/A	Cr Baird / Cr Forbes
9.4 Canterbury Mayoral Forum Letter	1) Otago Southland combined RTC's support the Canterbury Mayoral Forum approach to the Minister of Transport and request that the matters included be referred to the South Island RTC's chairs Group for further discussion across the South Island action	N/A	Cr McCallum / Cr Forbes
9.5 Regional Speed Management Plan Proposal – Combined RTC's Submission	1) Note the report and provide any feedback to the Waka Kotahi NZ Transport Agency on the report.		Cr Baird / Cr Wilson

9.1. Chairperson's Report

Prepared for: Council

Activity: Governance Report

Author: Cr Andrew Noone, Chairperson

Date: 27 October 2021

ORC COMMUNITY SURVEY

[1] Versus Research are currently undertaking our Community Survey, the survey seeks feedback from residents about what they think about the region and Council's role in the region. The survey involves a sample size of 1700 (as per Council's direction), and once completed the survey results will be reported back in late November or early December 2021.

QUEENSTOWN TRANSPORT GOVERNANCE GROUP - 5 OCTOBER 2021

Ladies Mile Masterplan – summary of position:

- [2] The masterplan on its own won't alleviate the current traffic congestion issues that occur at peak hours.
- [3] A district-wide transport intervention (including an enhanced Public Transport services and infrastructure) approach is required with the masterplan outcomes supporting modal shift and Transport Demand Management and Travel Behaviour change.
- [4] Development is likely to span 10-15 years allowing interventions to occur alongside development.
- [5] Clearly, we have an important role to play in achieving modal shift, particularly with Public Transport, but also with our Regional Land Transport planning role, which is equally important, as districts such as Queenstown Lakes grapple with significant population growth.
- [6] Public Transport improvements flagged in our LTP for the QLDC district are subject to Business Case processes.

CONNECTING DUNEDIN GOVERNANCE GROUP - 19 OCTOBER 2021

Presentation from Robert Quigley – Public Health Impact Assessment report. The report focused on accessibility and connectivity to health services for all, under the various scenarios of infrastructure improvements being promoted to align with the New Dunedin Hospital development. The report included surveys of various sector groups, including people with disabilities, patients, visitors, staff, senior citizens and students, who provided feedback about their experiences and challenges with the current roading network, not only when accessing the hospital services, but accessing Dunedin's CBD in general.

- [8] Staff from Waka Kotahi provided an update on progress towards preparing a Programme Business Case to be presented to the Waka Kotahi Board at either their November or December meeting.
- [9] ORC confirmed our commitment to Public Transport improvements as per the LTP, but subject to business case processes with Waka Kotahi.

REGIONAL SECTOR GROUP - 3 SEPTEMBER 2021

At the last Regional Sector Group these were some of the topics discussed:

- [10] President and CEO LGNZ spoke about engaging with the Government on the reform agenda.
- [11] Ministers Parker and O'Conner spoke about Freshwater Reform and Overseer.
- [12] Miles Hurrell, CEO Fonterra, spoke about engaging with the Regional Sector, and the challenges of working in a COVID environment.
- [13] Update from Bill Bayfield, CEO of Taumata Arowai, the new drinking water regulator.

UPCOMING MANA TO MANA MEETING ON 9 NOVEMBER 2021

- [14] This meeting will consider expanding the membership of Mana to Mana to all Councillors.
- [15] Mana to Mana is a consensus-based ropu (group) and it will be important to protect the integrity of that, with an expanded membership. Staff are working with Aukaha to set up learning opportunities to help increase Governance's bicultural competency. Bicultural competency is the ability to work alongside Te Ao Maori (Maori worldview) with confidence and understand how it is relevant to the work ORC does. A greater understanding of Te Reo, Tikanga (customs and traditional values), and the Treaty of Waitangi will benefit Council's commitment to a greater bicultural competency.

STAYING SAFE - PHILIP LAING HOUSE

Just a reminder when going through reception to the Councillors' Lounge in Philip Laing House, or to the toilet, masks must be worn, and you must maintain a two metre distance between members of the public. This is a Government-mandated rule for public-facing areas of local councils. One metre distancing should be maintained in the Chamber.

RECOMMENDATION

That the Council:

1) **Notes** this report.

LETTERS SENT / RECEIVED

- Letter from Hon David Parker, Minister for the Environment (dated 12 October 2021) establishment of the Local Government RM Reform Steering Group
- Letter to Mayor Hawkins DCC (dated 21 October 2021) Dunedin Public Transport DCC Annual Plan Submission

ATTACHMENTS

- Letter from Hon David Parker (dated 12 October 2021) Establishment of the Local Government RM Refo [9.1.1 - 3 pages]
- 2. Letter to Mayor Hawkins DCC (dated 21 October 2021) Dunedin Public Transport DCC Annual Plan Submission [9.1.2 1 page]

Hon David Parker BCom, LLB

Attorney-General
Minister for the Environment
Minister for Oceans and Fisheries
Minister of Revenue
Associate Minister of Finance



12 October 2021

Dear Mayors, Chairs and Chief Executives

Establishment of the Local Government RM Reform Steering Group

I am writing to confirm that the Local Government RM Reform Steering Group (Steering Group) has been established. Local government obviously has a key role in the resource management system.

The Steering Group will be a key point of contact between central and local government during the reform. It will provide a forum to contribute local government expertise and perspectives to the development and implementation of RM Reform policy advice.

The Group's membership reflects the range of New Zealand's councils and include members from metro, regional, provincial and rural councils. The appointments were approved by the Secretary for the Environment, following discussion with chief executives, Local Government New Zealand and Taituarā.

The Steering Group is not expected to be unanimous and will be able to provide diverse perspectives directly to ministers and to officials. Members of the Steering Group are not representative of their councils – each member brings their own experience and perspective to the work of the Steering Group. The Steering Group can also provide advice on the Government's wider engagement with local government on RM Reform.

Importantly, the Group will bring an implementation lens to its work. Getting implementation right, across the entire resource management system, is key to ensuring a workable, enduring new system.

The Steering Group is co-chaired by Mayor Toby Adams and Janine Smith, Deputy Secretary, Ministry for the Environment.

Officials will also continue to engage with technical experts from local government to test policy, drawing on their crucial expertise relevant to the reform. The Steering Group will have oversight of this and provide advice to officials.

I am looking forward to meeting with the Steering Group and have been briefed on their initial meeting.

Yours sincerely

Hon David Parker

Minister for the Environment

CC Hon Nanaia Mahuta, Minister of Local Government Stuart Crosby, President, Local Government New Zealand Susan Freeman-Greene, Chief Executive, Local Government New Zealand

Appendix 1 - Local government membership of the Steering Group

- Toby Adams Mayor of Hauraki
- Rachel Reese Mayor of Nelson
- Sam Broughton Mayor of Selwyn
- Bill Cashmore Deputy Mayor of Auckland
- Arama Ngapo Councillor, South Waikato
- Shaun Clarke Chief Executive, Far North District Council
- Aileen Lawrie Chief Executive, Opotiki District Council
- James Palmer Chief Executive, Hawke's Bay Regional Council
- Stefanie Rixecker Chief Executive, Environment Canterbury
- Mike Theelen Chief Executive, Queenstown Lakes District Council
- Megan Tyler Chief of Strategy, Auckland Council
- Wendy Walker Chief Executive, Porirua City Council

Private Bag 18041, Parliament Buildings, Wellington 6160, New Zealand +64 4 817 8710 | d.parker@ministers.govt.nz | beehive.govt.nz

Council Meeting Agenda - 27 October 2021 - CHAIRPERSON'S AND CHIEF EXECUTIVE'S REPORTS
Appendix 2
Terms of Reference – Local Government RM Reform Steering Group

Otago Regional Council

Our Ref: A1551084

21 October 2021

Mayor Aaron Hawkins Dunedin City Council P O Box 5054 Dunedin 9054

Email: mayor@dcc.govt.nz

Dear Aaron

Dunedin Public Transport - DCC Annual Plan Submission

Just wanting to confirm that the Otago Regional Council has no intention to consider a transfer of ownership and function of Dunedin's public bus services.

As we start to deliver on our Long Term Plan (LTP) and our Regional Public Transport Plan (RPTP), it is worth noting our commitment to increased budgets for passenger transport during the next decade, and a much more enabling RPTP.

These improvements in service levels are subject to successful business case outcomes, however, our commitment is embedded in both the LTP and the RPTP.

Yours sincerely

Andrew Noone **Chairperson**

0274301727

andrew.noone@orc.govt.nz

For our future

70 Stafford St, Private Bag 1954, Dunedin 9054 | **ph** (03) 474 0827 or 0800 474 082 | **www.orc.govt.nz**

9.2. Chief Executive's Report

Prepared for: Council

Activity: Governance Report

Author: Sarah Gardner, Chief Executive

Date: 21 October 2021

KEY MEETINGS ATTENDED

- 30 September Three Waters Update Mayors, Chairs & Chief Executives (Zoom)
- 30 September Zone 6 Three Waters meeting with Minister Mahuta (Zoom)
- 4 October Weekly catch-up with the Chair and Deputy Chair (Zoom)
- 4 October ELT Q+A Zoom session with all staff
- 6 October Regional Sector Shared Services Org Governance Group meeting (Zoom)
- 7 October Steering Committee meeting with Minister Mahuta (Zoom)
- 8 October Regional CEO Group fortnightly catch-up (Zoom)
- 11 October Weekly catch-up with the Chair and Deputy Chair (Zoom)
- 12 October CE Performance Review Committee
- 13 October Finance Committee, Strategy & Planning Committee, and Workshop on LWRP Regional Issues #3
- 14 October Public workshop on Annual Plan #1, and Audit & Risk Subcommittee
- 18 October Gathering together on Three Waters Mayors, Chairs and Chief Executives (Zoom)
- 18 October Three Waters Steering Group (Zoom)
- 18 October Weekly catch-up with the Chair and Deputy Chair (Zoom)
- 19 October Joint Aukaha/ORC ELT catch-up prior to next Mana to Mana meeting
- 19 October Connecting Dunedin Governance Group (Zoom)
- 19 October ORC Head Office briefing with GHD
- 20 October Met with Mandy Bell and Julie Perry from Wai Wanaka
- 21 October Live call from Waka Kotahi CE 2021 Moving Together (Zoom)
- 21 October Met with Chair Andrew Noone and Cr Kate Wilson
- 21 October The Chairman and I met with Fonterra reps (Philippa Fourie, Manager Local Government & Stakeholder Affairs, and Robb Stevens, Manager Local Government & Stakeholder Affairs for the South Island) (Zoom)
- 22 October Regional CEO Group fortnightly catch-up (Zoom)
- 22 October New employee and CE meet and greet session
- 26 October Planning framework meeting with ELT
- 26 October South Island Regional Councils Governance Group (Chairs/Deputy Chairs/CEOs) (Zoom)

RECOMMENDATION

That the Council:

1) Notes this report.

DISCUSSION

Customer Experience Transition

[1] The transition of our customer experience function in Dunedin from Regional House in Stafford Street to Philip Laing House, Level 2 is now complete. There is no longer any customer experience offering in Stafford Street. Contractors and visitors can access Stafford Street where we now have an electronic sign in system that alerts the staff member they are meeting with, that they have arrived. Mask use is still required in the Stafford Street reception area as it is deemed public space.

Wai Wanaka

[2] I met with Wai Wanaka representatives to discuss work programmes, including work undertaken under the Freshwater Improvement Fund and Jobs for Nature funding. We continue to look for opportunities to collaborate, and the discussion was timely given our imminent commencement of the Upper Lakes Rohē work for the new Land and Water Regional Plan. Discussions also covered the current arrangements on our shared site in Wanaka and the possibility of extending the arrangements.

ATTACHMENTS

Nil

That the Council excludes the public from the following part of the proceedings of this meeting (pursuant to the provisions of the Local Government Official Information and Meetings Act 1987) namely:

General subject of each matter to be considered	Reason for passing this resolution in relation to each matter	Ground(s) under section 48(1) for the passing of this resolution
1.1 Minutes of 29 September 2021 public excluded Council Meeting	To protect the privacy of natural persons, including that of deceased natural persons – Section 7(2)(a); To enable any local authority holding the information to carry out, without prejudice or disadvantage, commercial activities – Section 7(2)(h); To enable any local authority holding the information to carry on, without prejudice or disadvantage, negotiations (including commercial and industrial negotiations) – Section 7(2)(i)	
3.1 Chief Executive Performance Review Committee Report Back	To protect the privacy of natural persons, including that of deceased natural persons – Section 7(2)(a)	Section 48(1)(a) - Subject to subsection (3), a local authority may by resolution exclude the public from the whole or any part of the proceedings of any meeting only on 1 or more of the following grounds: (a) that the public conduct of the whole or the relevant part of the proceedings of the meeting would be likely to result in the disclosure of information for which good reason for withholding would exist,

This resolution is made in reliance on section 48(1)(a) of the Local Government Official Information and Meetings Act 1987 and the particular interest or interests protected by section 6 or section 7 of that Act or section 6 or section 7 or section 9 of the Official Information Act 1982, as the case may require, which would be prejudiced by the holding of the whole or the relevant part of the proceedings of the meeting in public are shown above after each item.