

Programme

12:00pm – Welcome & introductions

12:10pm – Mana whenua

12:20pm - ORC presentation

- The what, why, & how of the plan
- Visions & values
- Your feedback

1:15pm – Next steps

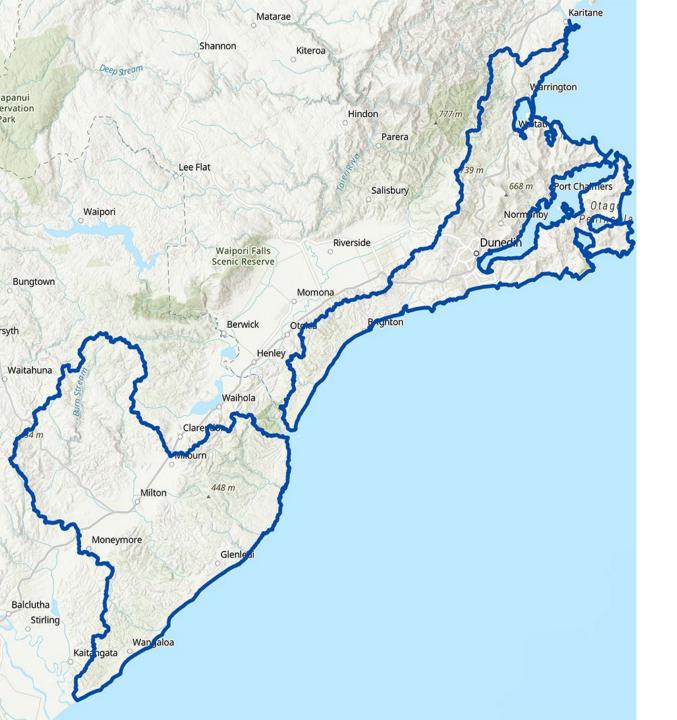
1:25pm – Any final questions

1:30pm – Meeting finishes









Dunedin & Coast FMU David Cooper

Principal Advisor, Otago Regional Council

- Introductions
- Online meeting logistics
- Dunedin & Coast FMU
- Discussion, Q&As









Mana whenua perspective







What is a Land and Water Regional Plan? **Amber Smith**

Freshwater & Land Policy Analyst, ORC

- Tells us how we manage activities that have an impact on health of our freshwater and land
- Objectives (desired outcomes), Policies (how to get there), Rules & Limits (may need a resource consent)







Why do we need a new Plan?

- Our current water plan is out-of-date
- New challenges and issues
- Changing expectations and new legislation









The Hierarchy of Plans Te Tiriti o Waitangi

Resource Management Act 1991



National Policy Statements, Environmental Standards and Regulations



Regional Policy Statement



Regional Plans

Air Plan, Coast Plan Regional Council

Land and Water Regional Plan









Te Mana o te Wai new fundamental concept & shared responsibility

1st

 The health and well-being of water bodies and freshwater ecosystems

2nd

• the health needs of **people** (such as drinking water)

3rd

 the ability of people and communities to provide for their social, economic, and cultural wellbeing, now and in the future







How are we doing

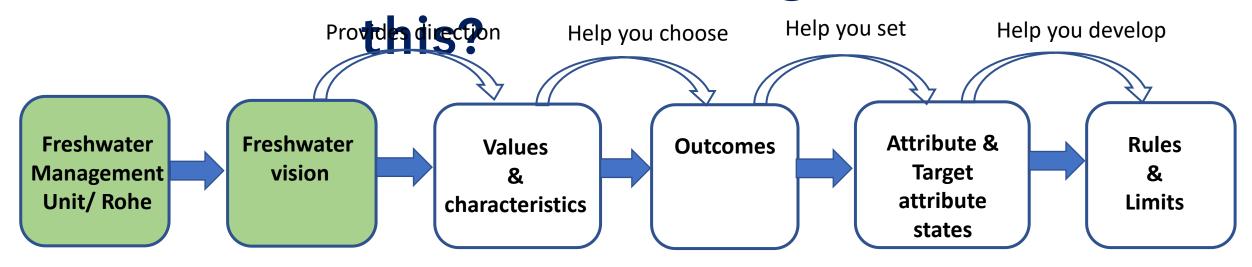
- Partnering with IWI ?
- Building on past consultation
- Collating new and existing technical information (hydrology, ecology, economics)
- Engaging with communities to better understand what you value and what you want the environment to look like in the future.







How are we doing



For example:

FMU vision excerpt =

Reduction of urban discharges so water is safe for human contact by 2040

Value =

Water Quality

Characteristic = Risk of getting sick

Outcome =

Dunedin's urban streams are safe for swimming and wading throughout the year Attribute =

E.coli

Rules =

Controls on storm & wastewater discharges to urban streams.









Q& A







Dunedin & Coast FMU

- Relationship of KV IShOMh wāhi tūpuna is sustained
- Healthy estuaries, lagoons and coastal waters support thriving mahika kai
- Easy migration of freshwater indigenous species
- No further modification of water bodies, restore where possible
- Reduction of urban discharges so water is safe for human contact









Dunedin & Coast FMU

values

Compulsory values

Ecosystem health includes:

- Water quality
- Water quantity (River flow and lake level)
- Habitat
- Aquatic life Plants or animals that live in or near water
- Ecological processes

Human contact (swimming)

Threatened species

Mahika kai

Values that must be considered

Natural character Fishing

Water take and use

- Hydro-electricity
- Animal drinking water
- Communal & domestic use
- Economic, commercial or productive uses
- Wai tapu
- Tauranga waka

Other values identified

Non-contact recreation (e.g. walking, camping, picnicking) Wāhi tupuna Something else?

FMU/Rohe consultation

March 2022 Strates and discuss their characteristics (to inform

setting environmental outcomes)

Mid 2022 Present and discuss management options to achieve environmental

outcomes

Late 2022 Present a preferred management option

Dec 2023 Proposed Land and Water Regional Plan notified







How can you have a say?

Complete the survey and pin your interests on our mapping tool

- Online https://yoursay.orc.govt.nz/lwrp2022
- or contact customer services to request a paper version of the survey
 - 0800 474 082
 - CustomerServices@orc.govt.nz










Q& A









Next steps & session wrapheupvey closes 14 April 2022

- We will be in your area in mid-2022
- Stay connected:
 - www.orc.govt.nz
 - On-Stream e-newsletter

Thank you!





