APPENDIX 1

Proposed Plan Change 5A (Lindis: Integrated Water Management)

CONSULTATION DRAFT

Regional Plan: Water for Otago



ii

Introduction

The Otago Regional Council has prepared Proposed Plan Change 5A (Lindis: Integrated water management) to the Regional Plan: Water for Otago. Proposed Plan Change 5A:

- Sets a management regime (allocation limits and minimum flow) for surface water and connected groundwater in the Lindis catchment;
- Sets maximum allocation volumes for specified aquifers within the Bendigo-Tarras Basin;
- Maps the minimum flow catchment boundaries and monitoring site associated with the Lindis River in the B-series of the Water Plan Maps; and
- Maps the boundaries of the Lower Tarras, Bendigo and Ardgour Valley Aquifers; and amending the boundaries of the Lindis Alluvial Ribbon Aquifer in the Cseries of the Water Plan Maps.

This document should be read in conjunction with:

- Section 32 Report Evaluation Report; and
- The Regional Plan: Water for Otago operative as at 1 October 2013.

Amendments to the Regional Plan: Water as a result of Proposed Plan Change 5A are shown as follows: (additions <u>underlined</u>, deletions <u>struck out</u>).

Any person may make comments on this consultation draft. You may do so by sending written comments to the Otago Regional Council, or by telephone.

Post to	Otago Regional Council Private Bag 1954 Dunedin 9054		
Fax to	(03) 479 0015		
Email to	policy@orc.govt.nz		
Deliver to	Otago Regional Council		
	70 Stafford Street Dunedin	William Fraser Building Dunorling Street Alexandra	The Station, First Floor Cnr Shotover and Camp Streets Queenstown
Telephone	(03) 474 0827; 0800 474 082		

Comments will be received until 5pm on Friday 23 May 2014.

iv

Table of Contents

Ref 1 Policy 6.4.5 (pages 6-21 to 6-23 of plan*)	2
Ref 2 Rule 12.1.4.4 (pages 12-9 to 12-10 of plan)	6
Ref 3 Schedule 2 (pages 20-59 to 20-63 of plan)	10
Ref 4 Schedule 4 (pages 20-66 to 20-67of plan)	15
Ref 5 Minor and consequential changes	18
Ref 6 Maps	20

^{*} Regional Plan: Water for Otago operative as at 1 October 2013.

vi

6 Water Quantity



6.1 to 6.3 [*Unchanged*]

6.4 Policies applying to the management of the taking of water

6.4.0 to 6.4.4 [*Unchanged*]

- 6.4.5 The minimum flows established by Policies 6.4.3, 6.4.4, 6.4.6, 6.4.9 and 6.4.10 will apply to resource consents for the taking of water, as follows:
 - (a) In the case of new takes applied for after 28 February 1998, upon granting of the consent; and
 - (b) In the case of any resource consent to take water from within the Taieri above Paerau and between Sutton and Outram, Welcome Creek, Shag, Kakanui, Water of Leith, Lake Hayes, Waitahuna, Trotters, Waianakarua and Lake Tuakitoto catchment areas as defined in Schedule 2A, subject to the review of consent conditions under Sections 128 to 132 of the Resource Management Act; and
 - (c) In the case of any existing resource consent to take water from the Lindis catchment area, Luggate catchment area, Manuherikia catchment area (upstream of Ophir) and the Taieri catchment areas Paerau to Waipiata, Waipiata to Tiroiti, and Tiroiti to Sutton, as defined in Schedule 2A, upon collective review of consent conditions within those catchments under Sections 128 to 132 of the Resource Management Act; and
 - (d) In the case of any existing resource consent to take water within a catchment area not specified in Schedule 2A, upon the establishment of a minimum flow set for the water body by a plan change, subject to the review of consent conditions under Sections 128 to 132 of the Resource Management Act.

Explanation

This policy provides for the application of minimum flows to consents as follows:

- 1. New takes are subject to minimum flow provisions when the consent is granted.
- 2. For resource consents to take from rivers within catchments specified in Schedule 2A, except for the <u>Lindis</u>, Luggate, Manuherikia (upstream of Ophir) and the Taieri between Paerau and Sutton, the minimum flow provisions apply, subject to the review of consent conditions under Sections 128 to 132 of the RMA.
- 3. For the <u>Lindis</u>, Luggate, Manuherikia (upstream of Ophir) and the Taieri between Paerau and Sutton, the minimum flows will not apply until after a collective review of the consents in the catchments. This will occur before 2021 if there is agreement by the holders of mining privileges (deemed permits) to adhere to the minimum flows, or on the expiry of the mining privileges on 2 October 2021. Where environmental benefit will result from applying minimum flows to any

- resource consents (other than deemed permits) in these catchments, the review of those resource consent conditions may also occur earlier.
- 4. For resource consents to take from rivers within catchments not specified in Schedule 2A, the minimum flow provisions will apply from the operative date of a plan change setting the minimum flow for the river, subject to the review of consent conditions under Sections 128 to 132 of the RMA.

Reviews under Section 128 of the Resource Management Act will be undertaken simultaneously on all reviewable takes within each catchment, in the interests of equity.

In the case of mining privileges in respect of water (deemed permits, see Appendix 2) the Resource Management Act provides for their continuation without restriction, unless compensation is made, until they expire in 2021. However, arrangements for the conversion of such permits to resource consents may be developed before that time. Alternatively, arrangements for voluntary adherence by deemed permit holders to the minimum flows may occur. Under voluntary arrangements, or conversion of deemed permits to resource consents, or in 2021, these resource consents or deemed permits will become subject to the minimum flows established by this Plan.

The process of consent review must be completed by 2 October 2021, allowing coordination with the review of any deemed permits that may be operating in an area.

Principal reasons for adopting

This policy is adopted to enable the minimum flow provisions of the Plan to be applied as soon as practicable to existing resource consents to take water.

In the <u>Lindis catchment area</u>, <u>Luggate</u> catchment area, Manuherikia catchment area (upstream of Ophir) and Taieri catchment areas between Paerau and Sutton, there is a very high proportion of mining privileges. Therefore the application of minimum flows to resource consents may be timed to coincide with their application to deemed permits (either through voluntary methods or in 2021). Where environmental benefit will result from applying minimum flows to any resource consents (other than deemed permits) in these catchments, the review of those resource consent conditions may also occur earlier.

In unscheduled catchments the minimum flows, once established and set by a plan change, will be applied to the reviewable consents in those catchments.

This will ensure that restricting water takes will result in actual environmental benefits.

Rules: 12.1.4.2 to 12.1.5.1

Other methods: 15.9.1.3, 15.9.1.4

6.4.6 to 6.7.8 [Unchanged]

12

Rules: Water Take, Use and Management



12.0. [Unchanged]

12.1.1 to 12.1.3 [*Unchanged*]

12.1.4 Restricted discretionary activities: Resource consent required

12.1.4.1 to 12.1.4.3 [Unchanged]

12.1.4.4 Taking and use of surface water as primary allocation applied for prior to 28 February 1998 in the following Schedule 2A catchments:

Lindis Catchment (Map B6)

Luggate Catchment (Map B1a),

Manuherikia Catchment Upstream of Ophir (Maps B2 and B4), Taieri Catchment Paerau to Waipiata (Maps B2 and B4), Taieri Catchment Waipiata to Tiroiti (Maps B2, B3 and B4), and Taieri Catchment Tiroiti to Sutton (Maps B3 and B4):

- (i) This rule applies to the taking of surface water, as primary allocation, in the above catchment areas, if the taking was the subject of a resource consent or other authority:
 - (a) Granted before 28 February 1998; or
 - (b) Granted after 28 February 1998, but was applied for prior to 28 February 1998; or
 - (c) Granted to replace a resource consent or authority of the kind referred to in paragraph (a) or (b).
- (ii) Unless covered by Rule 12.1.1A.1, the taking and use of surface water to which this rule applies is a *restricted discretionary* activity. The matters to which the Otago Regional Council has restricted the exercise of its discretion are set out in Rule 12.1.4.8.
- (iii) The minimum flows set out in Schedule 2A of this Plan for the above catchments shall affect the exercise of every resource consent or other authority, of the kind referred to in paragraph (i) of this rule, in the Luggate catchment area, Manuherikia catchment area (upstream of Ophir). Lindis catchment area and Taieri catchment areas Paerau to Waipiata, Waipiata to Tiroiti and Tiroiti to Sutton, upon review of consent conditions.
- (iv) The conditions of all such consents will be reviewed by the Otago Regional Council under Sections 128 to 132 of the Act to enable the minimum flows set by Schedule 2A to be met, the volume and rate of take to be measured in accordance with Policy 6.4.16 and the taking to be subject to Rule 12.1.4.9.
- (v) The minimum flows set in Schedule 2A for the Luggate catchment area, Manuherikia catchment area (upstream of

6

Ophir), Lindis catchment area and Taieri catchment areas Paerau to Waipiata, Waipiata to Tiroiti and Tiroiti to Sutton, shall not apply to any consents referred to in clause (i), paragraphs (a) to (c) of this rule until the review of consent conditions set out in clause (iv) of this rule occurs.

12.1.4.4A [Repealed – 1 March 2012]

12.1.4.5 to 12.1.4.9 [*Unchanged*]

12.1.5 to 12.1.6 [Unchanged]

12.2 to 12.11 [*Unchanged*]

8

20 Schedules



10

2. Schedule of specified restrictions on the exercise of permits to take surface water

This schedule provides specified minimum flows applying to the taking of surface water within primary and supplementary allocation from catchments identified in Maps B1 to B56, and Welcome Creek. The schedule should be read in conjunction with the policies contained in section 6.4.

Schedule 2A specifies minimum flows that apply to the primary allocation water taken from the Shag, Kakanui, Welcome Creek, Water of Leith, Taieri, Lake Hayes, Manuherikia, Waitahuna, Waianakarua, Trotters, <u>Lindis</u>, <u>Luggate</u> and <u>Lake Tuakitoto catchments</u>, as identified in Maps B1 to B5. The last column of Schedule 2A also specifies the primary allocation limit in accordance with Policy 6.4.2(a) for the whole catchments of the rivers and lakes. The catchment areas for the primary allocation limits set by Policy 6.4.2(a) may be larger than those specified on Maps B1 to B56.

Schedule 2B specifies minimum flows that apply to specified blocks of supplementary allocation for some catchments. Additional supplementary allocation may be granted under Policies 6.4.9 and 6.4.10.

Schedule 2 identifies minimum flows in litres per second and the site at which flows will be monitored. When the minimum flow is reached, consents to take water from the identified catchment will cease or will be suspended by the Otago Regional Council, in accordance with Policy 6.4.11 of this Plan. The flows listed in Schedule 2, which trigger suspension, use the instantaneous flow rates.

In accordance with Policy 6.4.1A, groundwater takes from aquifers listed in Schedule 2C and identified in the C-series maps, and other connected groundwater, are considered against primary or supplementary allocation provided for by Policies 6.4.2 and 6.4.9 and where listed in Schedules 2A and 2B, and may be subject to the minimum flows identified.

Schedule 2D identifies matters to be considered when making additions to these schedules through a plan change.

2A Schedule of specific minimum flows for primary allocation takes in accordance with Policy 6.4.3, and primary allocation limits in accordance with Policies 6.4.2(a) and 6.4.1A

The following schedule:

- Identifies the minimum flows that apply to the taking of surface water, which includes groundwater managed as surface water in terms of Policy 6.4.1A within primary allocation from the catchments shown in Maps B1 to B56, Welcome Creek and aquifers shown in the C-series maps. Maps B1- B56 identify the location of catchment area boundaries and numbered monitoring sites referred to in the schedule for setting and measuring the minimum flows.
- 2. Specifies the primary allocation limit in accordance with Policy 6.4.2(a). That limit is exceeded in catchments where the consented takes as at 28 February 1998 (or 19 February 2005 in the Welcome Creek catchment, or 7 July 2000 in the Waianakarua catchment) set a higher limit in accordance with Policy 6.4.2(b). The catchments in which the limit set by Policy 6.4.2(a) is exceeded by Policy 6.4.2(b) (as at 20 December 2008 1 April 2014) are the Shag, Kakanui, Taieri, Lake Hayes, Lindis, Luggate and Manuherikia.

Catchment See Maps B1- B5 <u>6</u>	Monitoring Site (with MS number) See Maps B1– B <u>56</u>	Minimum flow (litres per second – instantaneous flow)	Primary Allocation Limits in accord with Policy 6.4.2(a) (litres per second – instantaneous flow)
Welcome Creek catchment	Steward Road	600	600 Welcome Creek catchment from mouth to headwaters (Also subject to Table 12.1.4.2)
Kakanui catchment (a) October to April inclusive	Mill Dam (MS 3) and McCones (MS 3b)	250 (300 for secondary permits) If 250 breached, flow must return to 400 before taking can recommence.	750 Kakanui catchment from mouth to headwaters excluding the Waiareka Creek and Island Stream catchments.
(b) May to September inclusive	Clifton Falls (MS 3a) Mill Dam (MS 3) and McCones (MS 3b)	400 for primary and secondary permits	
Waianakarua catchment	Browns Pump (MS 13)	200 (October to April) 400 (May to September)	190 Waianakarua catchment from mouth to headwaters
Trotters catchment	Mathesons Weir (MS 12)	10 (October to April) 35 (May to September)	15 Trotters catchment from mouth to headwaters

12

Catchment See Maps B1- B <u>56</u>	Monitoring Site (with MS number) See Maps B1– B5 <u>6</u>	Minimum flow (litres per second – instantaneous flow)	Primary Allocation Limits in accord with Policy 6.4.2(a) (litres per second – instantaneous flow)
Shag catchment (both minimum flows apply)	Goodwood Pump (MS 1) Craig Road (MS 2)	28 150	280 Shag catchment from mouth to headwaters
Water of Leith catchment	Water of Leith at University Footbridge (MS 4)	94	140 Water of Leith catchment from mouth to headwaters
Taieri River upstream of Paerau	Paerau Dam (MS 5a)	850	
Taieri River catchment between Paerau and Waipiata	Taieri River at Waipiata (MS 5)	1000	
Taieri River catchment between Waipiata and Tiroiti	Taieri River at Tiroiti (MS 5b)	1100	4860 Taieri River catchment from mouth to headwaters.
Taieri River catchment between Tiroiti and Sutton	Taieri River at Sutton (MS 6) Taieri River at	1250 2500	
Taieri River catchment between Sutton and Outram	Outram (MS 6a)		
Lindis River catchment	Lindis River at Ardgour Road (MS 14)	750 (October to November) 450 (December to April) 750 (May) 1600 (June to September)	1000 Lindis River catchment from mouth to headwaters
Luggate catchment	SH6 Bridge (MS 11)	180 (November to April) 500 (May to October)	500 Luggate catchment from mouth to headwaters
Lake Hayes catchment area	Mill Creek at Fish Trap (MS 7)	180	260 Lake Hayes catchment from lake outlet to headwaters
Manuherikia River catchment upstream of Ophir	Manuherikia River at Ophir (MS 8)	820	3200 Manuherikia catchment from mouth to headwaters
Waitahuna River catchment	Waitahuna River at Tweeds Bridge (MS 9)	450	650 Waitahuna catchment from mouth to headwaters
Lake Tuakitoto catchment	Lovells Creek at SH1 (MS 10)	5	30 Lake Tuakitoto catchment from mouth to headwaters

Consultation draft for Proposed Plan Change 5A (Lindis: Integrated Water Management) to the Regional Plan: Water for Otago

2B Schedule of supplementary allocation blocks and specific minimum flows in accordance with Policy 6.4.9(c)

Catchment (See Maps B1– B <u>56</u>) & Supplementary	Minimum Flow (litres per second – instantaneous flow) at the monitoring site(s)	Supplementary Allocation Block (litres per second –
Block Number	(See Maps B1– B <u>56</u>)	instantaneous flow)
Welcome Creek	1000	400
catchment	At Steward Road (MS 14)	(Also subject to Table
(first supplementary		12.1.4.2)
allocation block)	English wining and Complicated Indiana	
Kakanui catchment	For each minimum flow listed below: 1. At Mill Dam (MS 3) for takes downstream of Clifton Falls monitoring site; or 2. At both Mill Dam (MS 3) and Clifton Falls (MS 3a) for takes upstream of Clifton Falls monitoring site.	
Kakanui catchment	October to April: 1050	October to April: 300
(first supplementary allocation block)	May to September: 1500	May to September: 500
Kakanui catchment	All subsequent minimum flows	All subsequent
(subsequent	corresponding to supplementary allocation blocks in the Kakanui	supplementary allocation blocks in the Kakanui
supplementary allocation blocks)	catchment will be based on the following	catchment will be based on
unocurion blocks)	formula:	the following sizes:
	October to April: 1050 + (300 x number of supplementary allocation block*)	October to April: 300
	May to September: 1500 + (500 x number of supplementary allocation block*)	May to September: 500
	* 2 for the 2 nd , 3 for the 3 rd allocation	
	block, and so on.	
Waianakarua	311	100
catchment (first supplementary	At Browns Pump (MS 13)	
allocation block)		
Trotters catchment	October to April: 30	15
(first supplementary	at Mathesons Weir (MS 12)	
allocation block)	May to September: 50	15
	at Mathesons Weir (MS 12)	
Trotters catchment	October to April: 60	30
(second supplementary	at Mathesons Weir (MS 12)	20
allocation block)	May to September: 80 at Mathesons Weir (MS 12)	30
Trotters catchment	October to April: 90	30
(third supplementary	at Mathesons Weir (MS 12)	
allocation block)	May to September: 110 at Mathesons Weir (MS 12)	30

Catchment (See Maps B1– B <u>56</u>) & Supplementary Block Number	Minimum Flow (litres per second – instantaneous flow) at the monitoring site(s) (See Maps B1–B56)	Supplementary Allocation Block (litres per second – instantaneous flow)
Shag catchment	650	
(first supplementary	At Craig Road (MS 2)	
allocation block)		100
	401	
	At Goodwood Pump (MS 1)	
Shag catchment	750	100
(second supplementary	At Craig Road (MS2)	
allocation block)		
	501	
	At Goodwood Pump (MS1)	
Lindis catchment	May to November: 2200	500
(first supplementary	At Ardgour Road (MS 14)	
allocation block)	December to April: 1600	500
	At Ardgour Road (MS 14)	
Lindis catchment	May to November: 2700	500
(second supplementary	At Ardgour Road (MS 14)	
allocation block)	December to April: 2100	500
	At Ardgour Road (MS 14)	

2C Schedule of aquifers where groundwater takes are to be considered as primary allocation, and subject to minimum flows of specified catchments in accordance with Policy 6.4.1A

Aquifer Name	Map Reference	Catchment to which primary or supplementary allocation limits apply, and minimum flows may apply*
Kakanui-Kauru Alluvium Aquifer	C10	Kakanui catchment*
Shag Alluvium Aquifer	C11	Shag catchment*
Lindis Alluvial Ribbon Aquifer	C1b	Lindis catchment**
Cardrona Alluvial Ribbon Aquifer	C1a	Cardrona catchment upstream of the Mount Barker recorder site**
Lowburn Alluvial Ribbon Aquifer	C3	Lowburn Stream**

^{*} as given in Schedules 2A and 2B.

^{**} as provided for by Policies 6.4.2, 6.4.3 and 6.4.9.

4. Schedule of specified restrictions on the exercise of permits to take groundwater

This schedule sets out restrictions that apply to the taking of groundwater from certain aquifers in Otago.

Schedule 4A identifies maximum allocation volumes for the taking of groundwater from aquifers indentified in the C-series maps, in accordance with Policy 6.4.10A(a)(i) of this Plan. Schedule 4B identifies water levels at which the taking of groundwater will be restricted in accordance with Policy 6.4.10A(b) of this Plan. Schedule 4C identifies matters to be considered when making additions to these schedules through a plan change.

4A Maximum allocation volumes for groundwater takes from aquifers

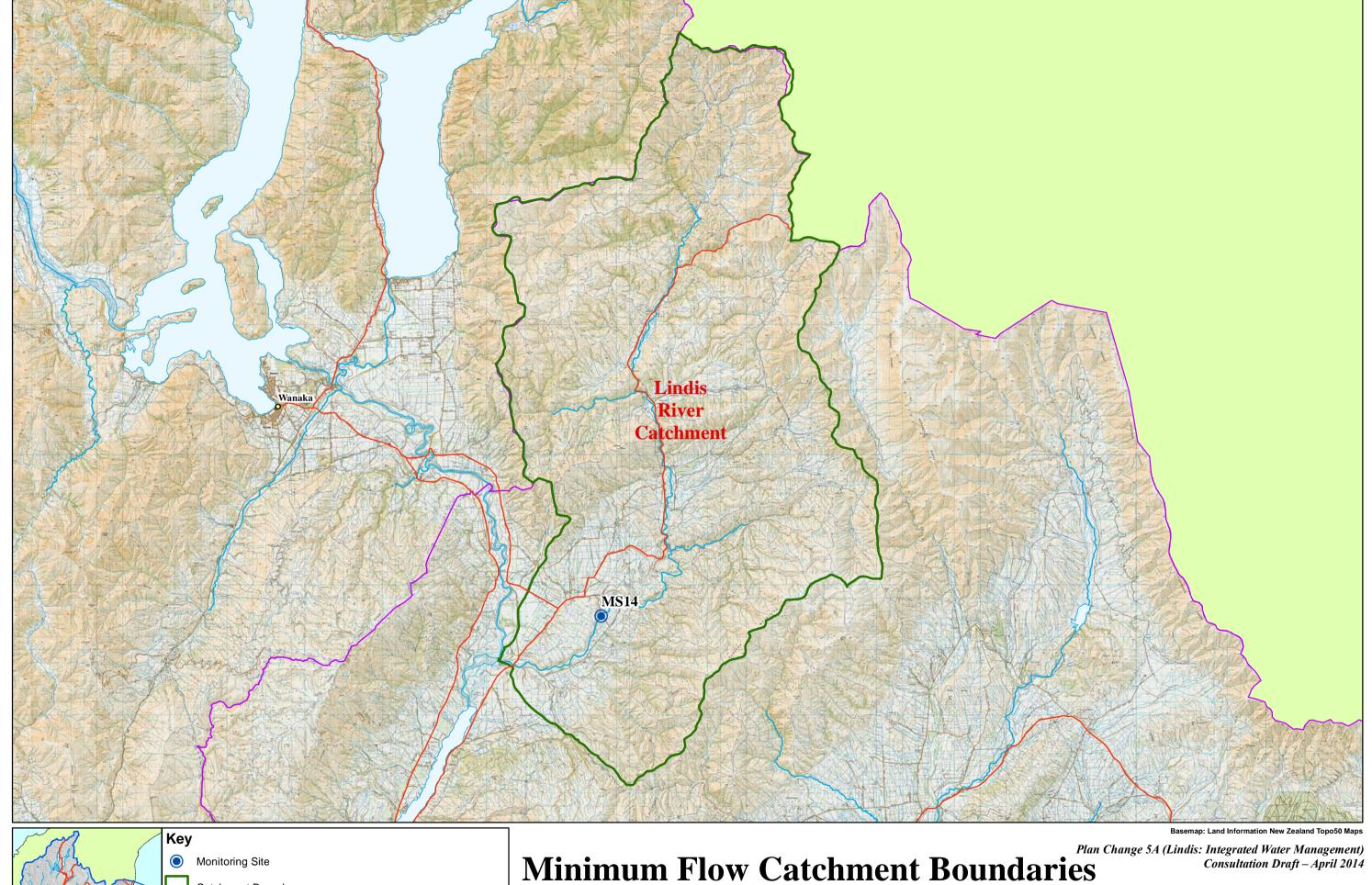
Aquifer Name	Map Reference	Maximum Allocation Volume (million cubic metres per year)
Ardgour Valley Aquifer	<u>C1b</u>	<u>0.1896</u>
Lower Tarras Aquifer	<u>C1b</u>	<u>29</u>
Bendigo Aquifer	<u>C1c</u>	<u>18.8</u>
North Otago Volcanic Aquifer	C10	7

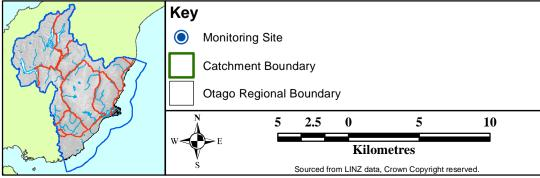
4B [Unchanged]

Table of minor and consequential changes

Plan Provision	Detail of proposed change			
Page numbers	Update page numbers.			
Footers	Change footer to read "Reg Reg date to be inserted>)".	ional Plan: Wa	ter for Otago (Updated to
Title page	Change the date to read "U	pdated to < dat	e to be insertea	<u>l></u> ".
ISBN number	Obtain new ISBN numbers	for Regional F	lan: Water for	Otago.
Chronicle of key events	Add the following to the en	d of table:		
	Key event Date notified Date decisions released Date			
	Plan Change 5A (Lindis: Integrated Water Management) to the Regional Plan: Water		<date be="" inserted="" to=""></date>	<date be="" inserted="" to=""></date>
section 1.4	Proposed Plan Change 5A (Lindis: Integrated Water Management) sets a minimum flows and allocation limits for the Lindis River and sets maximum allocation volumes for the Ardgour Valley, Lower Tarras and Bendigo Aquifers. It was notified on, and a total of submissions and further submissions were received. Following the hearing, decisions on submissions received were released on Plan Change 5A was made operative on			
Plan Maps:	Amend "Map B Index – Minimum Flow Catchment Boundaries and Monitoring Sites" to include the new Map B6.			
	Amend "Map C Index – Aquifers, Groundwater Protection Zones and Seawater Intrusion Risk Zones" to include new Map C1c			

Regional Plan: Water for Otago Maps

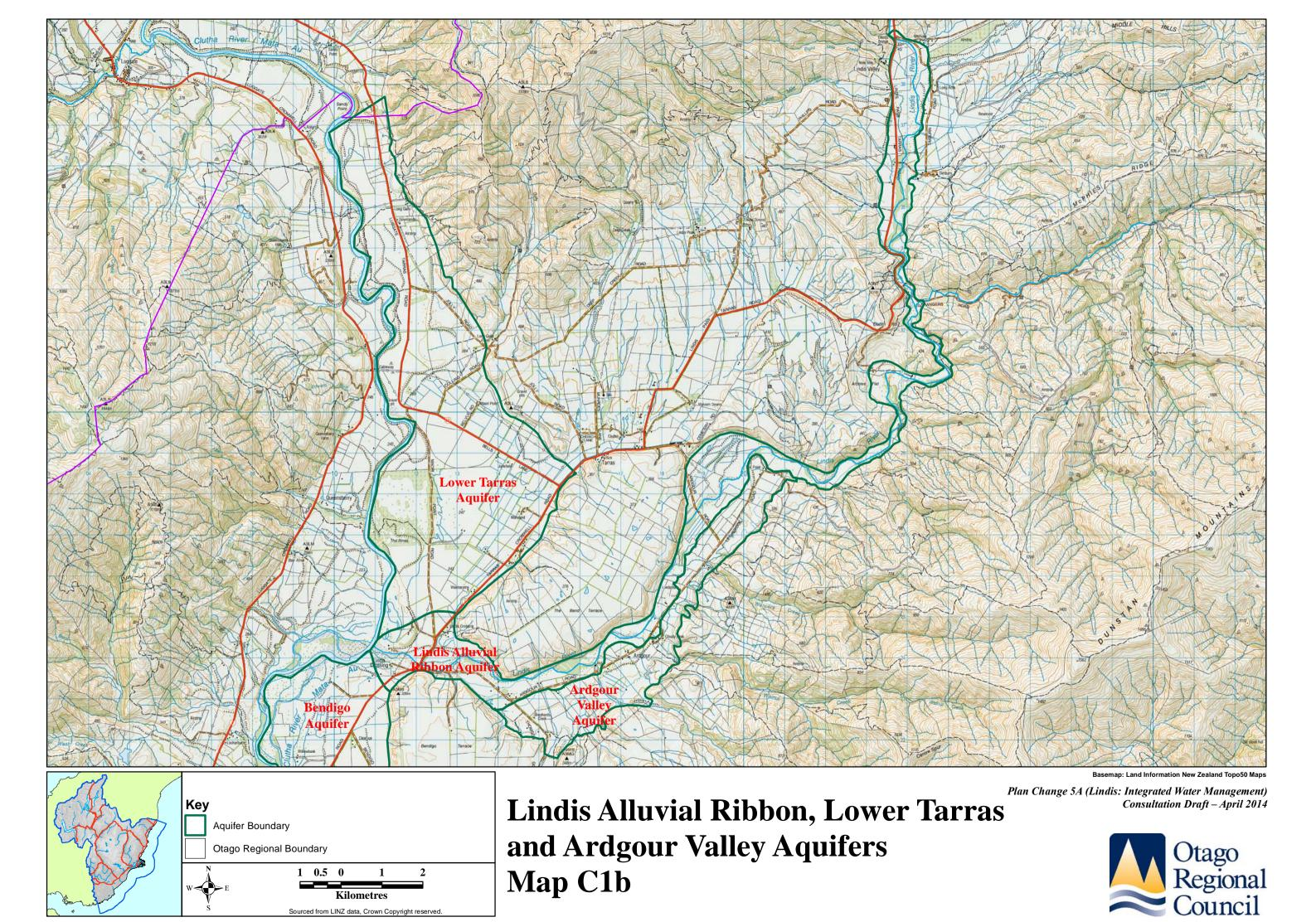




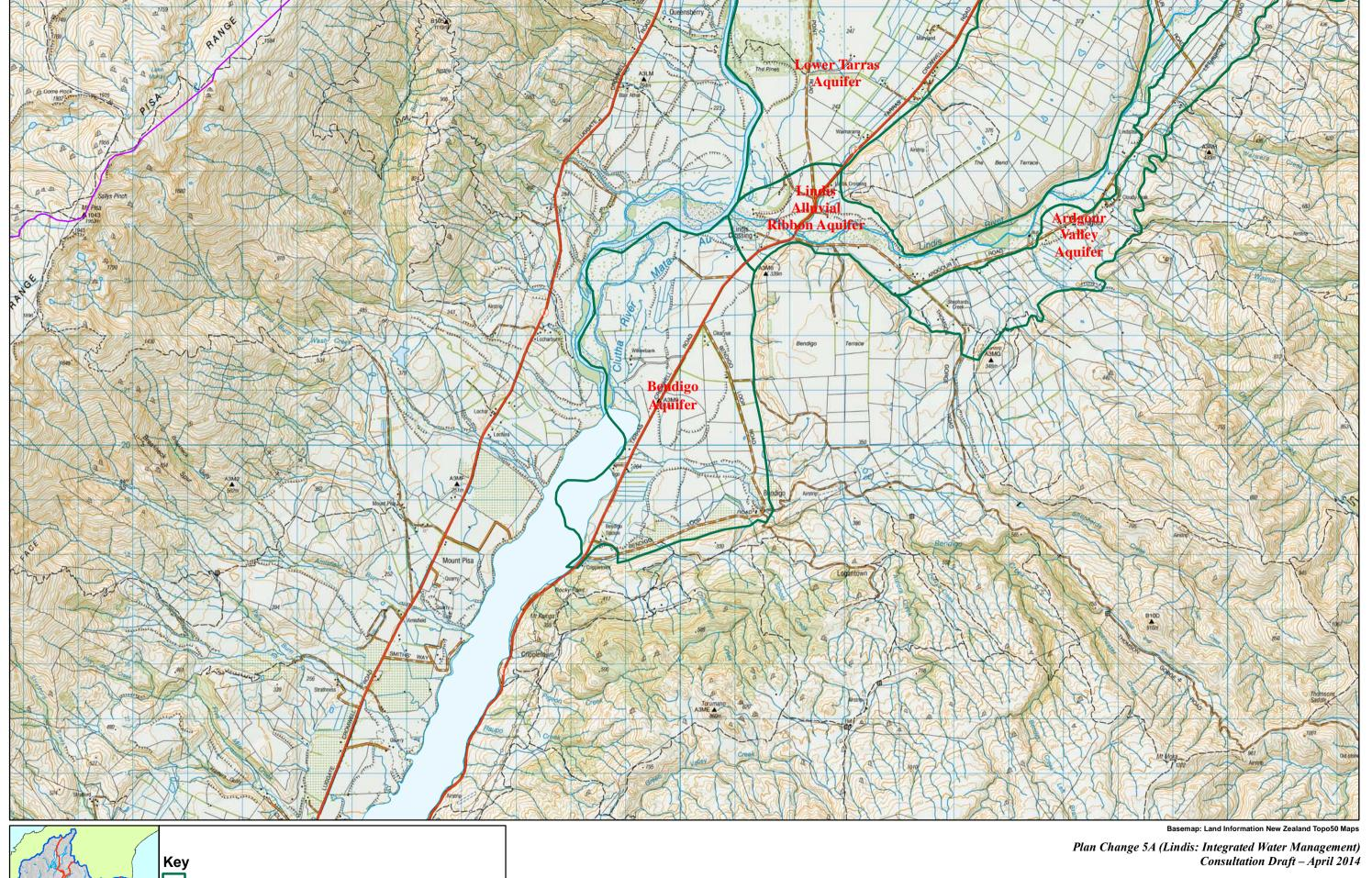
Minimum Flow Catchment Boundaries and Monitoring Sites

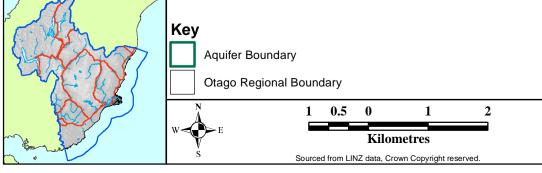
B6





Sourced from LINZ data, Crown Copyright reserved.





Bendigo Aquifer Map C1c



APPENDIX 2

Proposed Plan Change 5A

(Lindis: Integrated Water Management)

CONSULTATION DRAFT Section 32 Evaluation Report

Regional Plan: Water for Otago

This Section 32 Report should be read in conjunction with the Consultation Draft of Proposed Plan Change 5A (Lindis: Integrated Water Management) to the Regional Plan: Water for Otago.



Table of Contents

1.	Int	roduction	1			
2.	Bac	ckground	1			
2	.1.	The NPS Freshwater Management 2011	1			
2	.2.	Water management and allocation under the Water Plan	1			
2	.3.	Current management regime for the water resources in the Lindis	2			
3.	Des	scription of the Lindis catchment	3			
3	.1.	Geography and hydrology	3			
3	.2.	Overview of values and uses	3			
4.	Sec	ction 32 evaluation	4			
4	.1.	Overview of options	4			
4	2.2.	Analysis of options	6			
		4.2.1 Assessment of management options against identified values	6			
		4.2.2 Giving effect to the NPSFM and Water Plan objectives	8			
		4.2.3 Clarity and certainty for Plan users	8			
4	.3.	Preferred Option	9			
5.	Det	tailed analysis of the recommended option	9			
6.	Tra	ansition times and implementation of the Lindis minimum flow	11			
7.	Co	nsultation (to be updated after the consultation period)	12			
8.	Co	nclusion	12			
9.	Ref	eference material13				

Abbreviations

Clutha River/Mata-Au

Council Otago Regional Council

1/s Litres per second

MAR Mean annual recharge

MALF Mean annual low flow

Mm³/yr Million cubic metres per year

NPSFM National Policy Statement Freshwater

Management 2011

RMA Resource Management Act 1991

Proposed plan change / plan

change

Proposed Plan Change 5A (Lindis: Integrated

water management)

Water Plan Regional Plan: Water for Otago

Note: use of section/Section:

section A reference to another section in this report.

A reference to a section of the Water Plan.

Section A Section of the RMA.

1. Introduction

Proposed Plan Change 5A (Lindis: Integrated Water Management) builds on existing provisions of the operative Regional Plan: Water for Otago (Water Plan) for managing surface water and groundwater by:

- Setting a management regime (allocation limits and minimum flow) for surface water and connected groundwater in the Lindis catchment;
- Setting maximum allocation volumes for specified aquifers within the Bendigo-Tarras Basin (Ardour Valley, Bendigo, Lindis Alluvial Ribbon and Lower Tarras Aquifers);
- Mapping the minimum flow catchment boundaries and monitoring site associated with the Lindis River in the B-series of the Water Plan Maps; and
- Mapping the boundaries of the Lower Tarras, Bendigo and Ardgour Valley Aquifers
 Zones and amending the boundaries of the Lindis Alluvial Ribbon Aquifer in the Cseries of the Water Plan Maps.

This report assesses the appropriateness of Proposed Plan Change 5A, as required by Section 32 of the RMA, and should be read in conjunction with the proposed plan change.

2. Background

2.1. The NPS Freshwater Management 2011

The National Policy Statement on Freshwater Management 2011 (NPSFM) requires Council to reduce and prevent further over-allocation and safeguard the life-supporting capacity of fresh water bodies, by establishing environmental flows and/or levels for all water bodies in the region and making sure the freshwater objectives within the Water Plan give effect to the NPSFM objectives. The NPSFM also calls for Council to provide plan provisions that maximise the efficient allocation and efficient use of water.

The Water Plan Objectives give effect to the NPSFM by recognising the need to protect the natural and human use values, which include cultural values, amenity and natural character of rivers, while enabling the sustainable and efficient use of this resource to the benefit of Otago's industries and communities. The Water Plan achieves this by:

- setting minimum flows and allocation limits for surface water bodies;
- establishing maximum allocation volumes and aquifer restriction levels for groundwater resources; and
- promoting the efficient use and sharing of the water resource.

2.2. Water management and allocation under the Water Plan

Surface water

Schedule 2A of the Water Plan identifies minimum flows and primary allocation limits for specified catchments in Otago.

The primary allocation limit is the amount of water that can be taken from a catchment under primary allocation consents. The primary allocation limit is set to enable socio-economic and cultural wellbeing, while ensuring reliable access to the resource.

Minimum flows protect the aquatic ecosystems and natural character of surface water bodies at times when there is insufficient water to support both in-stream values and out-of-stream uses. When the surface flow drops below the minimum flow, water takes under primary allocation consents have to cease.

The minimum flows and primary allocation limits for catchments listed in Schedule 2A are determined through a community consultation process. Catchments that are not listed in Schedule 2A have no minimum flow. However, the taking of surface water in these catchments is limited through a "default" primary allocation limit, which is either 50% of the mean annual low flow (MALF) or the sum of consented maximum instantaneous takes within primary allocation (whichever is the greatest). Residual flows are applied to protect aquatic ecosystems and natural character values in smaller tributaries.

In catchments where the sum of consented maximum instantaneous takes exceeds 50% of MALF or the primary allocation limit included in Schedule 2A, no more water can be allocated as primary allocation. A "sinking lid"also applies to these catchments, whereby the primary allocation is reduced to match the Schedule 2A limit or 50% of MALF, by avoiding the reallocation of inefficiently used primary allocation or allocation from expired, lapsed or surrendered consents.

When there is no more primary allocation available further water can be taken as supplementary allocation. Supplementary allocation is typically taken in winter and spring when river flows are much higher. Supplementary allocation takes are subject to a higher minimum flow and therefore cease much sooner and more often than primary allocation takes.

Groundwater

The maximum allocation volume for specified aquifers is set in Schedule 4A of the Water Plan. The maximum allocation volume limits the volume of water that can be taken annually from an aquifer by consents. The maximum allocation volume is set to maintain long term groundwater levels and avoid aquifer compaction. When no volume is set in Schedule 4A, the maximum allocation volume is determined as 50% of the mean annual recharge (MAR) of the aquifer.

In addition, for some aquifers, restriction levels have been set in Schedule 4B of the Water Plan. These control the taking of groundwater during extended periods of low recharge.

2.3. Current management regime for the water resources in the Lindis

Currently, Schedule 2A does not include a primary allocation limit or minimum flow for the Lindis River. However, the catchment is considered over allocated as the sum of consented maximum instantaneous takes is estimated to be 4,141 l/s, which exceeds 50% of MALF (800 l/s).

Groundwater takes from the Lindis Alluvial Ribbon Aquifer, which is listed in Schedule 2C of the RPW, are to be considered as primary allocation from the Lindis River.

No maximum allocation volumes in Schedule 4A have been set for the Lower Tarras, Bendigo or Ardour Valley Aquifers. Therefore, the maximum allocation volume for each of these aquifers is currently determined as 50% of MAR. The current allocation from the Lower Tarras, Bendigo and Ardour Valley Aquifers is less than 50% of their MAR values.

3. Description of the Lindis catchment

3.1. Geography and hydrology

The Lindis catchment's main water body, the Lindis River, is a tributary of the Clutha River/Mata-Au (Clutha). Flows in the Lindis River are generally high during spring due to rainfall and snow-melt in the upper catchment, but are greatly reduced during summer.

The Lindis and Clutha rivers are interconnected with the groundwater resources in the Bendigo-Tarras Basin. The Clutha is the dominant recharge source in the Lower Tarras and Bendigo Aquifers. However, much of the water in the Lindis Alluvial Ribbon Aquifer is sourced from the Lindis River and groundwater takes from this aquifer and the Ardgour Valley Aquifer affect flows in this river. As the groundwater levels in the Lindis area decline over the irrigation season, the river between Ardgour Road and the Clutha confluence becomes disconnected from the underlying aquifer causing the river to lose water to the aquifer at a constant rate of 440 l/s.

The combination of low natural flows and high water take levels affects river flows in the lower catchment and causes stretches of the Lindis River to dry up during summer. Groundwater takes from the Lindis Alluvial Ribbon and Ardour Valley Aquifers can also cause stream depletion in the Lindis River downstream from the State Highway 8 (SH8) Bridge. In dry seasons the river can be dry for more than 10 km upstream from the Clutha River confluence.

Research suggests that without water taking the river would typically flow the entire way to the Clutha River.

3.2. Overview of values and uses

In the period 2009-2011, the ORC ran a series of community workshops during which the following values and uses were identified as being important to the local and wider community:

• availability of water for taking

Water takes from the Lindis River and the Bendigo-Tarras Basin serve a variety of uses, including irrigation, domestic and stock water supply, and frost fighting.

The area of land that is being irrigated with water sourced from the Lindis was estimated to be around 2,000 ha in 2011. While flood and border dyke irrigation are still widespread, many irrigators are converting to more efficient spray irrigation.

The total volume of primary allocation from the Lindis River is estimated to be 4,141 l/s. However, anecdotic evidence and telemetric data suggests that only 2,300 l/s is actually being taken. This amount is further reduced during dry seasons, when water demand exceeds supply. As a result, water availability is often reduced to 70 to 75%, or even less when water is taken under a deemed permit with low priority.

The total volume of groundwater allocated from the Bendigo-Tarras Basin is currently estimated to be 13.9 Mm³/yr.

• trout spawning, juvenile trout rearing and retention, habitat for native fish

Schedule 1A of the Water Plan lists the Lindis as a significant river for trout spawning and juvenile habitat. The middle and upper sections of the river support a small adult

brown trout fishery, despite flow levels naturally falling below those required for optimum adult trout habitat.

Schedule 1A identifies the Lindis as a river that supports a significant eel population. Isolated populations of Clutha flathead galaxiid can be found in the tributaries. These populations will not be affected by a minimum flow on the main stem of the river. Other native fish species found in the Lindis are common bully and upland bully.

• water-based recreation, including fishing and swimming

The area provides a wide variety of recreational opportunities, such as angling, eeling and swimming. The Lindis Pass is also a popular tourist route.

• cultural values, aesthetics, natural character and amenity

Many historic mining sites and heritage buildings can be found in the Lindis Valley. The valley was also part of a major inland route for Maori. Schedule 1D of the Water Plan recognises the relationship Kai Tahu have with the river, its waahi toaka values, healing and health giving powers and its role in providing cultural materials.

4. Section 32 evaluation

Section 32 of the RMA requires the consideration of alternatives and an assessment of the benefits and costs of adopting any objective, policy, rule, or method in the Water Plan. The following sections discuss the costs and benefits of the options considered and provide a detailed analysis of the preferred option.

4.1. Overview of options

The following options were considered in developing the proposed plan change:

- Option 1: Status Quo
- Option 2: Flows past SH8 bridge
- Option 3: Flow continuity to Clutha confluence

OPTION 1: STATUS QUO

Option 1 describes the current situation. It does not provide for a minimum flow and manages the surface water and groundwater resources of the Lindis catchment and Bendigo-Tarras Basin by relying on the "default" allocation limits and "default" maximum allocation volumes provided for by the Water Plan. Allocation from the Lindis River will be reduced over time as consents are renewed.

Lindis catchment		
Primary allocation		
Minimum flow at Ardgour Rd monitoring site	Primary allocation limit (Default)	
No minimum flow	50% MALF (800 l/s) or the sum of consented maximum instantaneous takes, where it is greater	

Supplementary allocation			
Minimum flow at Ardgour Rd monitoring site	Size supplementary allocation blocks		
2,800 l/s - Determined by Policy 6.4.9 (the sum of the assessed actual take + supplementary allocation)	500 l/s - Determined by Method 15.8.1A.1		

Aquifers in the Bendigo-Tarras Basin	Max. Allocation Volume
Ardgour Valley	0.1896 Mm ³ /yr - Determined by Policy 6.4.10A (50% MAR)
Bendigo	29 Mm ³ /yr - Determined by Policy 6.4.10A (50% MAR)
Lower Tarras	18.8 Mm ³ /yr - Determined by Policy 6.4.10A (50% MAR)

OPTION 2: FLOWS PAST STATE HIGHWAY 8 BRIDGE

Option 2 protects aquatic ecosystems, natural character, cultural and recreational values at and upstream from the SH8 Bridge, and allows for fish passage over the summer months. This option allows the local community to provide for their social and economic wellbeing, but requires investment in efficient irrigation methods and water storage. Access to water for storage is enabled at moderate flows. Scope exists for economic growth in the lower Lindis and on the Clutha River terraces.

Lindis catchment		
Primary allocation (Schedule 2A)		
Minimum flow at Ardgour Rd monitoring site	Primary allocation limit	
750 l/s (October to November)	1,000 l/s	
450 l/s (December to April)		
750 l/s (May)		
1,600 l/s (June to September)		
Supplementary allocation (Schedule 2B)		
Minimum flow at Ardgour Rd monitoring site	Size supplementary allocation blocks	
2,200 l/s (May to November)	500 l/s (1 st supplementary allocation block)	
1,600 l/s (December to April)		
2,700 l/s (May to November)	500 l/s (2nd supplementary allocation block)	
2,200 l/s (December to April)		

Aquifers in the Bendigo-Tarras Basin	Max. Allocation Volume (Schedule 4A)
Ardgour Valley	0.1896 Mm ³ /yr (identical to Option 1)
Bendigo	29 Mm ³ /yr (identical to Option 1)
Lower Tarras	18.8 Mm ³ /yr (identical to Option 1)

OPTION 3: FLOW CONTINUITY TO THE CLUTHA CONLUENCE

Option 3 protects aquatic ecosystems, natural character values, cultural and recreational values over the entire river length. This option allows the local community to provide for their long term wellbeing provided significant investments are made in the use of efficient irrigation methods and water storage. In addition to this, supply of irrigation water from alternative sources (Clutha River, Bendigo-Tarras Basin) is needed to mitigate the impacts of a reduction in water availability. Access to water for storage is enabled at moderate flows. Scope exists for economic growth in the lower Lindis and on the Clutha River terraces.

Lindis catchment		
Primary allocation (Schedule 2A)		
Minimum flow at Ardgour Rd monitoring site	Primary allocation limit	
750 l/s (October to May) 1,600 l/s (June to September)	800 1/s	
Supplementary allocation (Schedule 2B)		
Minimum flow at Ardgour Rd monitoring site	Size supplementary allocation blocks	
2,200 l/s (May to November) 1,600 l/s (December to April)	500 l/s (1 st supplementary allocation block)	
2,700 l/s (May to November) 2,200 l/s (December to April)	500 l/s (2nd supplementary allocation block)	

Aquifers in the Bendigo-Tarras Basin	Max. Allocation Volume (Schedule 4A)
Ardgour Valley	0.1896 Mm ³ /yr (identical to Options 1 & 2)
Bendigo	29 Mm ³ /yr (identical to Options 1 & 2)
Lower Tarras	18.8 Mm ³ /yr (identical to Options 1 & 2)

4.2. Analysis of options

4.2.1 Assessment of management options against identified values

The dewatering of the lower Lindis River through a combination of low flows and surface and groundwater taking has an adverse impact on instream values, natural character/amenity values, recreational values and cultural values. Table 1 summarises the regime outcomes of the three options described above against these values.

Table 1: Assessment of considered management options against identified values

VALUE	Option 1 Status Quo	Option 2 Flows past SH8 Bridge	Option 3 Flow continuity to Clutha confluence
Natural character Amenity	• Dry river bed can total up to 14 km	Flows under SH8 Bridge at all timesFlows at Clutha confluence	• Flows at Clutha confluence at all times

VALUE	Option 1 Status Quo	Option 2 Flows past SH8 Bridge	Option 3 Flow continuity to Clutha confluence
		may cease	
Aquatic ecosystems	 Reduced habitat for aquatic species Dry river bed prevents fish passage Fish often stranded and die (unable to move upstream or retreat to the Clutha) 	 Recruitment to upper Clutha fishery improved Fish can retreat when the lower river dries Fish habitat between SH8 Bridge and Ardgour Rd Bridge improved No suitable trout habitat below SH8 Bridge 	 Recruitment to upper Clutha fishery improved Fish habitat over the entire river improved Fish passage at all times over the entire river length
Recreation	• Loss of recreational values in Lower Lindis	• Improved recreational opportunities around and upstream of SH8 Bridge	Improved recreational opportunities along the entire river length
Cultural	• Cultural values threatened in the Lower Lindis River	• Improvement to the cultural health of the river between the SH8 Bridge and Ardgour Rd Bridge	• River supports cultural values / practices and thriving populations of native fish
Economic	 Allows for current levels of water abstraction from the Lindis River and use of inefficient irrigation practices to continue More groundwater allocation available from the Ardgour Valley, Lower Tarras and Bendigo Aquifers 	 Initial drop in water availability requires capital investment to offset the adverse impacts of a minimum flow regime Availability of alternative water sources allows for productivity gains More groundwater allocation available from the Ardgour Valley, Lower Tarras and Bendigo Aquifers 	 Irrigators experience significant reduction in water availability Investment in efficient irrigation systems AND in the supply of water from alternative sources required to maintain current production levels More groundwater allocation available from the Ardgour Valley, Lower Tarras and Bendigo Aquifers

Option 1 allows for current water abstraction and irrigation practices to continue, but has a damaging effect on the lower Lindis River's health and natural character and the diverse cultural, ecological, and recreational values that were traditionally supported by this resource.

Option 2 results in substantial improvements to the natural character, ecosystem, recreational and cultural values associated with the Lindis River at and upstream from the SH8 Bridge, while allowing water users to remain economically viable if they would choose to pursue more efficient irrigation practices.

Option 3 provides for significant improvements to the natural character, ecosystem, recreational and cultural values over the entire river length. However, in order for productive land uses to remain economically viable under Option 3 significant investments in the use of efficient irrigation systems and alternative water sources are required. This option would be the preferred option with a water supply scheme in the lower catchment, substituting water currently sourced from the Lindis with water from an alternative source.

4.2.2 Giving effect to the NPSFM and Water Plan objectives

The Objectives of the Water Plan and NPSFM underpin the need to sustainably manage the water resources in the Lindis area and promote efficient use of the area's water resources. Table 2 shows the extent to which each of the three options considered give effect to the objectives of the NPSFM and the Water Plan.

Table 2: Assessment of considered management options against NPSFM and Water Plan objectives

NPSFM and Water Plan Objectives	Option 1 Status Quo	Option 2 Flows past SH8 Bridge	Option 3 Flow continuity to Clutha confluence
Safeguarding life-supporting capacity, ecosystem processes and indigenous species (NPSFM B1, Water Plan 5.3.1 and 6.3.1)	-	+	++
Avoid / phase out over-allocation (NPSFM B2, Water Plan 5.3.1, 6.3.2A, 6.3.3)	-	+	+
Improve / maximise efficient use of water (NPSFM B3, Water Plan 6.3.2)	-	+	+
- Does not give effect to + Gives full effect to		•	

All options effectively reduce over allocation by avoiding the reallocation of inefficiently used primary allocation or allocation from expired, lapsed or surrendered consents.

Option 1 fails to adequately protect the river's instream values, as it does not provide for a minimum flow.

Options 2 and 3 have regard to local environmental conditions, incentivise efficient resource use and are more likely to result in better long term outcomes for the diverse ecological, cultural, and recreational values associated with interconnected water resources.

4.2.3 Clarity and certainty for Plan users

Currently, the Water Plan does not explicitly state the relevant allocation limits for the Lindis River or the relevant maximum allocation volumes for the aguifers in the Bendigo-Tarras Basin. The boundaries of the Lindis Alluvial Ribbon Aquifer in the operative Water Plan Maps do not include the Lower Lindis Fan Zone, nor do the Water Plan maps show the boundaries of the Lindis catchment and the Lower Tarras, Bendigo and Ardgour Valley Aquifers.

Furthermore, using the default primary allocation limit and maximum allocation volume may fail to provide long-term certainty, because the methods for calculating MALF or MAR may be challenged or different data sets could be applied.

Options 2 and 3 provide the most clarity and certainty for plan users by stating the allocation limits and minimum flows for the Lindis River and the maximum allocation volumes for the relevant aquifers in the Bendigo-Tarras Basin and by mapping the boundaries of the various groundwater and surface water bodies in the Water Plan Maps.

4.3. Preferred Option

Option 2: Flows past State Highway 8 Bridge is recommended for the following reasons:

- Option 2 is an appropriate and effective way of better achieving the objectives of the Water Plan and those outlined in the NPSFM.
- The aim of the regime proposed under Option 2 is to protect aquatic ecosystems in the Lindis River, maintain the river's natural character at prominent and accessible viewpoints, and ensure tangible improvements to the river's cultural and recreational values, while ensuring ongoing community prosperity.
- The implementation of the proposed regime will mean that in the initial stages the local farming community will experience short term negative impacts, creating a need to change practices, infrastructure or water source.
- Improved efficiency of resource use and substitution of irrigation water traditionally supplied from the Lindis River with irrigation water from alternative sources will gradually improve supply, growth in production and subsequent increase in returns. This creates scope for positive spin-off effects for the wider regional economy.

5. Detailed analysis of the recommended option

Table 3 outlines in greater detail the expected regime outcomes of *Option 2: Flow Continuity below State Highway 8 Bridge* in light of the values and uses that were identified as being important to the local and wider community.

Table 3: Detailed assessment of expected regime outcomes for option 2

VALUE	OPTION 2: FLOW PAST SH8 BRIDGE
NATURAL CHARACTER	 BENEFITS/OPPORTUNITES Guaranteed flows in the river of approximately 200 l/s under SH8 Bridge. Reduction in the length of the dry river bed from up to 14 km to less than 500 m immediately upstream from the Clutha confluence. The combination of a Schedule 2A primary allocation limit and the sinking lid (see section 2.2 of this report) results in greater flow variability and reduces the incidence and duration of low flows. COSTS/RISKS Flow continuity up to the Clutha confluence not guaranteed.

VALUE	OPTION 2: FLOW PAST SH8 BRIDGE
AQUATIC ECOSYSTEMS/ INSTREAM VALUES	 ▶ The river's role in recruitment to the Upper Clutha fishery is looked after by protecting brown/ rainbow trout spawning and juvenile rearing habitat; ▶ Habitat for native and exotic fish and other aquatic ecosystems between the SH8 Bridge and Ardgour Rd Bridge improved. ▶ Provides for trout passage in the lower Lindis River. ▶ Reduces the risk of fish strandings in the lower Lindis River. Fish can retreat when the flows in the lower river reaches start to drop and the river bed starts drying. ▶ Maintains water levels in the "refuge pools" in the lower 500 m above Clutha confluence and maintains flow connection between these pools. ▶ Allows for groundwater inflows in the "refuge pools". This will assist with maintaining water levels and lowering the temperature in these pools. COSTS/RISKS ▶ Delays of trout returning to the Clutha can occur. ▶ May not provide for suitable conditions for trout below the SH8 Bridge (water temperature is likely to be too high for fish to survive
WATER QUALITY	during summer). BENEFITS/OPPORTUNITES Encourages the use of more efficient irrigation methods, which are less likely to result in irrigation run-off. Increased flow levels in the river and restored connectivity between various stretches of river are likely to have a positive impact on water quality.
RECREATION & TOURISM	BENEFITS/OPPORTUNITES Creates better opportunities for water-based recreational activities (e.g. fishing, paddling or swimming) and the further development of the Lindis as a tourist destination or stop-off point for tourists.
ECONOMIC	 The proposed primary allocation limit does not impact on existing consent holders. The Water Plan policies allow for consideration of historic water use and/or the extent of the area that has been irrigated under the existing consent during consent renewal processes. The proposed primary allocation limit is considered sufficient to irrigate the area that is currently being irrigated with water from the Lindis River (2,000 ha) at nearly 100% surety of supply during an "average year", provided all irrigation water is applied at an efficient rate (0.5 l/s/ha). The sinking lid policy results in a gradual increase in the level of surety of supply for existing primary allocation consent holders. Access to water for storage enabled at moderate flows. Provides for further water to be allocated from alternative sources

VALUE	OPTION 2: FLOW PAST SH8 BRIDGE	
	including the Bendigo Aquifer (1,280 l/s - allowing for the irrigation of a further 2,500 ha), the Clutha River, the Lower Tarras Aquifer and Ardgour Valley Aquifer Increased reliability of supply through the use of alternative sources and water storage provides scope for productivity gains and increased farm output Off- and on-farm capital investments in water storage/supply infrastructure increase capital value of the land Availability of water from the Clutha and Bendigo-Tarras Basin allows for expansion of irrigated land, contributing to growth of the regional GDP Likely spin-off effects include job creation in primary sector and investment in ancillary industries. COSTS/RISKS No scope for the granting of new resource consents for primary allocation from the Lindis River and the Lindis Alluvial Ribbon	
	 Aquifer. Initial drop of approximately 20% in the reliability of supply of runof the river water. Capital investment costs to offset the risks or impacts of a minimum flow regime (e.g. provision of water storage, infrastructure to supply water from alternative sources, shift to more efficient irrigation practices). 	
CULTURAL	BENEFITS/OPPORTUNITES	
	Likely improvement to the cultural health, Mauri (life force) and Mahika Kai values (e.g. eel/tuna) associated with the Lindis River, particularly in the stretch of river situated between the SH8 Bridge and Ardgour Road Bridge.	
	COSTS/RISKS	
	Inability to guarantee flow continuity up to the Clutha confluence at all times may fail to provide for specific cultural values (e.g. fish movement, re-establishment and abundance of Mahika Kai species throughout the entire catchment, linkage between upper Lindis and the Clutha).	

6. Transition times and implementation of the Lindis minimum flow

Following the formal plan change processes, when Proposed Plan Change 5A becomes operative, the maximum allocation volumes and allocation limits determined through this plan change will come into effect. However, under Policy 6.4.5 of the Water Plan, the minimum flow will not apply until after a collective review of consents in the Lindis catchment is undertaken. This will occur before 2021 if there is agreement by the holders of deemed permits to adhere to minimum flows, or on the expiry of the deemed permits on 2 October 2021.

Policy 6.4.5 effectively allows for a transition period, enabling local consent holders and other stakeholders to investigate the feasibility of measures that mitigate the effect of a minimum flow on water availability or could result in even greater benefits for the ecosystem, recreational or cultural values supported by the Lindis River. These may include:

- The formation of a catchment-wide water management group
- The use of more efficient irrigation practices
- The supply of irrigation water from alternative sources, either through privately owned or community based irrigation schemes

7. **Consultation** (to be updated after the consultation period)

A water management regime that is developed in consultation with the local community is more likely to be accepted by water users. Consequently, in developing Proposed Plan Change 5A, ORC has undertaken rigorous consultation with affected consent holders and landowners, statutory bodies and agencies and the wider community.

Between February 2009 and March 2011 ORC hosted three community workshops to discuss the policy framework for managing surface water and groundwater in Otago, shared scientific information about the Lindis River and the aquifers in the Bendigo-Tarras Basin and listened to people's views on what they consider to be important values and uses supported by the area's water resources. A fourth public workshop was held in November 2011 to discuss possible regime options for the integrated management of the connected surface and groundwater resources in the Lindis.

Following this fourth workshop, the consultation process was put on hold pending the decision around the construction of the Tarras water supply scheme that would supply water for irrigation sourced from the Clutha to an area that was traditionally irrigated with water from the Lindis River.

As the Tarras water supply proposal has not proceeded ORC organised a fifth community workshop in April 2014. During this fifth workshop, attended by about 50 people, ORC staff presented a recommended option for managing the Lindis River and the aquifers in the Bendigo-Tarras Basin.

ORC has also undertaken a consultation process with tangata whenua around the management of these water resources. As part of this process, ORC staff and Iwi representatives undertook a joint site visit to the Lindis in December 2013 to further their understanding about the management issues surrounding the Lindis River and identify the cultural values associated with this resource.

8. Conclusion

The purpose of the RMA is to promote the sustainable management of natural and physical resources. It is considered that Proposed Plan Change 5A (Lindis: Ingrated Water Management) enables the ORC to better manage the water resources of the Lindis catchment and the Bendigo-Tarras Basin, now and for the future.

This report identifies that the preferred option is to undertake *Option 2: Flow Continuity Below State Highway 8 Bridge*. Overall, the community as a whole should be able to, given time, transition successfully into this new regime while maintaining their wellbeing, and protecting the values that are important to them.

This option meets the requirements of Section 32 of the Resource Management Act 1991, being an efficient means to achieve the improved, more focused management of takes in this particular catchment area with the greatest benefit and least cost, and insignificant risk.

9. Reference material

ORC Reports to committee or Council:

2005/455 – Managing Minimum Flows.

2010/1776 – Bendigo-Tarras Allocation Study

2014/764 - Consultation Draft Proposed Plan Change 5A (Lindis: Integrated

Water Management)

2002/577 – Priority Rivers for Minimum Flow Investigations.

ORC Technical Report:

"Management Flow for Aquatic Ecosystems in the Lindis River" ORC, July 2008

Other Material:

"Regional Plan Water for Otago" ORC, 2004

"Lindis Catchment and Bendigo Tarras Basin Information Sheet" ORC, April 2012

"Lindis Minimum Flow Workshop #4 Presentation" ORC, 2011 (Available online www.orc.govt.nz)

"Lindis Minimum Flow Workshop #5 Presentation" ORC, 2011 (Available online www.orc.govt.nz)

"National Policy Statement on Freshwater Management" Ministry for the Environment, 2011

"Resource Management Act" Ministry for the Environment, 1991

[&]quot;Bendigo and Tarras Allocation Study" ORC, December 2010